

REPORT

2022 Comprehensive Road Needs Study


Submitted to:

The Corporation of The Township of South Frontenac

4432 George Street Sydenham, Ontario K0H 2T0

Submitted by:

Golder Associates Ltd.



Distribution List

E-Copy - The Corporation of The Township of South Frontenac

E-Copy - Golder Associates Ltd.

WSD GOLDER

EXECUTIVE SUMMARY

This report presents the results of a Comprehensive Road Needs Study (Study) carried out for The Corporation of The Township of South Frontenac (Township), Ontario, in April 2022. The purpose of the Study is to provide the Township with the timing and estimates for major and minor rehabilitation strategies for immediate needs, 1 to 5 year and 6 to 10 year horizons. Visual pavement condition surveys were carried out on all the Township's roadways in accordance with current Ministry of Transportation Ontario (MTO) practices. Pavement Condition Indices (PCIs) were assigned to each roadway evaluated, and two10-year capital plans were developed (based on annual budget scenarios provided by the Township) using the DOT™ (Decision Optimization Technology) software. The resulting capital plans include forecasted timelines for preventative maintenance and rehabilitation treatments and provide the recommended preventative maintenance and rehabilitation strategies for each paved road section.

A total of 802 km of the Township roads were assessed. The 2022 average Pavement Condition Index (PCI) of the Hot-Mix Asphalt road network and Surface Treated road network are estimated at 75 and 71 out of a possible 100, indicating a rating described as "Good", while the PCI of the Gravel road network is estimated at 57 out of a possible 100, indicating a rating describes as "Fair". The breakdown of road surface types with 2022 Pavement Condition Rating is provided in Table 1.

Table 1: Summary of Road Network Condition by Surface Type

Surface Type	Length (km)	Percentage	2022 PCI	PCI Description	
Hot Mix Asphalt	162.4	20	75	Good	
Surface Treated	444.0	56	71	Good	
Gravel	195.4	24	57	Fair	

The two capital plan scenarios have different outcomes for the overall paved road network condition over the analysis period. The first scenario with current Long Term Financial Plan, resulting in a significant improvement to the overall paved road network condition (PCI of 85) over the analysis period. The second 10-year plan scenario results in maintaining the current condition (PCI of 72) with a lower budget than the first scenario 1 over the analysis period.

A gravel roads classification matrix has also been developed for the Township to assist with the prioritization of gravel roads. The matrix is based around 6 main factors, 3 quantitative (AADT, Class/Maintenance Cost, and Current Condition (PCI)) and 3 qualitative (Road Safety/Alignment, Commercial/Heavy Traffic, and Criticality). Each of these factors is weighted based on severity and may be customized further by the Township to suit local conditions as appropriate.

WSD GOLDER

ii

Table of Contents

1.0	INTR	ODUCTION	1
	1.1	Background Review	1
2.0	PAVE	MENT CONDITION ASSESSMENT	1
	2.1	Condition Assessment Methodology	2
	2.2	Visual Road Condition Assessment	2
	2.3	Riding Condition Rating (RCR)	3
	2.4	Pavement Condition Index (PCI)	4
3.0	DATA	A ANALYSIS AND CAPITAL PLAN	6
	3.1	Asphalt and Surface Treated Roads	7
	3.1.1	Scenario 1 (Paved Roads) – Long Term Financial Plan	7
	3.1.2	Scenario 2 (Paved Roads) – Maintain Current Condition (PCI of 72)	8
	3.2	Gravel Roads	9
	3.3	DOT Roads Software	10
4.0	GRA	/EL ROAD CLASSIFICATION	10
	4.1	Gravel Roads Classification Matrix	10
	4.1.1	Example of Another Municipality Practice on Gravel Roads	15
	4.2	Building a Proper Cross Section	16
	4.3	Materials for Use	17
	4.4	Proper Grading Operation	17
	4.5	Dust Control	18
	4.6	Gravel Road Treatments	18
5.0	PRO	IECT LEVEL INVESTIGATION	19
6 0		RING	10

TABLES

Table 1: Summary of Road Network Condition by Surface Type	ii
Table 2: PCI Descriptions for Paved Roads	3
Table 3: PCI Description for Gravel Roads	3
Table 4: Riding Condition Rating Scale	3
Table 5: Summary of Pavement Condition Based on Road Network Length	4
Table 6: Average PCI by Surface Type	4
Table 7: Proposed Treatment Options with Unit Costs	6
Table 8: Network Performance (PCI) – Scenario 1 (Paved Roads)	8
Table 9: Network Performance (PCI) – Scenario 2 (Paved Roads)	9
Table 10: Network and Condition Data by Maintenance Class	10
Table 11: Network and Condition Data by AADT	10
Table 12: Factor Definitions for Gravel Roads Classification Matrix	12
Table 13: Rating Factors for Gravel Roads Classification Matrix	13
Table 14: Gravel Roads Distress Manifestation (MTO 1989)	18
Table 15: Example of Using PCI data to determine proper maintenance treatment actions	19
FIGURES	
Figure 1: Breakdown of Roadway Surface Types	2
Figure 2: Surface Type Condition Status	5
Figure 3: Functional Class Condition Status	5
Figure 4: Scenario 1 (Paved Roads) - Network Performance (PCI) Over 10-Year Analysis Period	8
Figure 5: Scenario 2 (Paved Roads) - Network Performance (PCI) Over 10-Year Analysis Period	9
Figure 6: Maintenance Class / Standard vs AADT	11
Figure 7: Gravel Roads Classification Matrix	14
Figure 8: Maintenance Costs/Mile by traffic volume (Mn/DOT)	15
Figure 9: A typical gravel road cross section	16



APPENDICES

APPENDIX A

Important Information and Limitations of This Report

APPENDIX B

Road Network Maps with 2022 Condition Rating

APPENDIX C

2022 South Frontenac Road Inventory

APPENDIX D

Pavement Condition Evaluation Forms

APPENDIX E

Road Network Overview

APPENDIX F

Proposed Treatment Options and Description

APPENDIX G

Scenario 1 (Paved Roads) - Long Term Financial Plan

APPENDIX H

Scenario 2 (Paved Roads) - Maintain Current Condition

APPENDIX I

Gravel Roads Policy

1.0 INTRODUCTION

The Corporation of the Township of South Frontenac (Township) retained Golder Associates Ltd., a member of WSP, (Golder) to carry out a Comprehensive Roads Needs Study (Study). The purpose of this Study report is to update condition of the Township's roads asset and to provide the Township with the timing and estimates for major and minor rehabilitation strategies for immediate needs, 1 to 5 year and 6 to 10 year horizons. Visual pavement condition surveys were carried out on all the Township's roadways in accordance with current Ministry of Transportation Ontario (MTO) practices listed in Section 2.1.

A Pavement Condition Index (PCI) was assigned to each roadway segment based on a riding condition rating (RCR) and type, severity and extent of distresses referred as Distress Manifestation Index (DMI). The PCI's along with other road network information such as road type (i.e., asphalt, surface treated, gravel, etc.), road lengths and widths, annual average daily traffic (AADT), road environment classifications (i.e., urban, rural, semi-urban), MMS Class, user defined criticalities, etc. are entered into the Decision Optimization Technology (DOT) Roads software to develop optimized rehabilitation treatments. Two optimization scenarios with resulting short term (1-5 year) and long term (6-10 year) capital plans were developed to include forecasted timelines for appropriate preventative maintenance and rehabilitation treatments for paved road network.

This report should be read in conjunction with "Important Information and Limitations of This Report" included in **Appendix A**. The reader's attention is specifically drawn to this information, as it is essential for the proper use and interpretation of this report.

1.1 Background Review

The Township provided Golder with the following roads database to support the completion of the 2022 Study:

- 2022 Road Inventory in shapefile (SF_RoadSurface_03242022);
- 2021 Long Range Financial Plan Summary; and
- 2022 Paved Roads Rehabilitation Projects.

Golder communicated with the Township project manager upon reviewing the database to revise the attributes, including new road segments, widths, shared roads, road class, and AADT (where applicable).

2.0 PAVEMENT CONDITION ASSESSMENT

Pavement condition data was collected in April 2022 by Golder's staff. A total of 802 km (centreline) of roads were assessed. A summary of the surface types is provided in Figure 1.

(IS) GOLDER

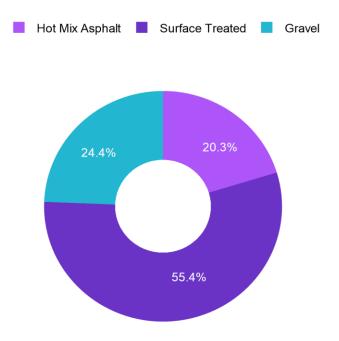


Figure 1: Breakdown of Roadway Surface Types

2.1 Condition Assessment Methodology

The pavement condition assessment, which identified the extent and severity of each specific distress type, was carried out based on MTO methods for the appropriate surface type, as listed in the following references:

- Inventory Manual for Municipal Transportation Networks (Inventory Manual for Municipal Roads, 1991);
- For surface-treated pavements Chong, G.J., Phang, W.A., and Wrong, G.A. 1989. Manual for Condition Rating of Surface-Treated Pavements, Distress Manifestations, SP-021, Downsview, Ontario: Research and Development Branch, Ministry of Transportation of Ontario; and
- For municipal asphalt pavements Chong, G.J., Phang, W.A., and Wrong, G.A. 1989. Flexible Pavement Condition Rating, Guidelines for Municipalities, SP-022, Downsview, Ontario: Research and Development Branch, Ministry of Transportation of Ontario;
- For gravel surface roads Chong, G.J., Phang, W.A., and Wrong, G.A., 1989. Manual for Condition Rating of Gravel Surface Roads, SP-025, Downsview, Ontario: Research and Development Branch, Ministry of Transportation of Ontario.

2.2 Visual Road Condition Assessment

The density and severity of the distresses were identified and recorded for each roadway segment. The types of typical surface distresses on asphalt/surface treated, and gravel roadways are recorded as Distress Manifestation Index (DMI) according to the MTO manuals listed in Section 2.1. DMI values for all road segments assessed in this Study are illustrated in **Appendix C – 2022 South Frontenac Road Inventory**.

A Pavement Condition Index (PCI) was assigned to each roadway segment, based on Riding Condition Rating (RCR) and the Distress Manifestation Index (DMI) which is based on the types, severities and densities of the

(IS) GOLDER

distresses observed. The PCI is rated on a scale from 0 to 100, 0 being very poor and 100 being very good. Table 2 and 3 shows a breakdown of PCI values and associated typical pavement descriptions for different pavement surfaces.

Table 2: PCI Descriptions for Paved Roads

PCI*	Description of Condition Rating				
85 to 100	Very Good				
70 to <85	Good				
55 to <70	Fair				
40 to <55	Poor				
0 to <40	Very Poor				

^{*} Golder adapted PCI rating system provided by the Township of South Frontenac.

Table 3: PCI Description for Gravel Roads

PCI*	Description of Condition Rating				
80 to 100	Excellent				
60 to <80	Good				
40 to <60	Fair				
20 to <40	Poor				
0 to <20	Very Poor				

^{*} PCI rating system for Gravel roads is established by Golder engineers based on MTO guidelines and current field practises.

2.3 Riding Condition Rating (RCR)

The RCR is assigned based on the perceived comfort and safety of the ride, while driving at the posted speed. RCR is rated on a scale from 1 to 10, 1 being very poor and 10 being excellent; a breakdown is shown in Table 4, in accordance with MTO manuals listed in Section 2.1. RCR values for all road segments assessed in this Study are illustrated in **Appendix C**.

Table 4: Riding Condition Rating Scale

RCR	Description of Pavement Section
0-2	Very Poor – Uncomfortable ride with constant bumps and depressions. Cannot maintain posted speed and must steer clear constantly to avoid bumps and depressions
2-5	Poor – Uncomfortable ride with frequent bumps and depressions
5-7	Fair – Still comfortable ride with intermittent bumps and depressions
7-9	Good – Smooth ride with just a few bumps and depressions
9-10	Excellent – Very smooth ride

2.4 Pavement Condition Index (PCI)

The overall average condition of the Hot Mix Asphalt roads and Surface Treated were estimated at PCI of 75 and 71 described as "Good", while gravel roads was estimated at PCI of 57 described as "Fair". The average PCI's are weighted on linear kilometer of road network. Road network maps showing the 2022 condition ratings of all road segments assessed in this Study is included in **Appendix B.** The Township Road sections with 2022 condition ratings is provided in **Appendix C** and is presented in three lists categorized by surface type and arranged from higher to lower PCI. Sample copies of condition evaluation forms of Asphalt, Surface Treated and Gravel surfaces are attached in the **Appendix D**.

A breakdown of the conditions and corresponding lengths are presented in Tables 5. The overall average condition rating based on surface type and functional class is presented in Table 6 and on Figures 2 and 3.

Table 5: Summary of Pavement Condition Based on Road Network Length

Condition	Length (km)	Percentage
Poor	103.2	13
Fair	208.5	26
Good	252.3	31
Very Good	237.8	30
Total	801.8	100

Table 6: Average PCI by Surface Type

Surface Type	Average PCI	PCI Description
Hot Mix Asphalt	75	Good
Surface Treated	71	Good
Gravel	57	Fair

WSD GOLDER

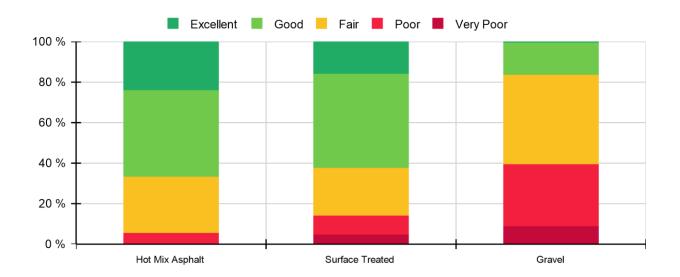


Figure 2: Surface Type Condition Status

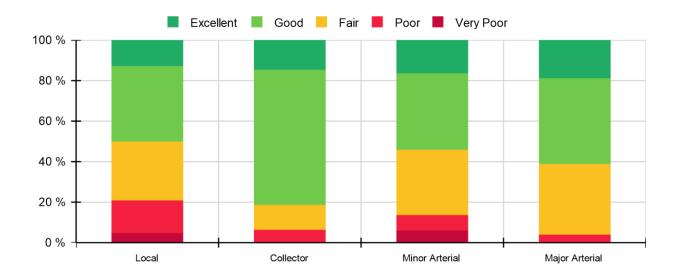


Figure 3: Functional Class Condition Status

Additional details on network overview are provided in Appendix E.

3.0 DATA ANALYSIS AND CAPITAL PLAN

The Decision Optimization Technology (DOT) Roads software was used to facilitate preventative maintenance and rehabilitation budgeting by predicting the deterioration of pavement segments based on a wide range of pavement deterioration curves. Additionally, extensive decision trees, performance models, cost models, life cycle gain and condition improvement matrices covering a wide spectrum of road classifications were used. The modeling capability of the DOT Roads program is based on traffic, surface type, environment class, functional class, and maintenance history.

Utilizing a capital planning tool such as DOT Roads with optimization capability can maximize the overall performance of a network in terms of physical condition (or any other criteria) over a multi-year analysis horizon. It can provide the Township with the best possible course of action in terms of timing and selection of different maintenance, rehabilitation, or reconstruction treatments considering all municipal goals and constraints. It also maximizes the value achieved for the money invested.

It should be noted that the DOT software operates at the *network* level, rather than the *project* level. As such, the lists of projects programmed for each year in the capital plans are intended for budgeting purposes only and do not eliminate the need for further detailed project-level investigations and subsequent closer budgeting of the projects at the detailed design stage.

Two optimization scenarios were analysed based on project annual budgets specified by the Township, as follows:

- 1. Paved Roads Long Term Financial Plan.
- 2. Paved Roads Maintain Current Condition at PCI of 72.

Unit costs for preventative maintenance and rehabilitation treatments were proposed by Golder and revised by the Township in 2022 (listed in Table 7) which were used in the DOT Roads software for the optimization analysis. This typical unit cost includes labour, material and equipment for each treatment specified below. A list of treatment options accompanying more detailed description is included in **Appendix F**.

Table 7: Proposed Treatment Options with Unit Costs

Treatment Code	Treatment Code Description					
	Hot Mix Asphalt Roads	Cost/m ² (\$)				
HMA-Crack Seal	Crack Sealing	0.25				
HMA-Slurry	Slurry Seal	3.50				
HMA-EnhSurf	Enhanced Thin Surfacings (Microsurfacing, Thin HMA Overlay)	4.50				
HMA-Enh2Surf	Enhanced Double Thin Surfacings (Cape Seal, Double Microsurfacing)	7.25				
HMA-Ovly	One Lift Overlay / Mill and One Lift Overlay	42.58				
HMA-2Ovly	Two Lift Overlay / Mill and Two Lift Overlay	85.17				
HMA-FDR & 20vly	Full Depth Reclamation (FDR) + Two Lift Overlay	89.31				
HMA-FDR & EAS & DST	FDR with Emulsion/Expanded Asphalt Stabilization + Double Surface Treatment	26.50				
HMA-FDR & EAS & Ovly	FDR with Emulsion/Expanded Asphalt Stabilization + One Lift Overlay	66.24				

7

Treatment Code	Description	
HMA-FDR & EAS & 20vly	FDR with Emulsion/Expanded Asphalt Stabilization + Two Lift Overlay	108.83
HMA-FDARR & 20vly	Full depth asphalt removal and replacement (Two Lifts HMA)	91.08
HMA-FDARR & 30vly	Full depth asphalt removal and replacement (Three Lifts HMA)	133.67
	Surface Treated Roads	Cost/m ² (\$)
ST-Slurry	Slurry Seal	3.50
ST-SST	Single Surface Treatment (Chip Seal)	4.00
ST-Ovly	One Lift Overlay / Mill & One Lift Overlay	42.58
ST-FDR & DST	Full Depth Reclamation (FDR) + Double Surface Treatment	14.00
ST-FDR & Ovly	Full Depth Reclamation (FDR) + One lift Overlay	46.72
ST-FDR & 20vly	Full Depth Reclamation (FDR) + Two Lift Overlay	89.31
ST-FDR & EAS & ST	FDR with Emulsion/Expanded Asphalt Stabilization + Single Surface Treatment	26.50

3.1 Asphalt and Surface Treated Roads

The recommended treatment options to be carried out over the analysis period consist primarily of full depth reconstruction and routine maintenance.

The following sections present the predicted performance of the Township's paved road network in terms of PCI, over the analysis period of 10 years. The first scenario with the Township Long Term Financial Plan shows an improvement in performance (PCI 85) at year 10 of the analysis, while the second scenario results in maintaining current condition (PCI of 72) with a lower budget to complete recommended treatments.

The Township's 2022 completed projects for rehabilitations were incorporated in the 10-year capital plans for this Study.

3.1.1 Scenario 1 (Paved Roads) – Long Term Financial Plan

The yearly predicted performance results for Township's Long-Term Plan with annual budget ranges from \$6.6 Million to \$8.8 Million are shown in Figure 4 and Table 8. A significant increase in network performance resulted from this scenario delivering a PCI of 85 after 10 years. Additional details regarding Scenario 1, as well as the associated capital plans are provided in **Appendix G.**

(IS) GOLDER

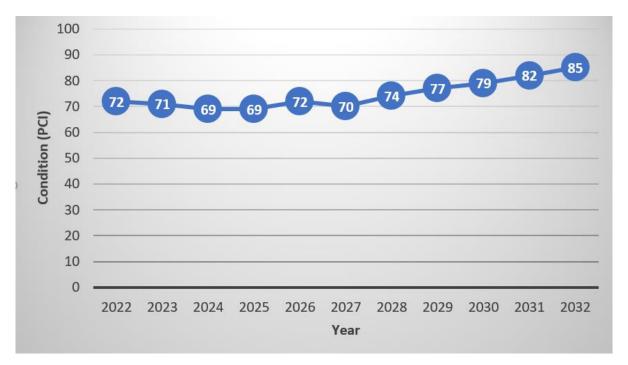


Figure 4: Scenario 1 (Paved Roads) - Network Performance (PCI) Over 10-Year Analysis Period

Year	2022	2023	2024	2025	2026	2027	2028	2029	2030	2031	2032
Performance (PCI)	72	71	69	69	72	70	74	77	79	82	85
Capital Budget (\$M)	-	6.679	7.370	6.953	7.304	7.671	8.054	8.457	8.880	8.880	8.880

Further to the Scenario 1 results, achieving a PCI of 85 if realized is in the 'very good' range of the ratings scale. This is an extremely high level of service for paved roads, likely much higher than neighbouring Counties and may prove difficult to sustain. It is recommended to review paved roads levels of service, including intervention timings (when a road is considered to have failed and requires renewal) to assess and define the acceptable lifecycle. Desired levels of service can then be incorporated into future models to determine a sustainable PCI and corresponding funding levels (and how to optimize O&M as well). The result of overachieving on paved roads levels of service (which appears to be the case for Scenario 1) is marginal returns for the Township which may have a greater overall impact if allocated towards other assets or services.

3.1.2 Scenario 2 (Paved Roads) – Maintain Current Condition (PCI of 72)

To maintain an overall condition (PCI of 72) of paved road network over a 10-year period, a variable annual expenditure ranging from \$3.7 Million to \$5.8 Million is required. The results of the lower budget scenario are shown in Figure 5 and Table 9. Additional details regarding Scenario 2, as well as the associated capital plans, are given in **Appendix H.**

WSD GOLDER

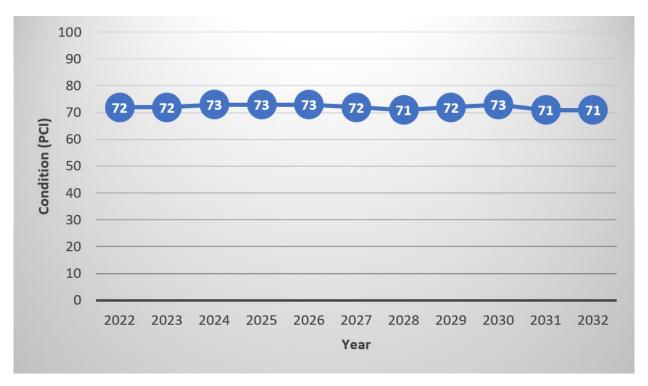


Figure 5: Scenario 2 (Paved Roads) - Network Performance (PCI) Over 10-Year Analysis Period

Table 9: Network Performance (PCI) - Scenario 2 (Paved Roads)

Year	2022	2023	2024	2025	2026	2027	2028	2029	2030	2031	2032
Performance (PCI)	72	72	73	73	73	72	71	72	73	71	71
Capital Budget (\$M)	-	3.750	3.937	4.134	4.341	4.558	4.786	5.025	5.276	5.540	5.817

3.2 Gravel Roads

Routine operational maintenance, comprising regrading re-grading and dust treatment are the primary interventions to maintain gravel roads. However, full-depth rehabilitation and re-graveling with 100 mm of gravel will be required at intervals to maintain ride quality. Ditch clean-outs and repair of localized wash-outs will also be required periodically.

Golder and ISI attempted to model 10-year capital plan for gravel roads network, however, a need for further road key elements that derives the rehabilitation and maintenance decisions is required to better forecast a condition improvement over the horizon. Section 4 and 5 provide the basis for gravel road maintenance and rehabilitation strategies and decisions through a decision matrix and sufficient capital funding level.

NSD GOLDER

3.3 DOT Roads Software

The optimization analysis utilizing the DOT Roads software was provided as part of this Road Needs Study. Ongoing use of the DOT software is available to the Township at additional cost and can be facilitated through Infrastructure Solutions Inc. (ISI) directly. It is recommended that the pavement condition surveys be updated every three years.

4.0 GRAVEL ROAD CLASSIFICATION

This section discusses some general guidelines and recommendations on utilizing best maintenance practices and management concepts for gravel roads. A gravel road classification matrix has also been proposed to help prioritize targeted maintenance and potential upgrade from gravel to surface treated roadways.

4.1 Gravel Roads Classification Matrix

South Frontenac has requested a new gravel roads classification matrix, which will include both physical and operations characteristics to enhance the traditional approach which is heavily weighted towards traffic volume (AADT). The RFP objective for the gravel road classification matrix is shown below.

 Develop a new gravel road classification matrix that includes new and expanded physical and operational characteristics and assigns a weighted formula for consideration by Council (ie. maintenance demand, roadside environment, alignment, number of full time/seasonal residences, recreational/commercial uses and emergency access);

As we considered the factors which influence gravel roads selection, we initially assessed the available road data which has analysed by both Maintenance Class / Standard and AADT in Tables 10 and 11 below.

Table 10: Network and Condition Data by Maintenance Class

Maintenance Class / Standard	# Sections	Total Length (km)	Weighted Avg. Width	Weighted Avg. PCI
4	42	94.4	4.5	61
5	5	3.2	4.9	56
6	76	97.5	4.4	53
Totals	123	195.1	4.4	57

Table 11: Network and Condition Data by AADT

AADT Ranges	# Sections	Total Length (km)	Weighted Avg. Width	Weighted Avg. PCI
0-99	89	108.3	4.0	56
100-199	28	70.5	4.4	60
200-299	5	14.5	4.6	48
300-399	0	0.0	-	-
400+	1	1.8	6.0	69
Total	123	195.1	4.4	57

NSD GOLDER

Results show a linear correlation between Maintenance Class / Standard and PCI, along with varying relationships for AADT and Average Width. Further, AADT has been plotted by section against the Maintenance Class / Standard to understand this relationship in Figure 7.



Figure 6: Maintenance Class / Standard vs AADT

Results are wide ranging, whereby some very low volume roads are maintained (or reported to be maintained) at the highest gravel road standard (Class 4), and inversely high volume gravel roads are maintained at the lowest standard (Class 6). Understanding the reasons for the current classifications will be captured within the gravel roads classification matrix, to ensure the highest priority roads are correctly identified. A review and update of the classifications may also be warranted in the future.

In developing a proposed classification framework, we have considered both quantitative and qualitative factors in a concise way to allow for a practical implementation. As such we have three (3) quantitative measures (based on available data) and three (3) qualitative measures. Each of these factors are weighted using defined high / medium / low criteria to be applied against each of the road sections. The factors and their criteria are shown in Table 12.

Table 12: Factor Definitions for Gravel Roads Classification Matrix

Factors	High (H)	Medium (M)	Low (L)	N/A		
Quantitative						
Traffic Volume (AADT)	>250, high volumes	100-250, moderate volumes	0-99, relatively low volumes.	-		
Class / Maintenance Cost	Class 4	Class 5	Class 6	-		
Current Condition (PCI)	<40	40-55	55-70	>70		
		Qualitative				
Road Safety / Alignment	Very poor geometrics, significant grade changes (>5%), poor sightlines, significant road safety issues, etc.	Poor geometrics, some grade changes, moderate road safety issues, poor sightlines, etc.	Some geometric issues, average sightlines, minor road safety issues, etc.	Good roadway alignment, good sightlines, no known safety issues.		
# Commercial / Heavy (qualitative as actual count data not available)	Significant commercial / heavy traffic (>25 per day).	Some commercial / heavy traffic (10-25 per day).	Minimal commercial / heavy traffic (0-10 per day).	No significant commercial traffic.		
Criticality	Criticality impact rating should factor the following aspects: 1) Network resilience (if the road fails, are there detours available). 2) Does this road provide access to critical infrastructure/services (hospitals, schools, industry, etc.). 3) Is there a significant population (homes/residences) which may be impacted by the road's service level.			No known factors impacting criticality.		

Quantitative measures can be derived from the available dataset, while qualitative measures are to be provided by Township's staff with appropriate local knowledge of the roads. High ratings represents the highest impact to the overall weighting and prioritization while N/A represents no impact (where not applicable), with the impact of medium and low ratings in between. It is worth noting that current condition (PCI) has an inverse relationship, whereby a high rating applies to the poorest road condition rating.

Proposed factors and weighting are preliminary and should be validated by the Township's engineering and operations staff. Proposed weighting is provided in Table 13 below.

WSD GOLDER

Table 13: Rating Factors for Gravel Roads Classification Matrix

Factors	Weighting (out of 100)	Rating Factors			
Rating Factors		High (H)	Medium (M)	Low (L)	NA
		Quantitativ	e		
Traffic Volume (AADT)	15	1.0	0.66	0.33	0
Class / Maintenance Cost	15	1.0	0.66	0.33	0
Current Condition (PCI)	10	1.0	0.66	0.33	0
Qualitative					
Road Safety / Alignment	20	1.0	0.66	0.33	0
# Commercial / Heavy	15	1.0	0.66	0.33	0
Criticality	25	1.0	0.66	0.33	0

Vehicle Traffic

Both Traffic Volumes (AADT) and Commercial / Heavy volumes are weighted at 15% each for a total impact of 30%. Higher volumes, especially for heavier vehicles, can degrade the roadway condition significant quicker than low volume roads, which lead to increased maintenance requirements to maintain serviceability.

Class / Maintenance Costs

This correlates directly with vehicle traffic and has been weighted at 15%. Maintenance cost is a key factor in any decision to upgrade to surface treatment and is also the main input should a benefit / cost analysis be undertaken for road upgrade candidates.

Current Condition (PCI)

Gravel road condition ratings, while useful in understanding current condition, can be seasonally variable with gravel roads and therefore should be considered in that context. Our experience has shown that even routine maintenance treatments (such as re-grading) can significantly impact the ratings. Due to the variability, we have proposed a relatively low rating for Current Condition of 10%.

Road Safety / Alignment

Assessing the roadway geometry and safety factors, and associated impact on the road integrity is to be subjectively considered by the township's engineering staff. This is meant to capture roads with significant contours, grade changes, sightline impairments, and safety challenges among other related factors. Initial weighting is proposed at 20%.

Criticality

Criticality is a measure of the roadway's importance and functional requirements for the township and township residence. This is to be rated subjectively by township staff with local knowledge and include key factors such as those listed in Table 14 above. Criticality has been weighted at 25%.

The proposed gravel roads classification matrix is shown in Figure 8 and will be provided as an MS Excel spreadsheet. Quantitative factors have ratings automatically calculated, while qualitative factors will need to be manually inputted by local engineering / operations staff (default value is set to low).

December 8, 2022 21501017 (WSP PN. 221-12764-00)

South Frontenac Gravel Roads Classification Matrix

Ratings				
Н	High			
М	Medium			
L	Low			
N/A	Not Applicable			

	Inputs
	Automated ratings based on current inventory and condition data.
	Ratings to be determined by township staff. Refer to factor definitions sheet for details.

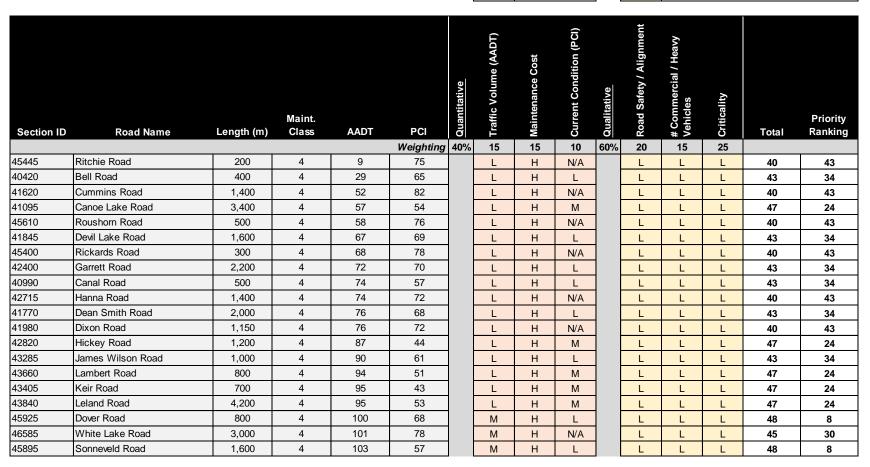


Figure 7: Gravel Roads Classification Matrix

It is recommended that the factor weightings and high / medium / low factors are reviewed and adjusted for local conditions by the township's engineering / operations staff. While this tool is meant to identify gravel road upgrade candidates, we recommend it also be shared with the township's maintenance staff to help inform maintenance decisions (such as rehabilitation planning and targeted maintenance interventions).

4.1.1 Example of Another Municipality Practice on Gravel Roads

The lifecycle of gravel roads with AADT > 250 decreases significantly by a rate of about 25 PCI points per year with no maintenance interventions. Case studies have shown that the maintenance costs for gravel roads increase considerably above AADT of about 200. The loss of serviceability also increases faster with increasing truck traffic. In such cases the rate of gravel loss from the surface increases, the surface drainage of the road decreases and more costly maintenance is needed. Figure 6 below shows the findings from a study in Minnesota (Ref: DOT Minnesota, "*To Pave or Not to Pave?*", Oct. 2006) where county road maintenance costs were monitored for different traffic volumes (ADT). The results showed that above an ADT of 200, the relative costs of gravel road maintenance increased significantly compared to paved road maintenance.

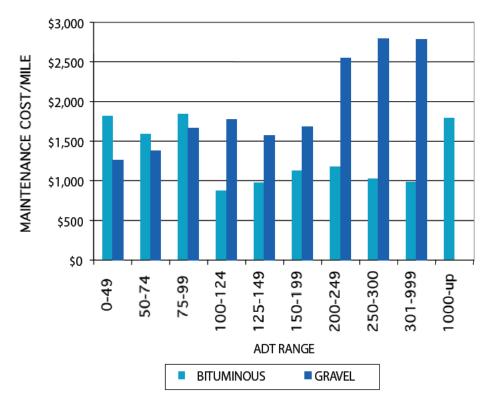


Figure 8: Maintenance Costs/Mile by traffic volume (Mn/DOT)

Other considerations for upgrading gravel to paved road:

- No of residences or businesses on the road section.
- Cleaner environment with less dust.
- Increased safety and skid resistance.

****|) GOLDER

Improved level of service.

A useful Gravel Road Upgrade Policy (Policy) dated April 1, 2019, developed by the Corporation of the Town of New Tecumseth may provide the basis for a gravel road upgrade prioritizations for Township of South Frontenac, elements of which have been considered for the new gravel road classification matrix. A copy of the Policy (available on the internet) is included in **Appendix I.**

4.2 Building a Proper Cross Section

Building a proper cross section is the primary objective of gravel road maintenance operations. A properly shaped cross section with adequate crown and shoulder cross slope (crossfalls) drain water away from the pavement structure and extends its service life. A typical crossfall for the traveled lanes is between 4 percent and 5 percent. The crossfall deteriorates over time and reaches a point at which it no longer sheds water and deteriorates more quickly. Without adequate crossfall, water accumulates on the road surface and softens the crust and penetrates into the subgrade. A typical gravel road cross fall is shown on Figure 9.

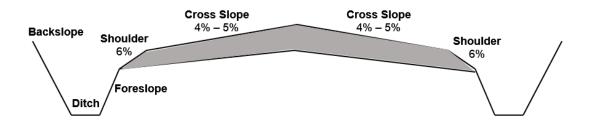


Figure 9: A typical gravel road cross section

Inadequate crowns can quickly result in surface distresses such as potholes, rutting, or deformation, especially under heavy traffic loading. Many studies show that poor performance of gravel roads can be attributed mostly to lack of crossfall and inadequate surface drainage, even in semi-arid regions. Excessive crowns (i.e., crossfalls more than 6%) are not recommended either due to safety issues. Excessive crowns can cause loss of control while driving and encourage road users to drive in the middle of the road regardless of the surface width.

A gravel road cross section should also be adjusted at curves to provide adequate superelevation. By raising the outer edge of a curve on a road above the inner edge, a superelevation reduces the effect of centrifugal force on vehicles and provides better control while turning. Lack of superelevation or improper transition from a crown to a superelevation can become a safety hazard and increases the risk of accident. During maintenance operations, the grader operator should build a gradual transition from a crowned surface to a straight superelevated surface.

Typical lane widths for a gravel road are 3.5 m but can vary from 3.0 m to 3.7 m. Shoulders are graded at around 6% to provide adequate drainage by directing water further from the road surface down the foreslope and into the ditch. Frequently, gravel roads might not have defined shoulders. Road shoulders should be kept at the same level as the edge of the road surface. Sudden drop-offs can lead to safety hazards while high shoulders prevent water from draining off the road surface into the ditch. High shoulders can result in a secondary ditch along the side of the road that erodes gravel material and subgrade soil resulting in various defects. High shoulders are usually the result of poor maintenance practices.

Ditches are also important to drain water away from the roadway subgrade. Ditches need to extend to below top of subgrade and require periodic cleaning to ensure debris, vegetation, or excess gravel material migrating from

NSD GOLDER

the road surface are removed. Similar to ditches, culverts should be maintained periodically to ensure there is no obstruction to prevent the natural flow of water under the road and to ensure that the culverts are not perforated, crushed or distorted. Care should be taken during maintenance and installation of culverts to ensure proper inlet/outlet elevations, and alignment with the flow line of the ditch is achieved to avoid any washout or erosion around the outlets.

4.3 Materials for Use

While many agencies use granular road base materials for surfacing on gravel roads, it is not necessarily the ideal material for use in terms of serviceability and maintenance. Road base granular materials are designed to have high structural capacity as well as good drainage characteristics. While structural capacity is also good for a gravel road, the free draining nature of the surfacing is not necessarily an advantage.

Construction granulars can be pit run, produced from a quarry source (in which case they will be 100 percent crushed) or a partially crushed pit source material (partly crushed). The crushed content of an aggregate improves its structural capacity since the rough crushed faces provide better granular interlock compared to rounded particles. Crushed products are preferred for gravel roads. Irrespective of the percent of crushed particles, the particles themselves must be hard and durable. A good test for this is the MicroDeval test. Road surfacing gravels should have maximum MicroDeval losses on the coarse fraction of less than 25 percent.

Most granular road base materials allow 15 to 20 percent of coarse material larger than 19 mm. In general, gravel road surfacing should be 100 percent finer than 19 mm since it provides a smoother ride quality and is less prone to segregation. It also needs an adequate percentage of sand sizes to fill the voids. Typical granular bases will have 45 to 70 percent passing the 4.75 mm sieve. For gravel road surfacing, the sand sizes should be at the higher end of this range.

There is a lot of practical experience that indicates that surfacing gravels with a higher percentage of fines (material finer than 0.075 mm) perform better. For road base granular materials, the fines are usually restricted to 8 to 10 percent maximum, so as to not impede drainage. However, many agencies prefer fines content up to 15 percent for surfacing gravels. They will also allow the materials to have Plasticity Indices of 4 to 12 percent, while for most road base granular materials the fines are required to be non-plastic. In a road surfacing application, the higher fines content bind the material and allow a crust to form on the surface which can reduce material loss.

Some agencies also allow the addition of Recycled Asphalt Product (RAP) in road surfacing granulars. With increasing use of cold milling for road maintenance, large volumes of RAP are readily available. In general, the addition of RAP should not be greater than 30 percent as above that, the material may no longer be "unbound" and so maintenance regrading activities become more problematic.

4.4 Proper Grading Operation

Several studies have been published on proper grading techniques. This section does not provide a detailed review of proper grading techniques; however, some of the main issues and considerations are discussed. Operating speed should be slow enough to avoid bouncing and creation of cut depressions on the road surface. A speed range of 5 to 10 km per hour is typically recommended; however, factors such as the quality of material, moisture, or subgrade strength can affect the proper operating speed. Operators should maintain a proper blade angle, typically between 35 to 45 degrees, during the grading maintenance to recover material and avoid spilling from the toes of the blade. To achieve proper mix and to avoid material loss, it is also important to use a proper

NSD GOLDER

blade pitch. Excessive backward pitch can result in poor mixing action and also high shoulders. Excessive forward pitch, on the other hand, may result in poor mix and lack of enough penetration to remove surface defects and may not create a smooth ride quality. A proper blade pitch and angle result in a good mixing action with enough penetration to fix surface defects with minimum material loss during the grading operation.

4.5 Dust Control

Gravel roads give off dust under traffic action. The amount of dust generation can be affected by factors such as gravel material properties, the percentage of fines, annual precipitation, and the level of daily traffic. Excessive dust from gravel roads can cause health issues, poor air quality to nearby residents, environmental damage, and also increase the risk of accidents. The most common dust suppressants are calcium chloride and magnesium chloride. These are typically applied in liquid form from a tanker with spray bar. Calcium chloride draws moisture from the air resulting in a damped road surface that reduces the amount of dust generation. Proper dust control can also reduce gravel loss and required grading maintenance cycles. For effective dust control operations, gravel roads should have optimum moisture to allow for complete absorption of the dust suppressant.

4.6 Gravel Road Treatments

A practical condition rating scheme for gravel roads was developed by MTO based on evaluating condition under a set of distress modes in conjunction with an evaluation of the ride quality. This produces an estimate of PCI. A distress manifestation index is calculated from the evaluation of the road condition under eight distress modes as listed in Table 14. A range of maintenance treatments can then be assigned based on the PCI and major distress types as shown in Table 15.

Such systematic approach for condition assessment of gravel roads provides consistent and representative condition ratings and identifies the predominant surface defects while performing a network-level analysis. It also allows the identification of any underlying conditions that decrease the effectiveness of routine maintenance.

Table 14: Gravel Roads Distress Manifestation (MTO 1989)

Distress Mode	Distress Type		
	Loose Gravel		
Surface Defects	Dust		
Surface Defects	Potholes		
	Break-up		
	Washboarding		
Surface Deformation	Rutting		
Surface Deformation	Flat / Reverse Crown		
	Distortion		

WSD GOLDER

Table 15: Example of Using PCI data to determine proper maintenance treatment actions

PCI Range	Treatment
80-100	Routine maintenance
60-79	Routine maintenance. Re-grading and dust control may be necessary for residential areas.
40-59	Increased routine maintenance necessary. Addition of gravel and dust control additives become necessary.
20-39	Maintenance with addition of gravel necessary. Dust control is a must for residential areas. Some portions may need rehabilitation.
0-19	Rehabilitation necessary.

5.0 PROJECT LEVEL INVESTIGATION

As discussed, in Section 3.0, this network level survey, is sufficient for capital planning purposes, but is not sufficient for detail design. Project level analysis to refine the rehabilitation recommendations produced herein will be required at the appropriate time. Upon approval of the 10-year capital plan, Golder is also available to provide project level support for annual rehabilitation and capital road works programs. Our experienced pavement and geotechnical engineers have provided rehabilitation recommendations to all tiers of government across Canada, with the intention of providing an improved level of service, while meeting the needs of the capital plan and annual budget. Further, at the detailed project level, new pavement materials and construction technologies or technologies not considered during the capital planning analysis can be considered to further optimize the rehabilitation strategies. This may include cross-asset optimizations to ensure efficient and timely work is undertaken within the Township.

6.0 CLOSING

We trust the information provided in this report satisfies your needs. We will be pleased to assist further with respect to developing specific annual maintenance plans based on the results of this study, if required. Please do not hesitate to contact the undersigned if you have further questions.

WSD GOLDER

Signature Page

Golder Associates Ltd.

Mohamed S. Maslati, B.Eng., EIT

Materials and Pavement Engineer-in-Training

Kevin Worley, B.A.Sc., P.Eng Senior OMR Consultant, Asset Management

MSM/KJW/msm/ljv

Golder and the G logo are trademarks of Golder Associates Corporation

 $https://golder associates. share point. com/sites/155288/project files/6\ deliverables/final/21501017\ rep\ rev2\ 2022'12'07\ south\ frontenac\ rns-final. docx$

APPENDIX A

Important Information and Limitations of This Report



IMPORTANT INFORMATION AND LIMITATIONS OF THIS REPORT

Standard of Care: Golder Associates Ltd. (Golder) has prepared this report in a manner consistent with that level of care and skill ordinarily exercised by members of the engineering and science professions currently practising under similar conditions in the jurisdiction in which the services are provided, subject to the time limits and physical constraints applicable to this report. No other warranty, expressed or implied is made.

Basis and Use of the Report: This report has been prepared for the specific site, design objective, development and purpose described to Golder by the Client. The factual data, interpretations and recommendations pertain to a specific project as described in this report and are not applicable to any other project or site location. Any change of site conditions, purpose, development plans or if the project is not initiated within eighteen months of the date of the report may alter the validity of the report. Golder cannot be responsible for use of this report, or portions thereof, unless Golder is requested to review and, if necessary, revise the report.

The information, recommendations and opinions expressed in this report are for the sole benefit of the Client. No other party may use or rely on this report or any portion thereof without Golder's express written consent. If the report was prepared to be included for a specific permit application process, then upon the reasonable request of the client, Golder may authorize in writing the use of this report by the regulatory agency as an Approved User for the specific and identified purpose of the applicable permit review process. Any other use of this report by others is prohibited and is without responsibility to Golder. The report, all plans, data, drawings and other documents as well as all electronic media prepared by Golder are considered its professional work product and shall remain the copyright property of Golder, who authorizes only the Client and Approved Users to make copies of the report, but only in such quantities as are reasonably necessary for the use of the report by those parties. The Client and Approved Users may not give, lend, sell, or otherwise make available the report or any portion thereof to any other party without the express written permission of Golder. The Client acknowledges that electronic media is susceptible to unauthorized modification, deterioration and incompatibility and therefore the Client can not rely upon the electronic media versions of Golder's report or other work products.

The report is of a summary nature and is not intended to stand alone without reference to the instructions given to Golder by the Client, communications between Golder and the Client, and to any other reports prepared by Golder for the Client relative to the specific site described in the report. In order to properly understand the suggestions, recommendations and opinions expressed in this report, reference must be made to the whole of the report. Golder can not be responsible for use of portions of the report without reference to the entire report.

Unless otherwise stated, the suggestions, recommendations and opinions given in this report are intended only for the guidance of the Client in the design of the specific project. The extent and detail of investigations, including the number of test holes, necessary to determine all of the relevant conditions which may affect construction costs would normally be greater than has been carried out for design purposes. Contractors bidding on, or undertaking the work, should rely on their own investigations, as well as their own interpretations of the factual data presented in the report, as to how subsurface conditions may affect their work, including but not limited to proposed construction techniques, schedule, safety and equipment capabilities.

Soil, Rock and Ground Water Conditions: Classification and identification of soils, rocks, and geologic units have been based on commonly accepted methods employed in the practice of geotechnical engineering and related disciplines. Classification and identification of the type and condition of these materials or units involves judgment, and boundaries between different soil, rock or geologic types or units may be transitional rather than abrupt. Accordingly, Golder does not warrant or guarantee the exactness of the descriptions.

Special risks occur whenever engineering or related disciplines are applied to identify subsurface conditions and even a comprehensive investigation, sampling and testing program may fail to detect all or certain subsurface conditions. The environmental, geologic, geotechnical, geochemical and hydrogeologic conditions that Golder interprets to exist between and beyond sampling points may differ from those that actually exist. In addition to soil variability, fill of variable physical and chemical composition can be present over portions of the site or on adjacent properties. The professional services retained for this project include only the geotechnical aspects of the subsurface conditions at the site, unless otherwise specifically stated and identified in the report. The presence or implication(s) of possible surface and/or subsurface contamination resulting from previous activities or uses of the site and/or resulting from the introduction onto the site of materials from off-site sources are outside the terms of reference for this project and have not been investigated or addressed.

Soil and groundwater conditions shown in the factual data and described in the report are the observed conditions at the time of their determination or measurement. Unless otherwise noted, those conditions form the basis of the recommendations in the report. Groundwater conditions may vary between and beyond reported locations and can be affected by annual, seasonal and meteorological conditions. The condition of the soil, rock and groundwater may be significantly altered by construction activities (traffic, excavation, groundwater level lowering, pile driving, blasting, etc.) on the site or on adjacent sites. Excavation may expose the soils to changes due to wetting, drying or frost. Unless otherwise indicated the soil must be protected from these changes during construction.

Sample Disposal: Golder will dispose of all uncontaminated soil and/or rock samples 90 days following issue of this report or, upon written request of the Client, will store uncontaminated samples and materials at the Client's expense. In the event that actual contaminated soils, fills or groundwater are encountered or are inferred to be present, all contaminated samples shall remain the property and responsibility of the Client for proper disposal.

Follow-Up and Construction Services: All details of the design were not known at the time of submission of Golder's report. Golder should be retained to review the final design, project plans and documents prior to construction, to confirm that they are consistent with the intent of Golder's report.

During construction, Golder should be retained to perform sufficient and timely observations of encountered conditions to confirm and document that the subsurface conditions do not materially differ from those interpreted conditions considered in the preparation of Golder's report and to confirm and document that construction activities do not adversely affect the suggestions, recommendations and opinions contained in Golder's report. Adequate field review, observation and testing during construction are necessary for Golder to be able to provide letters of assurance, in accordance with the requirements of many regulatory authorities. In cases where this recommendation is not followed, Golder's responsibility is limited to interpreting accurately the information encountered at the borehole locations, at the time of their initial determination or measurement during the preparation of the Report.



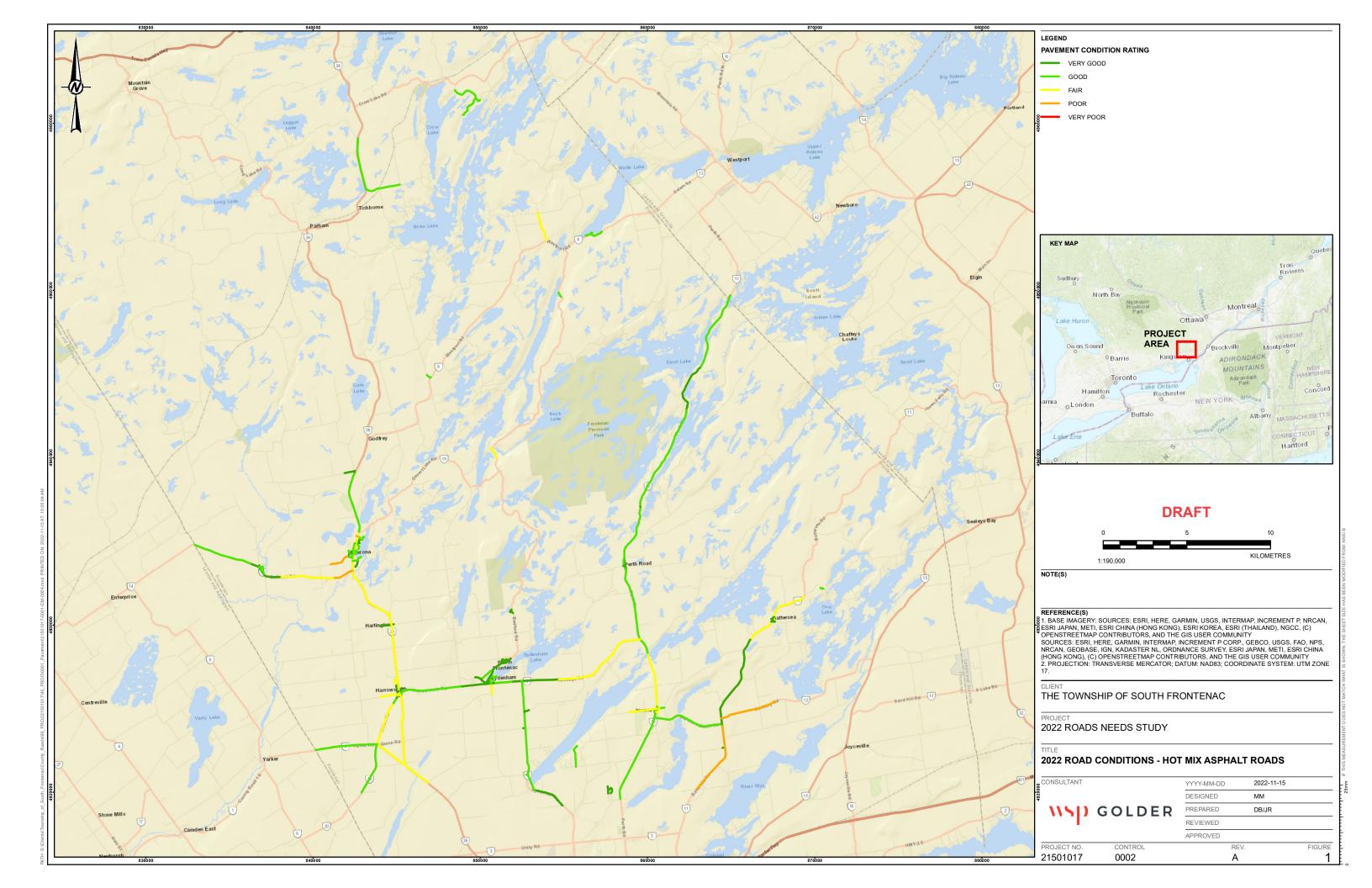
Changed Conditions and Drainage: Where conditions encountered at the site differ significantly from those anticipated in this report, either due to natural variability of subsurface conditions or construction activities, it is a condition of this report that Golder be notified of any changes and be provided with an opportunity to review or revise the recommendations within this report. Recognition of changed soil and rock conditions requires experience and it is recommended that Golder be employed to visit the site with sufficient frequency to detect if conditions have changed significantly.

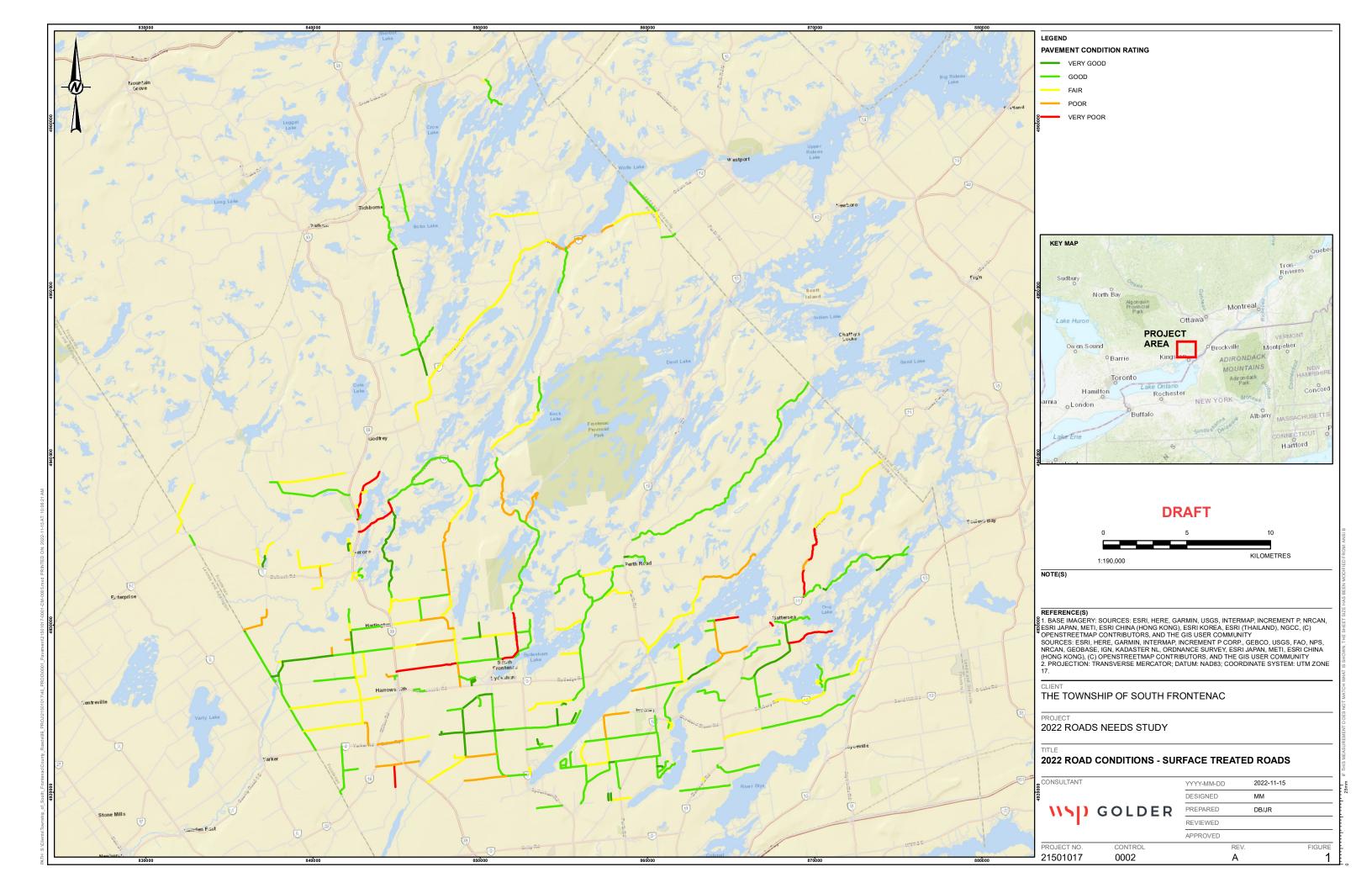
Drainage of subsurface water is commonly required either for temporary or permanent installations for the project. Improper design or construction of drainage or dewatering can have serious consequences. Golder takes no responsibility for the effects of drainage unless specifically involved in the detailed design and construction monitoring of the system.

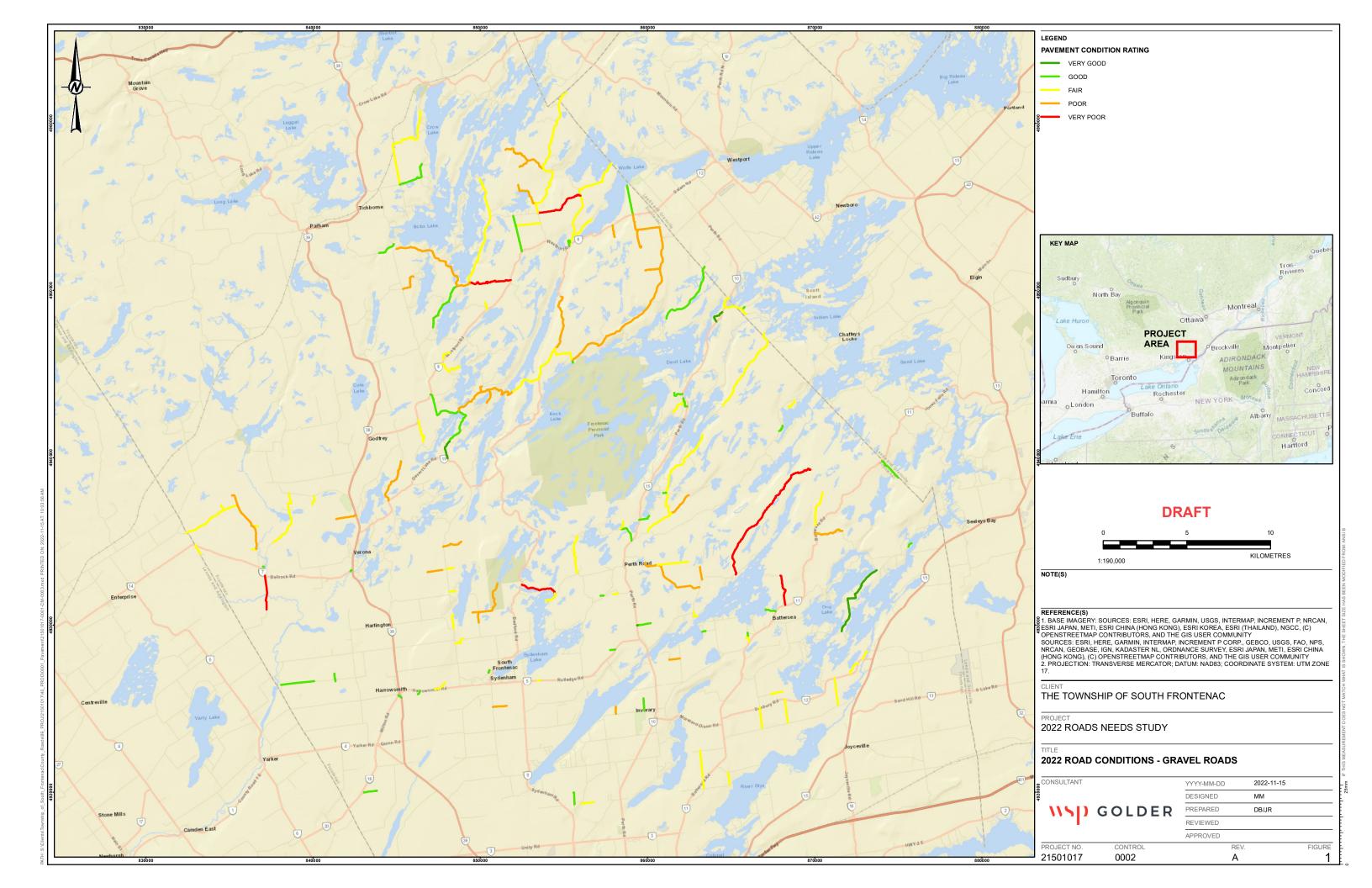


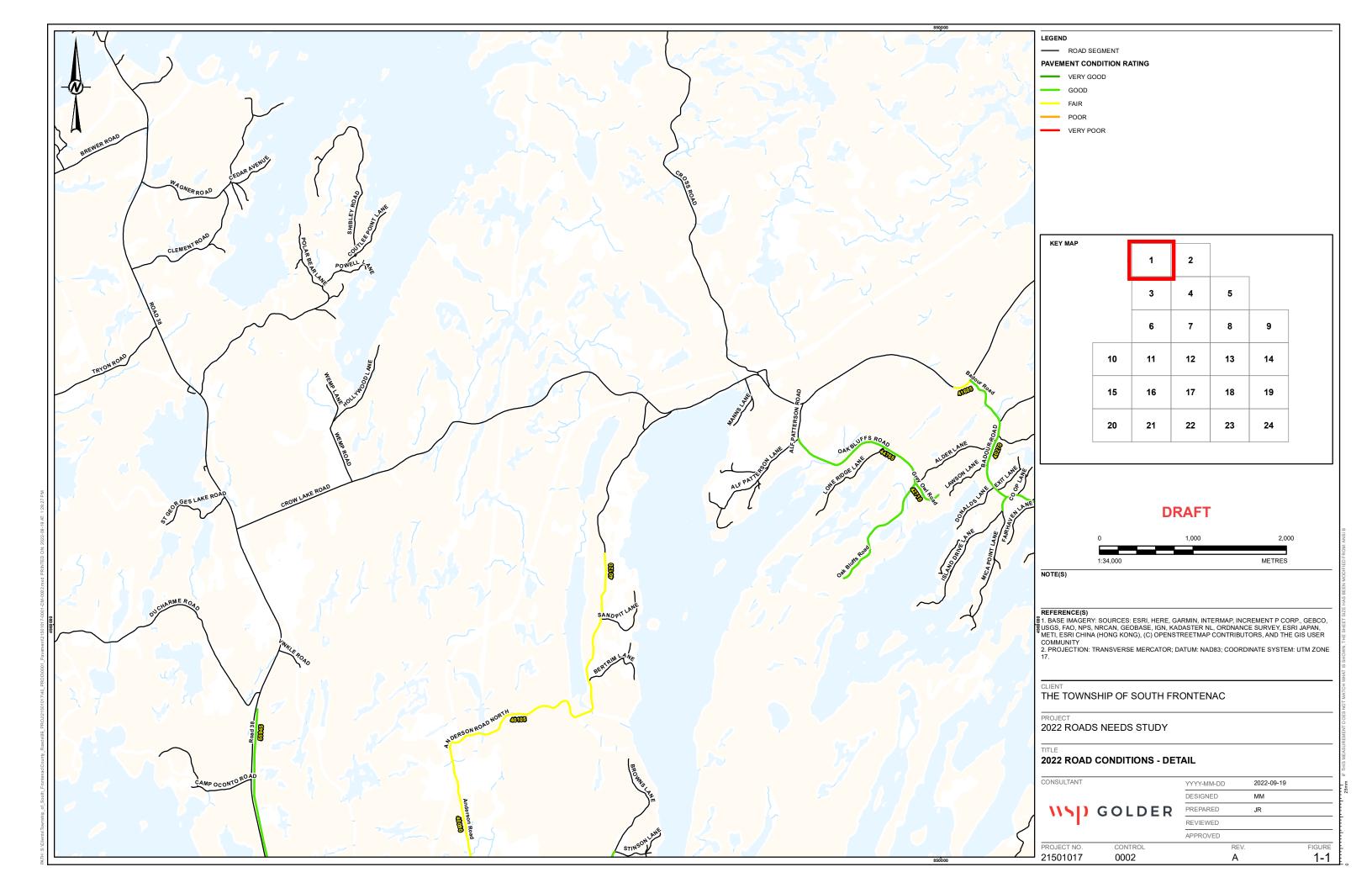
APPENDIX B

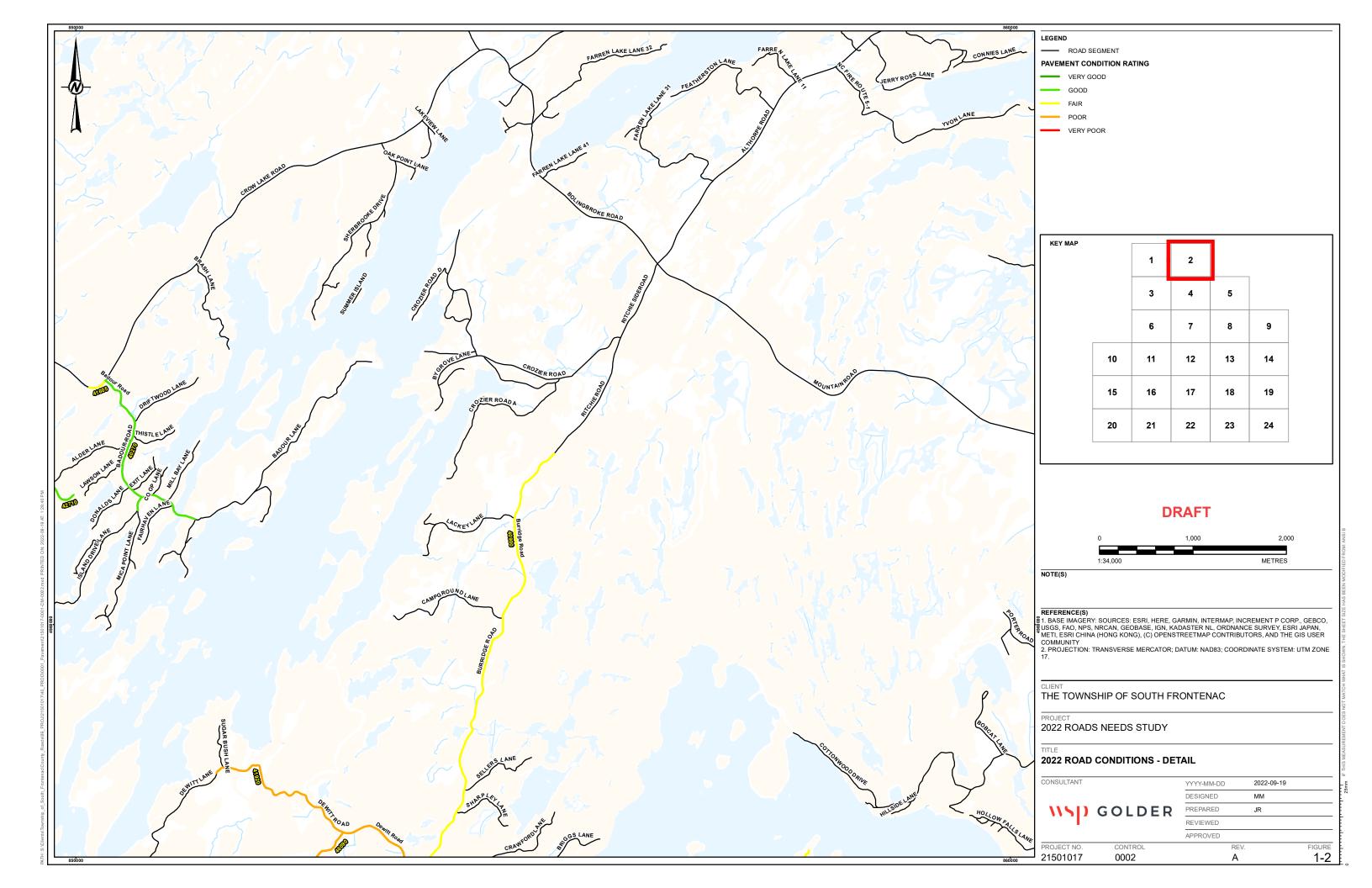
Road Network Maps with 2022 Condition Rating

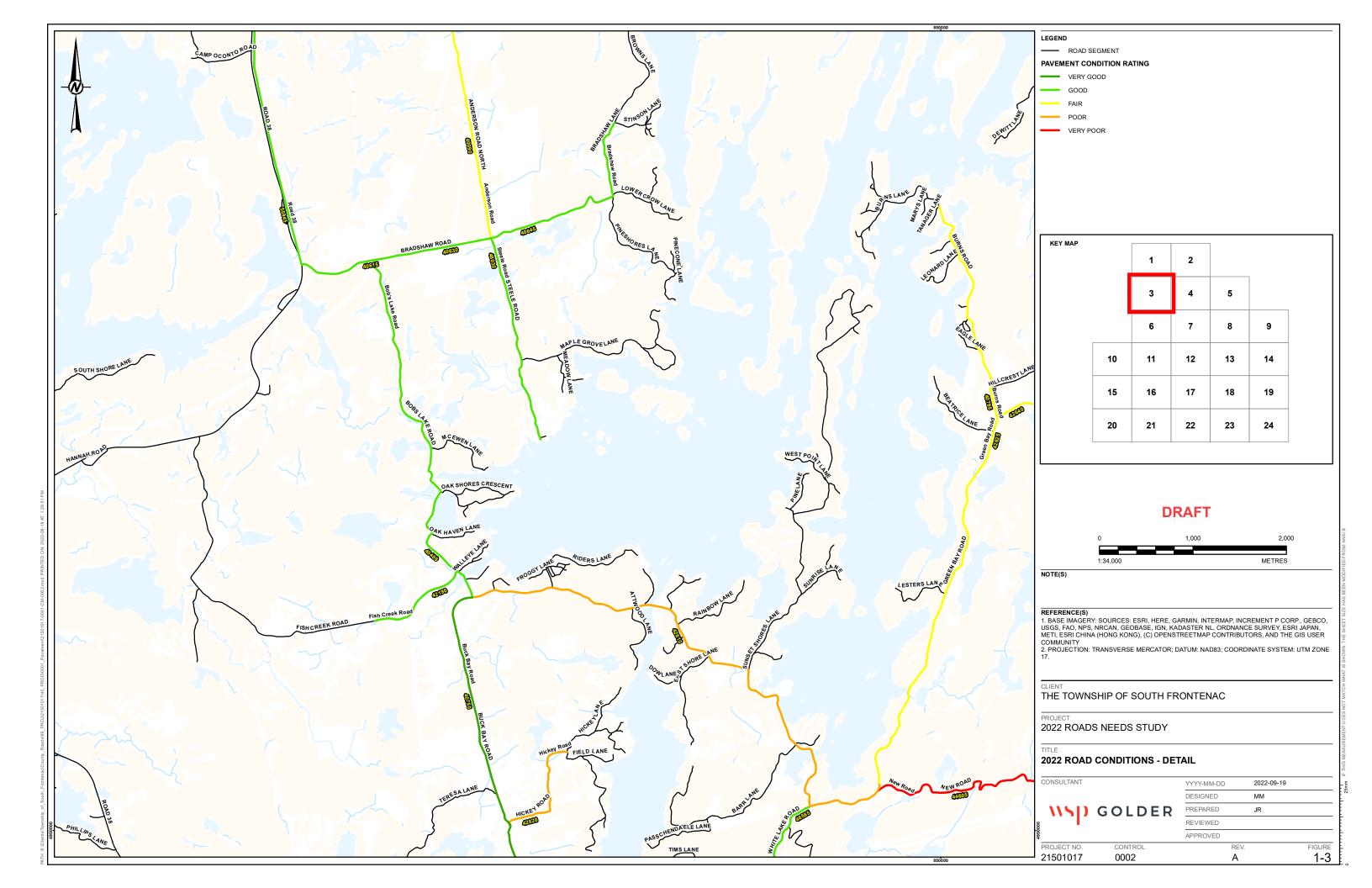


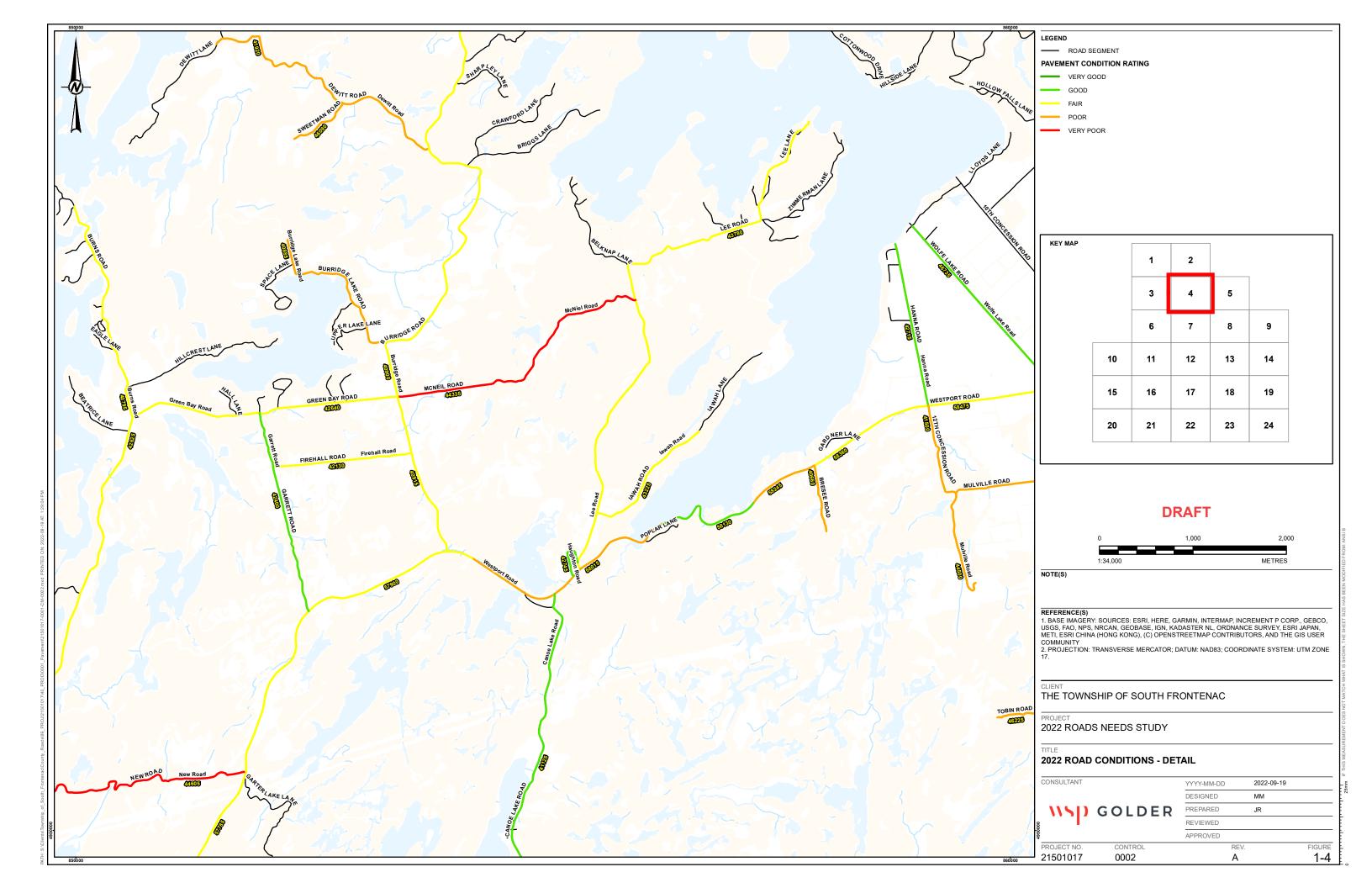


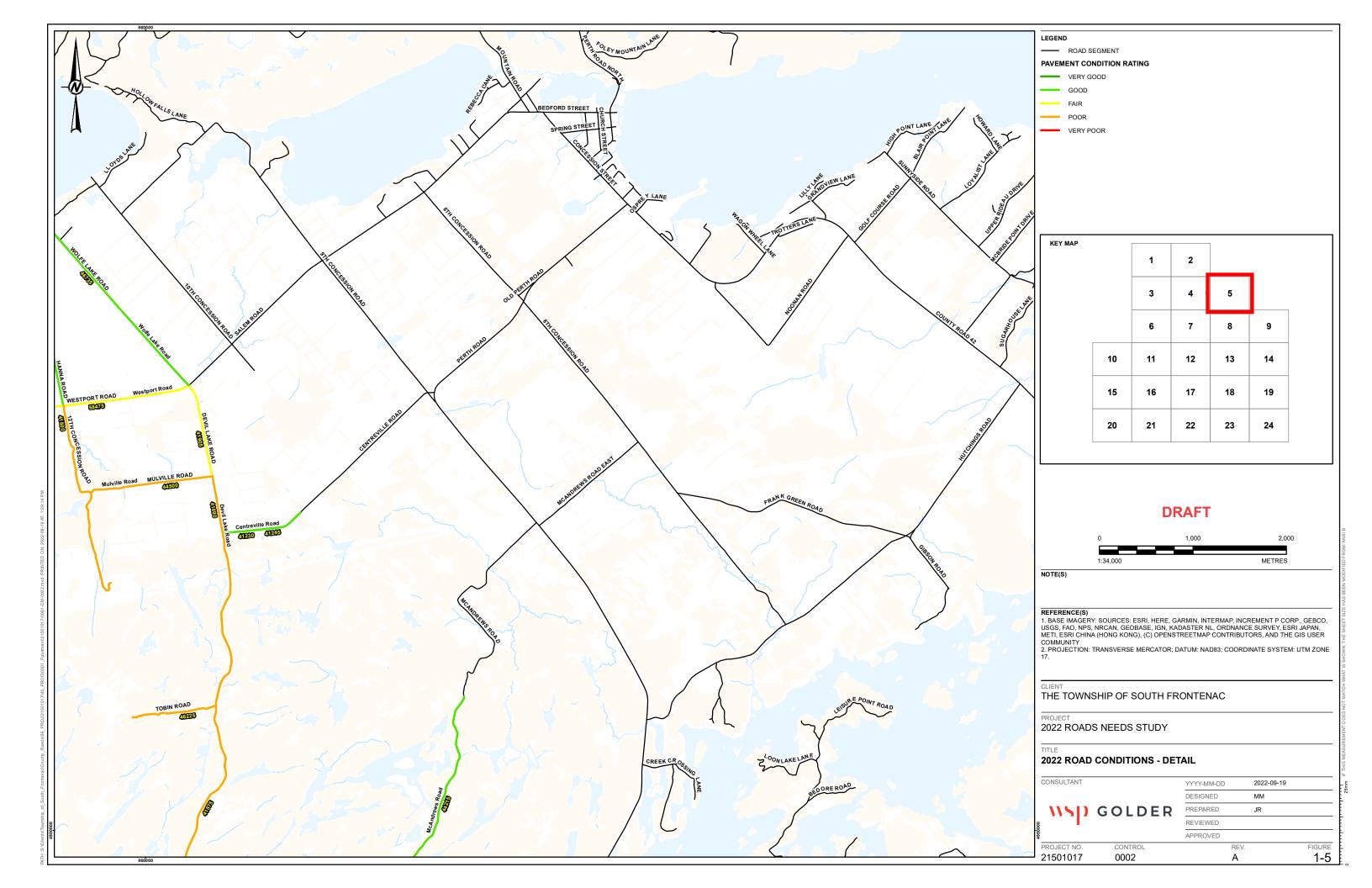


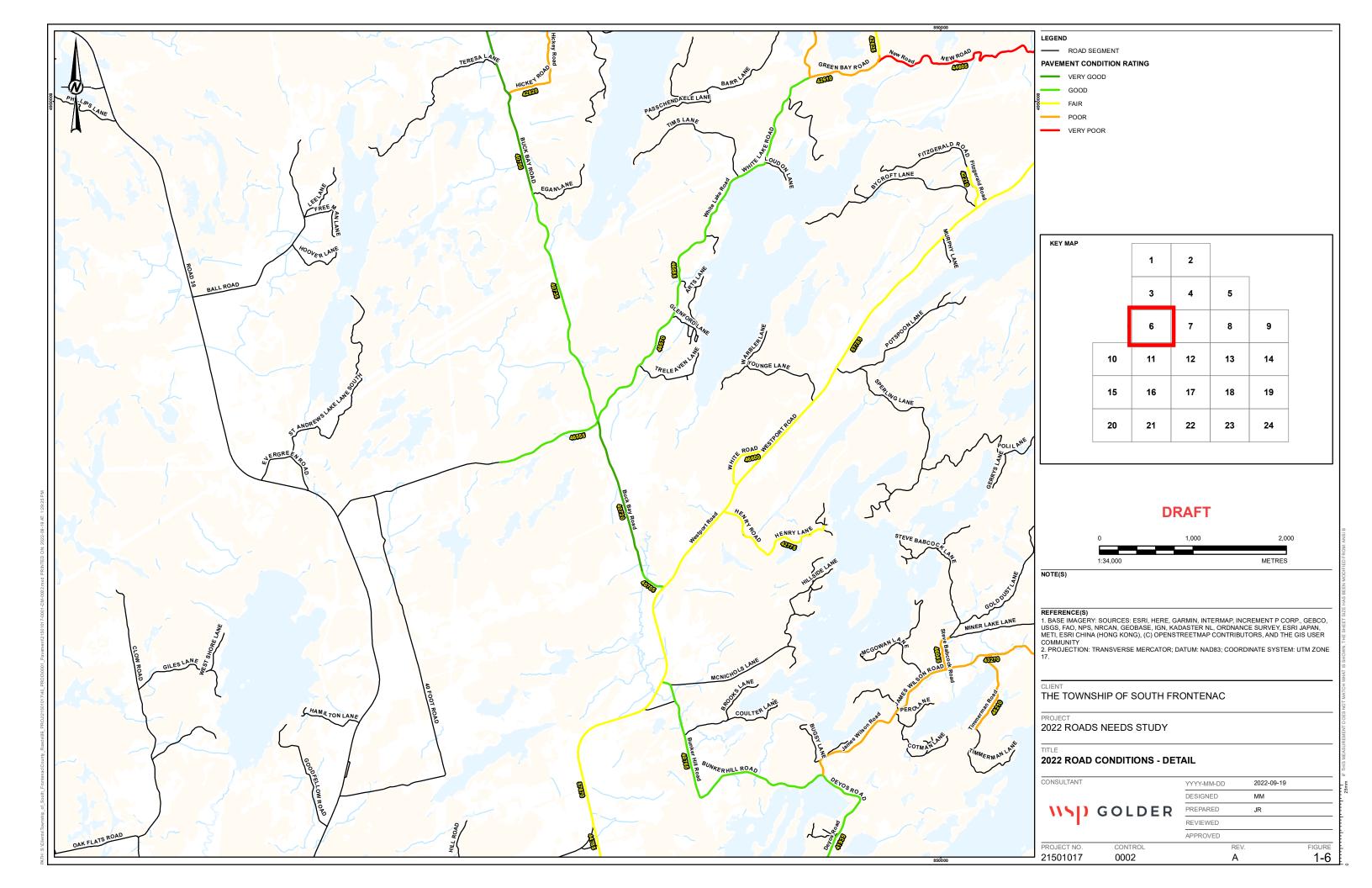


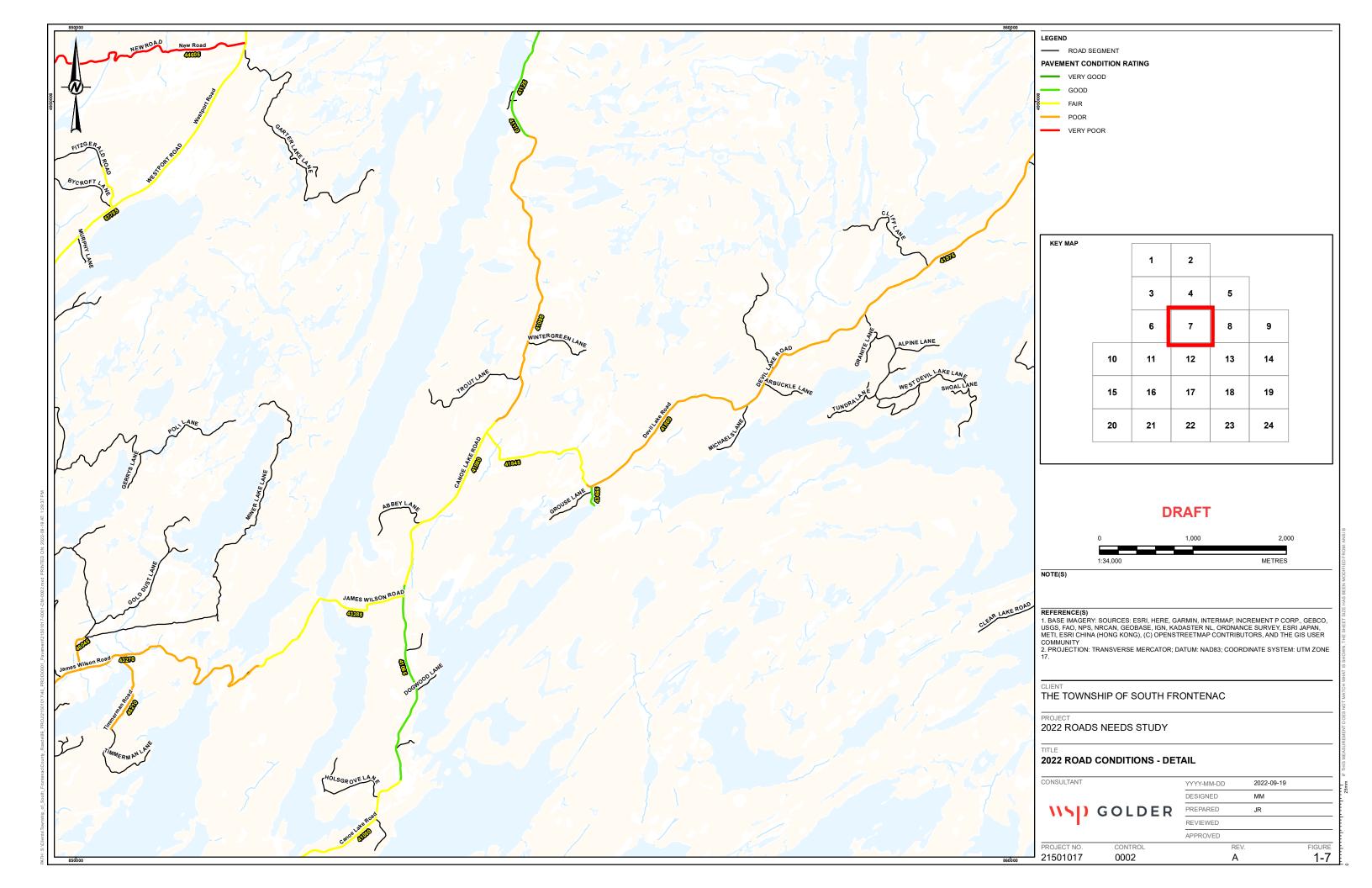


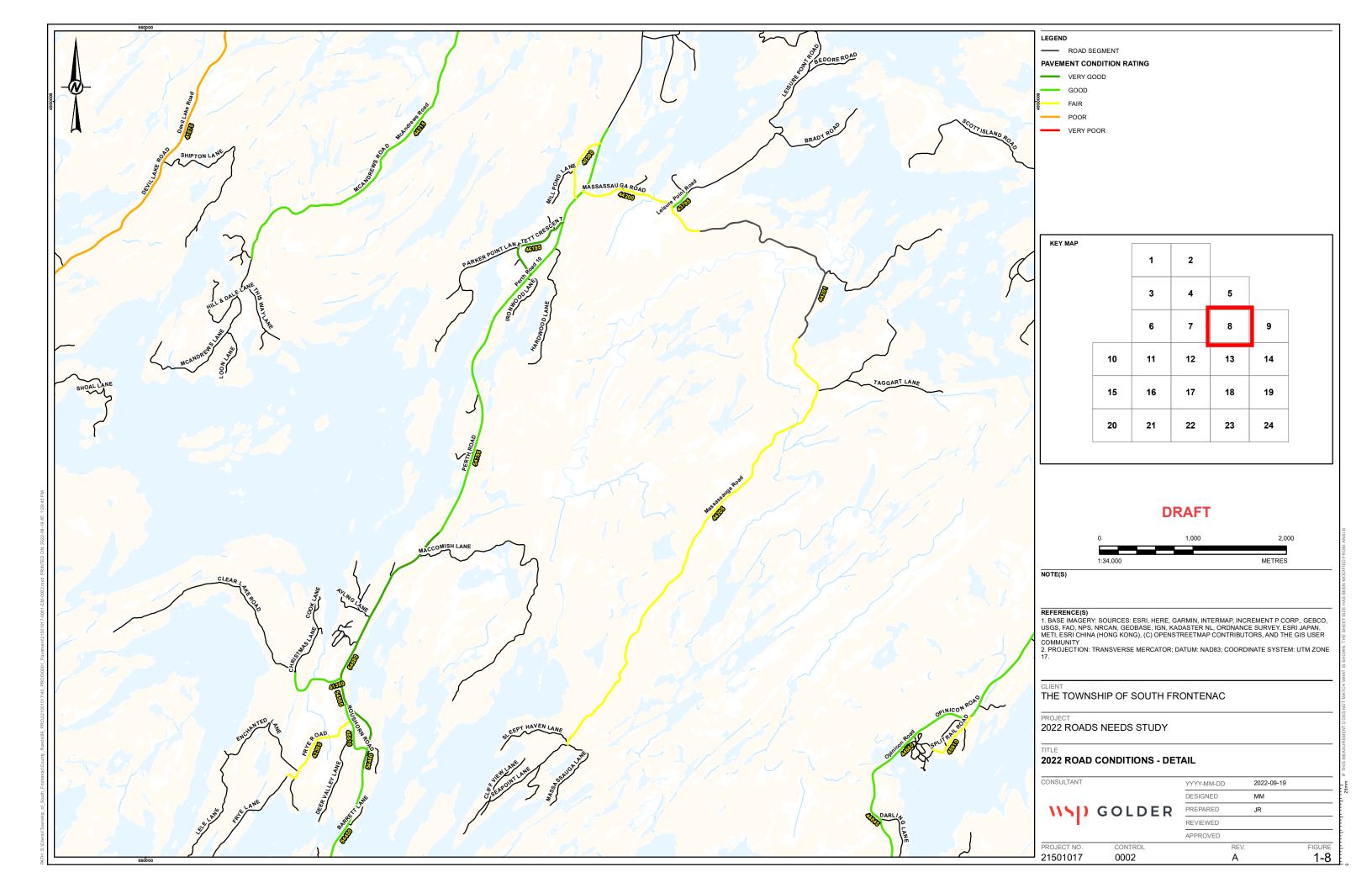


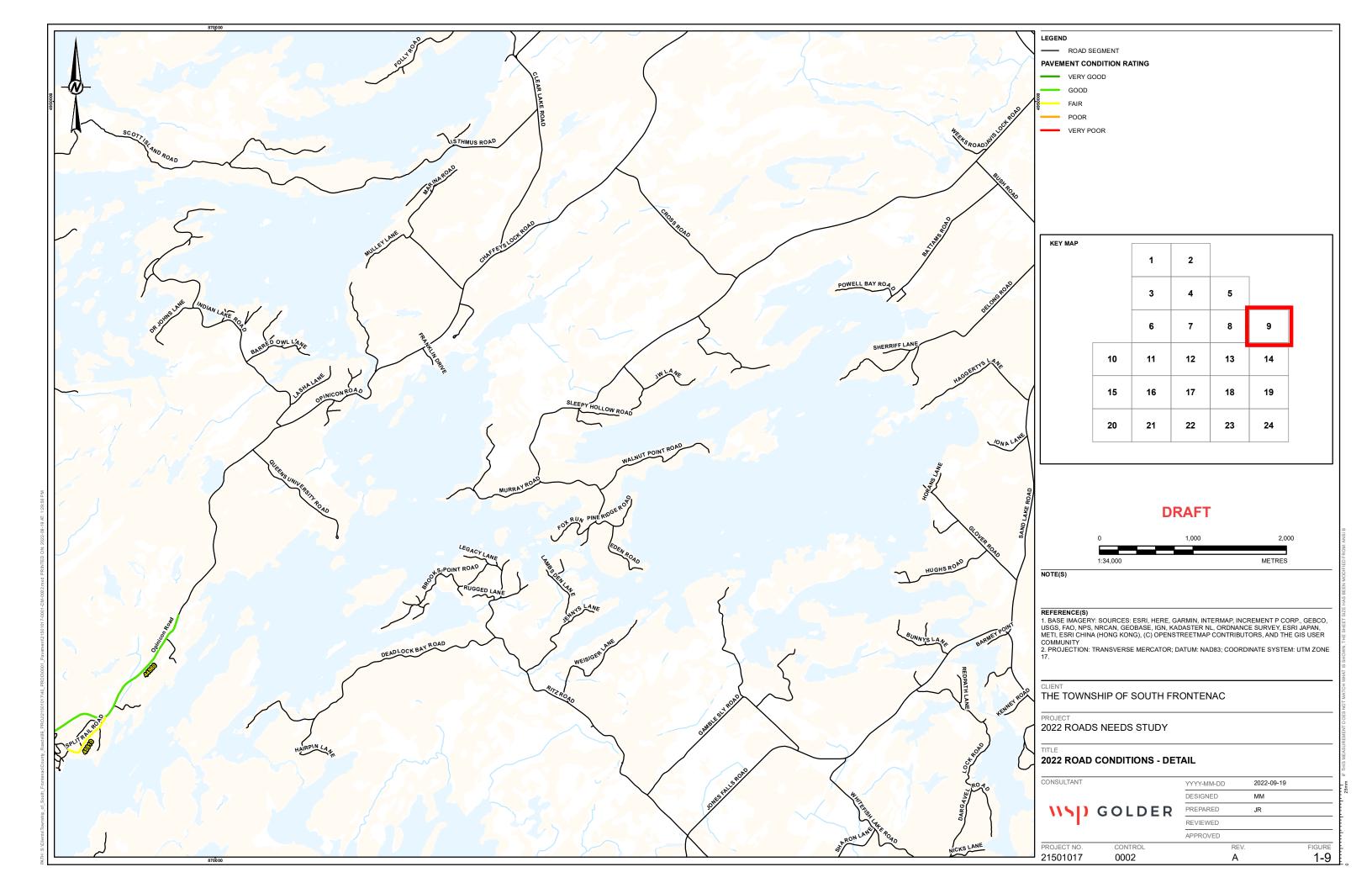


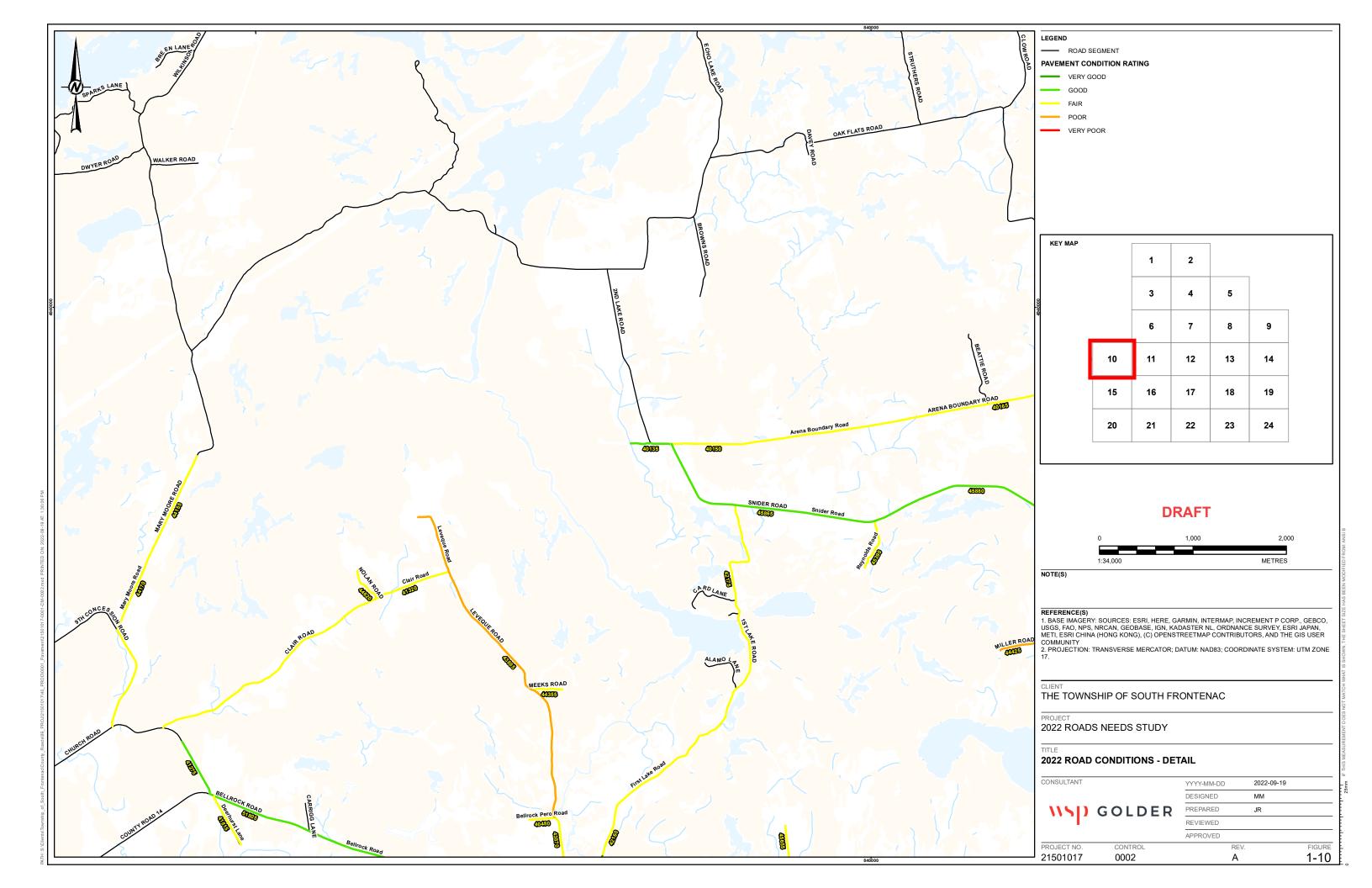


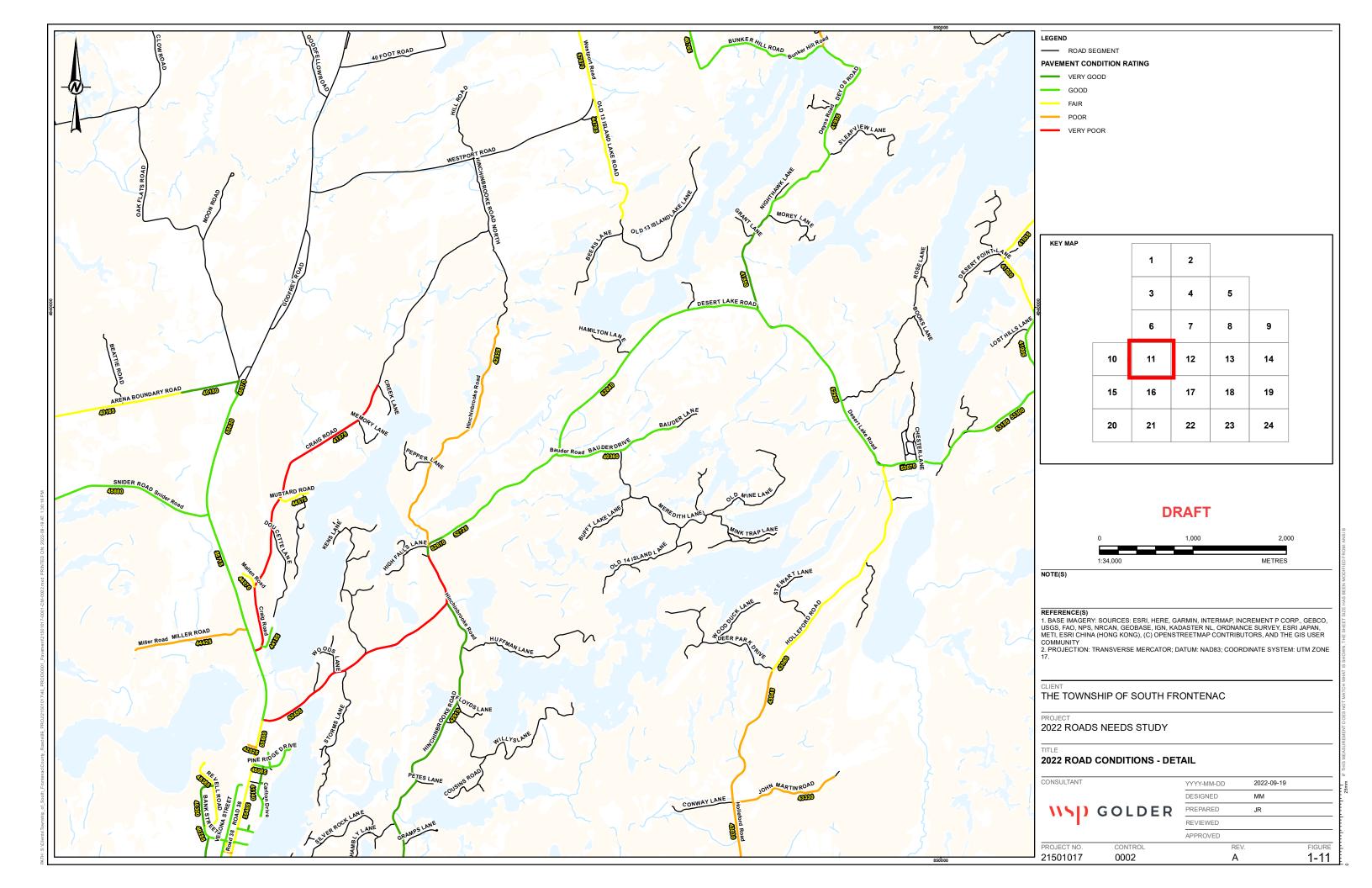


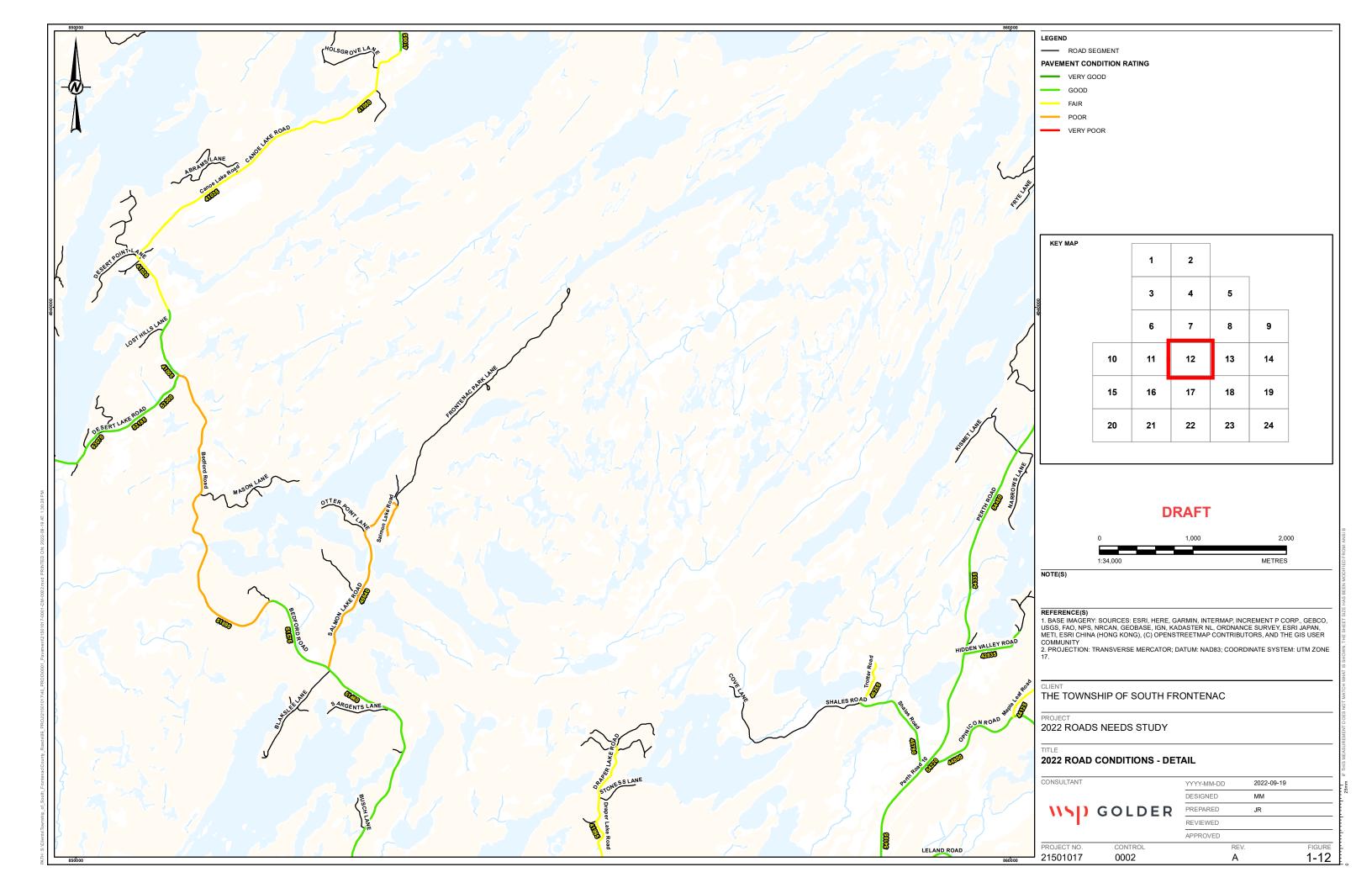


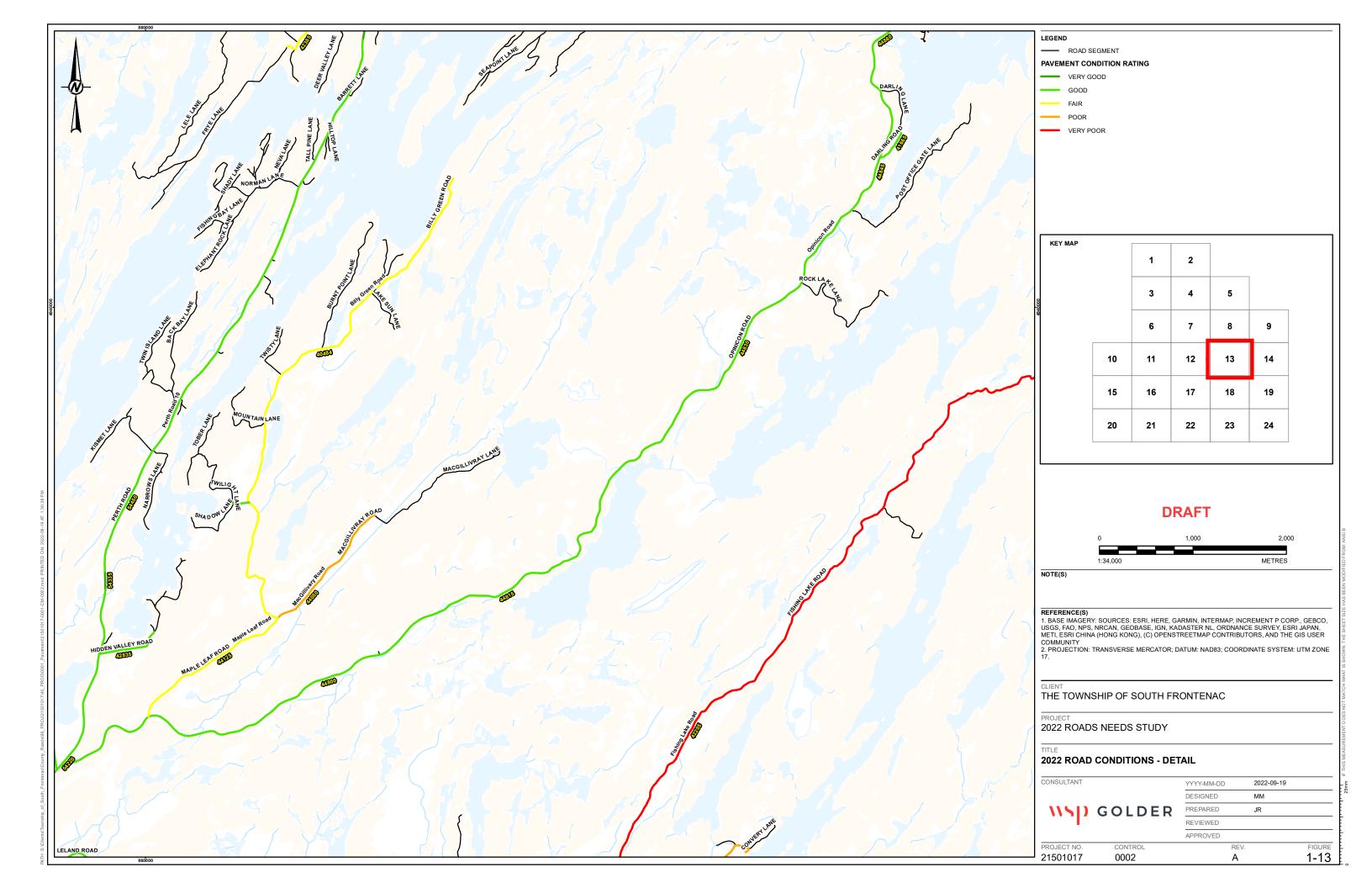


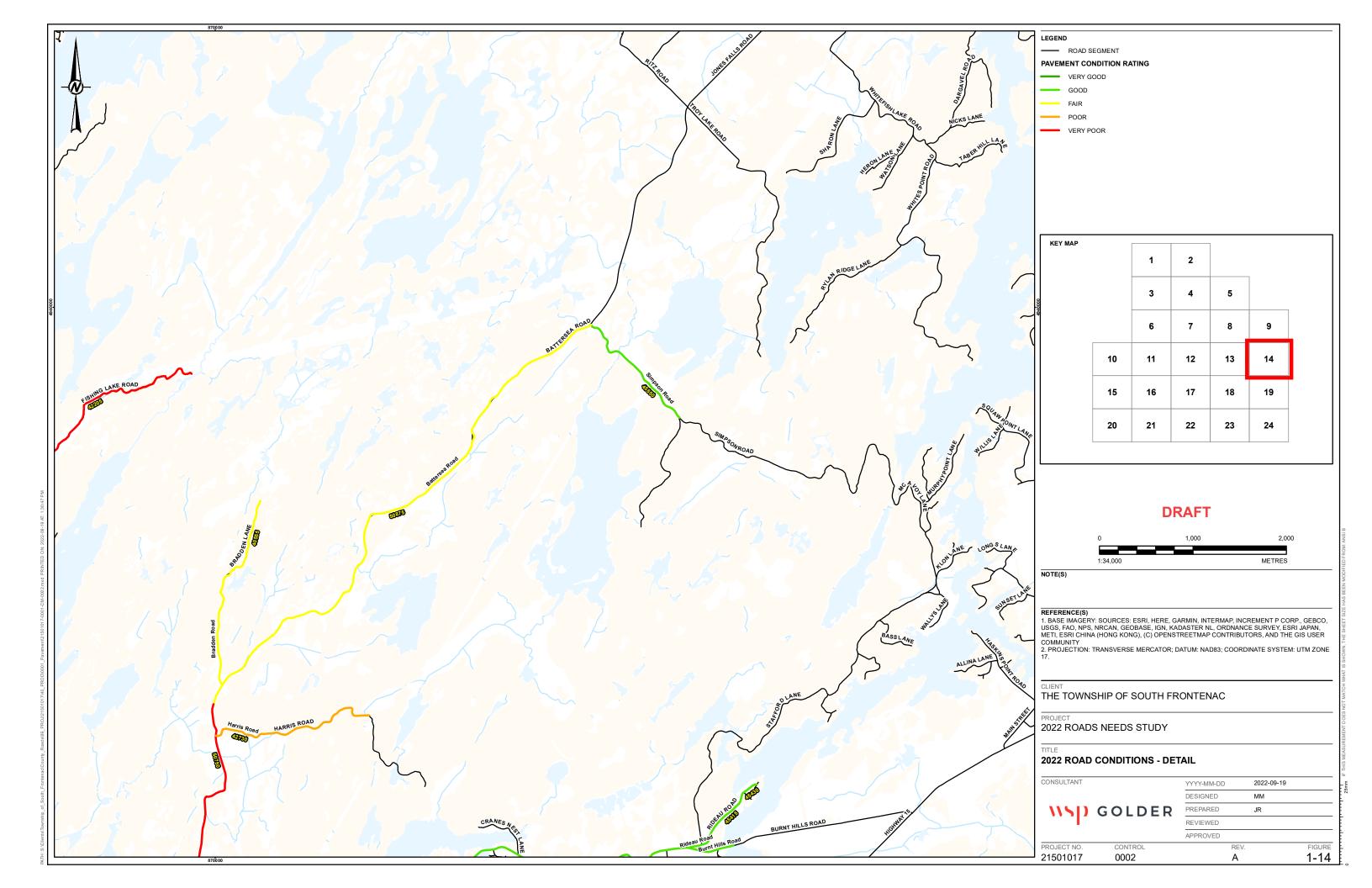


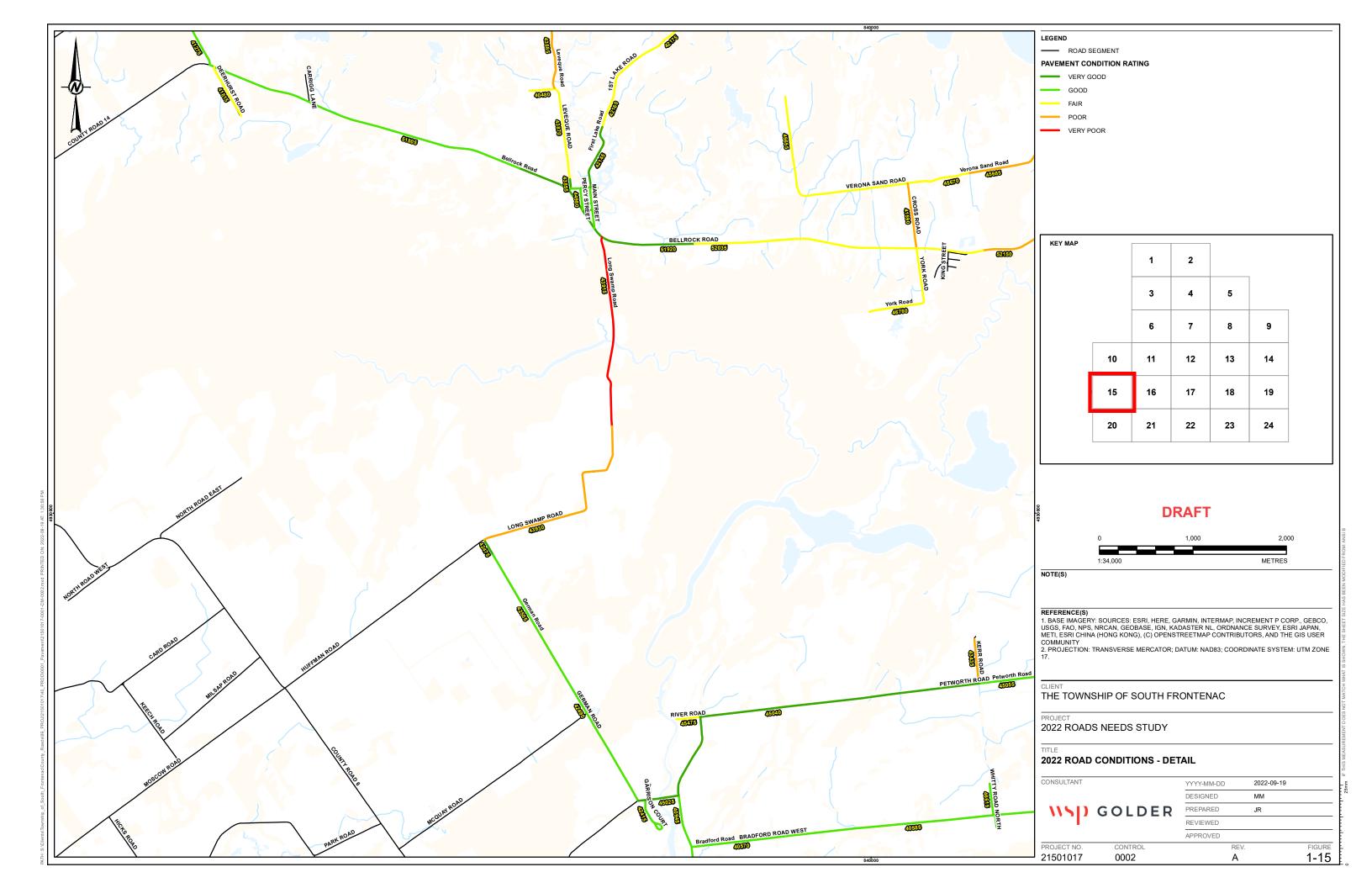


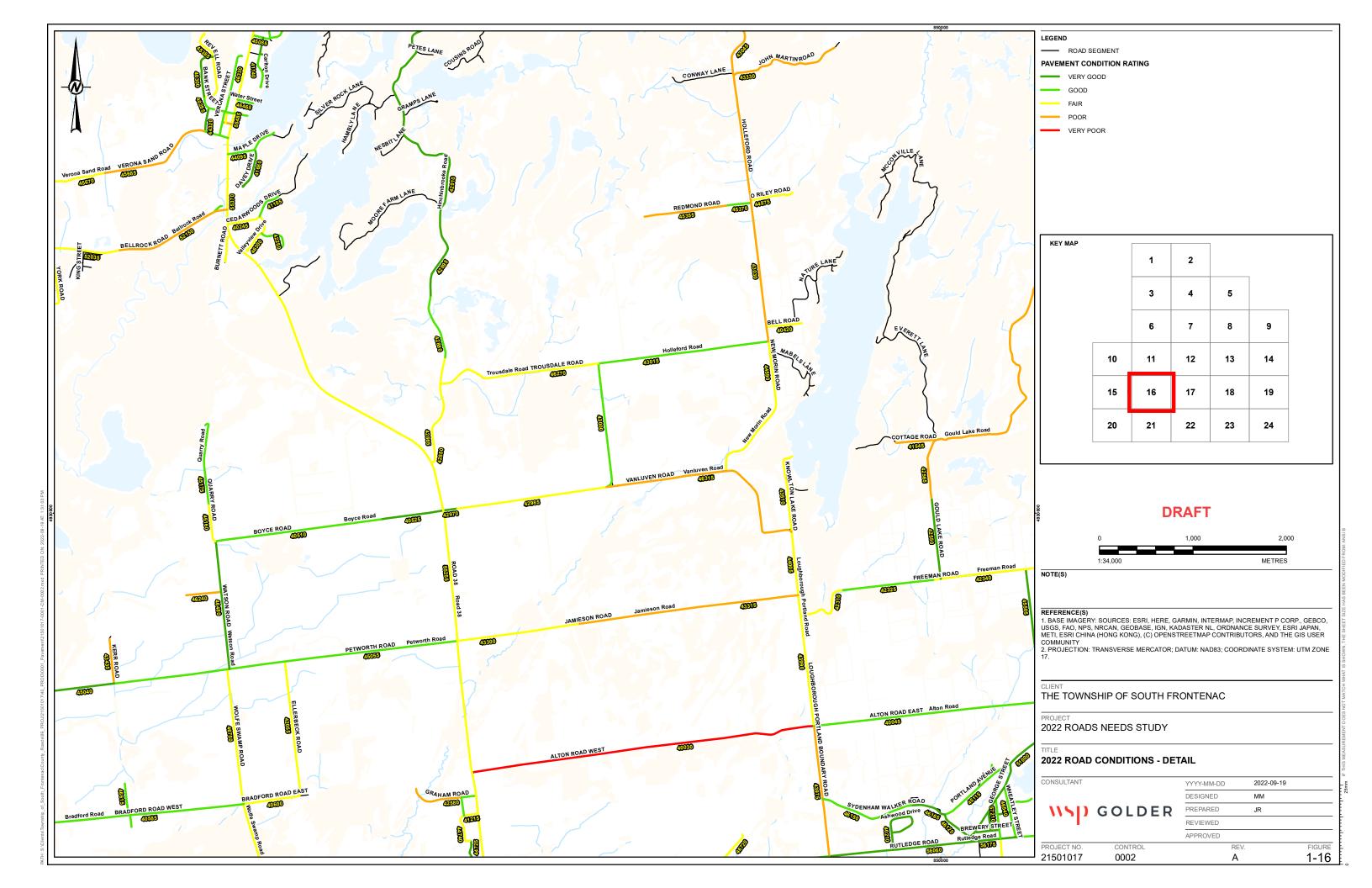


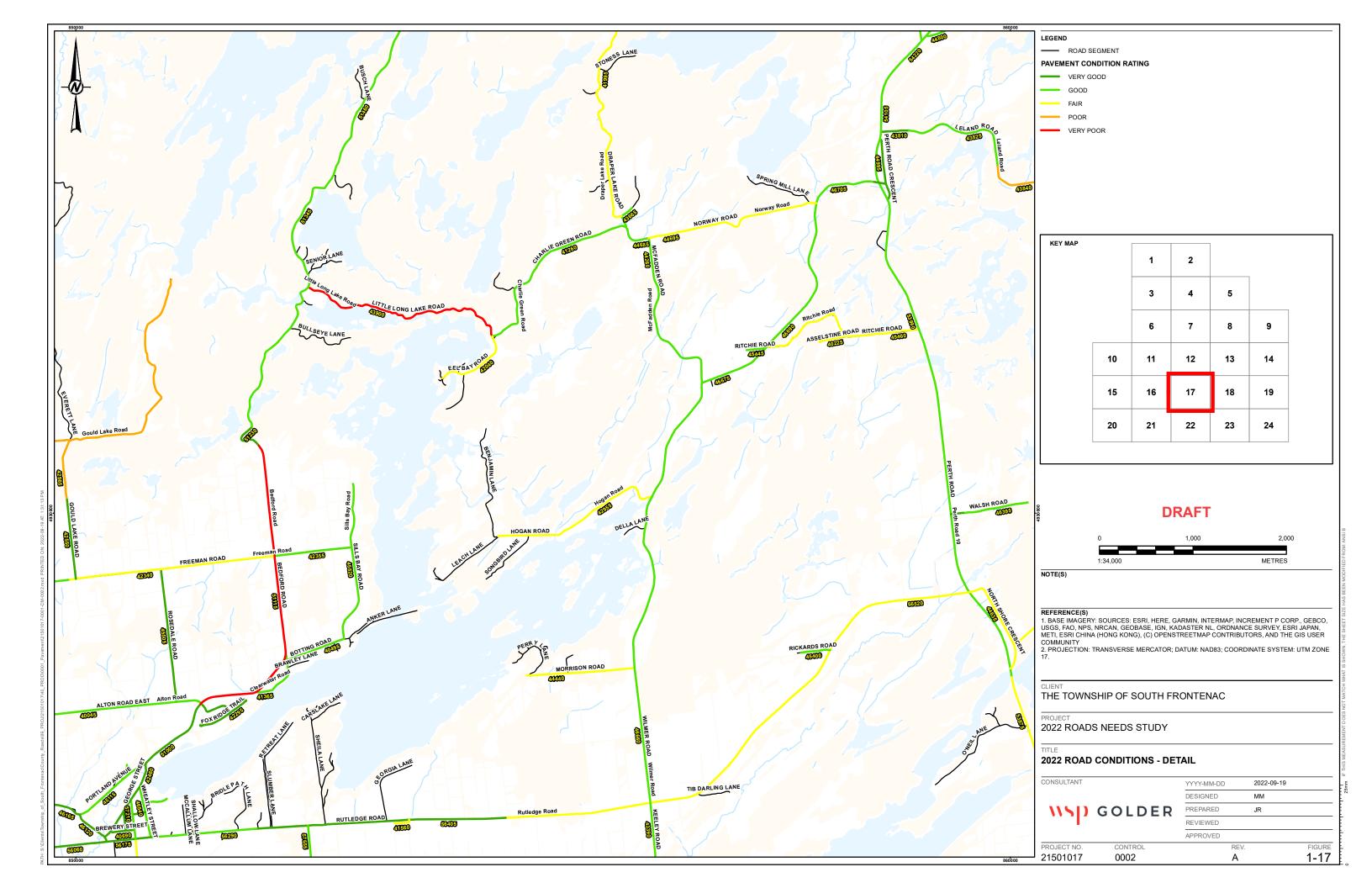


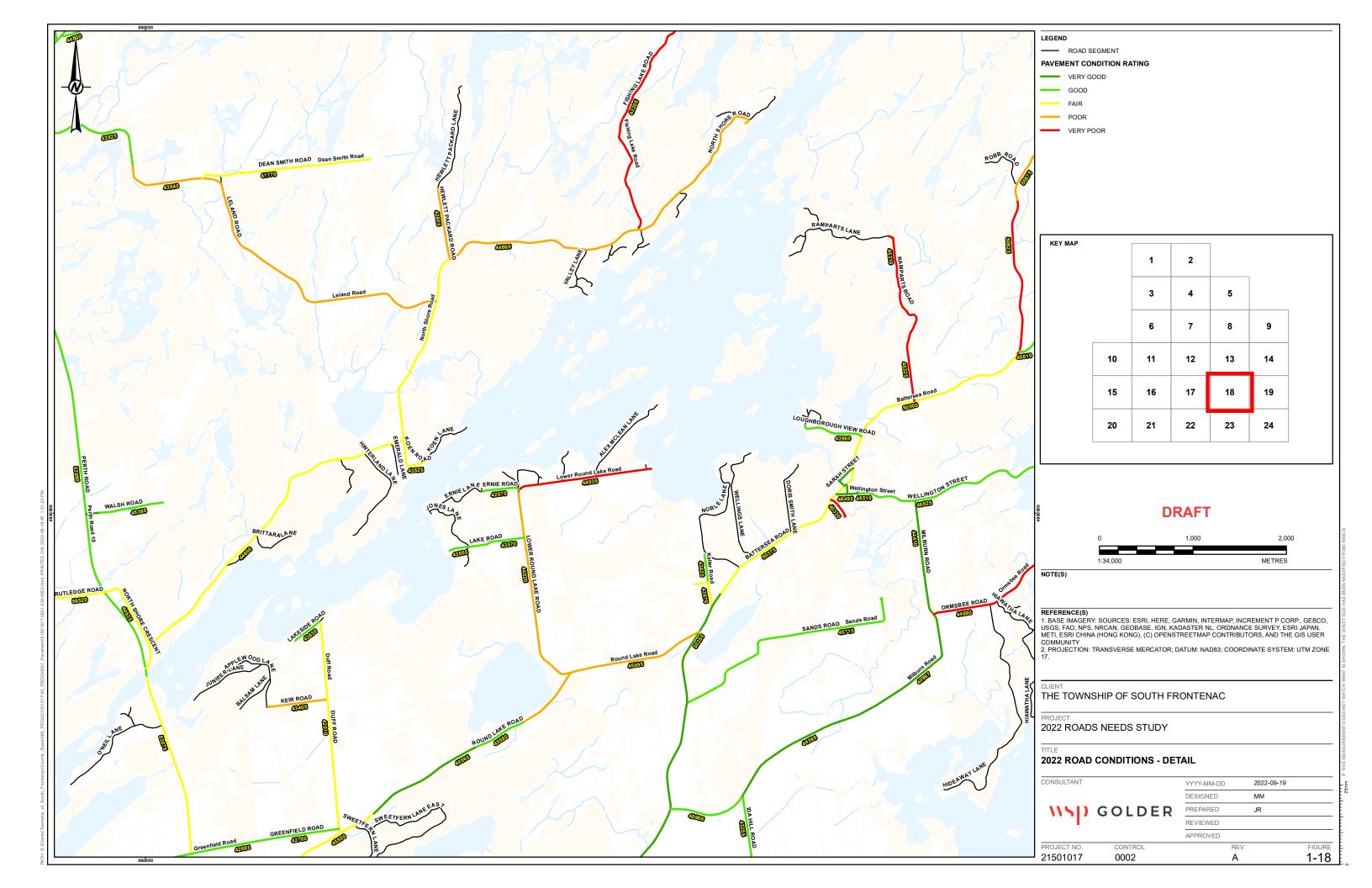


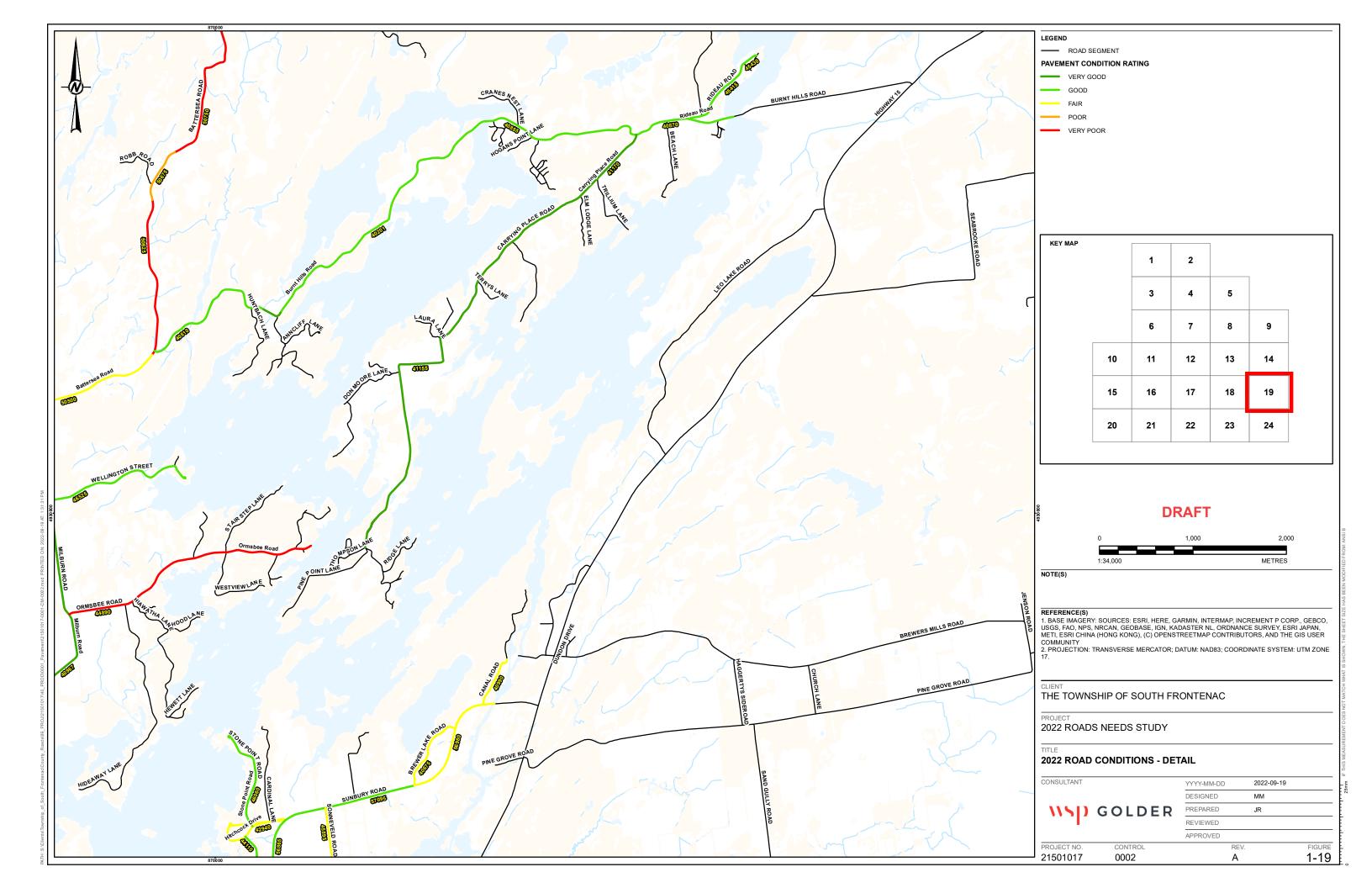


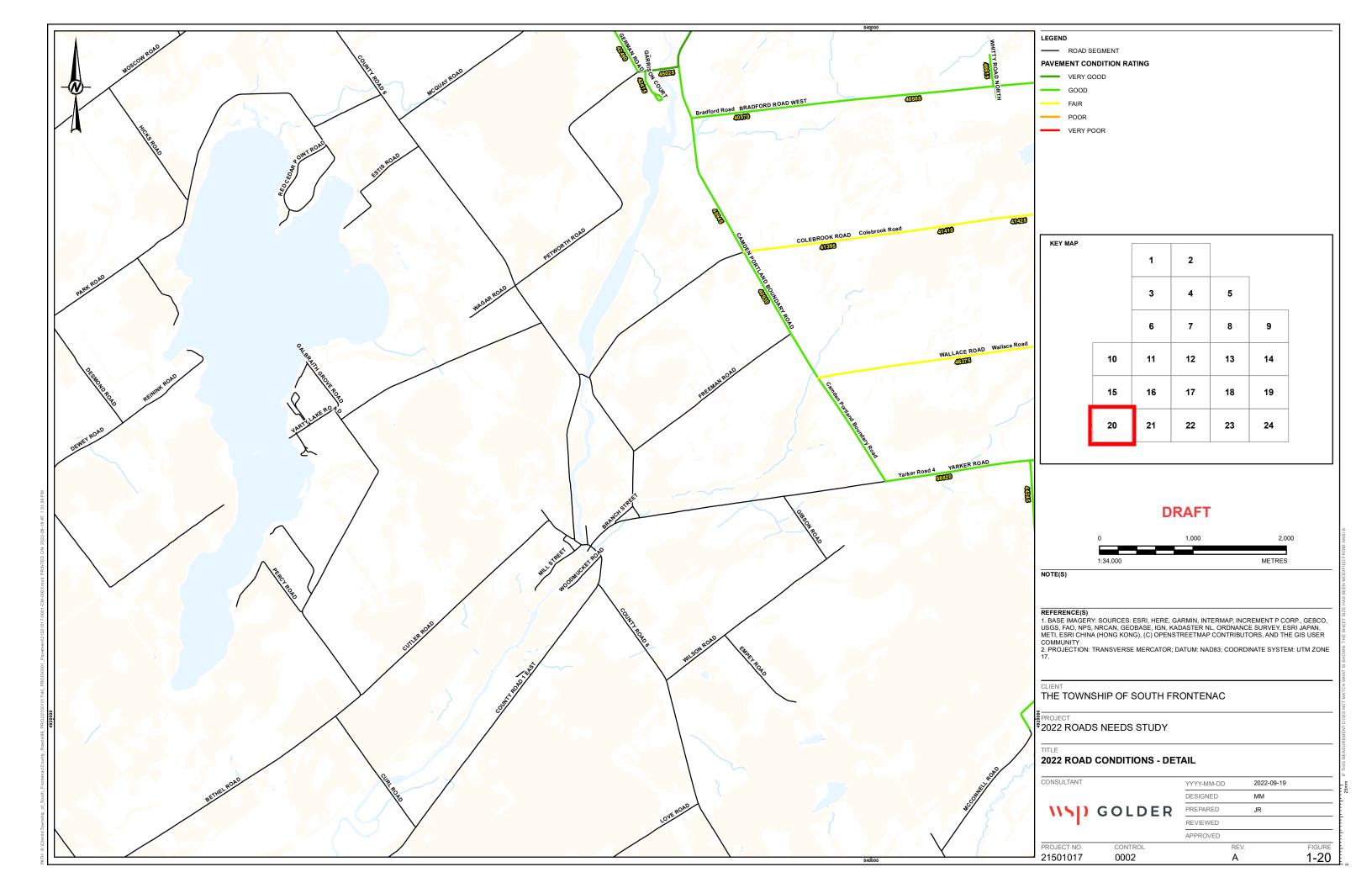


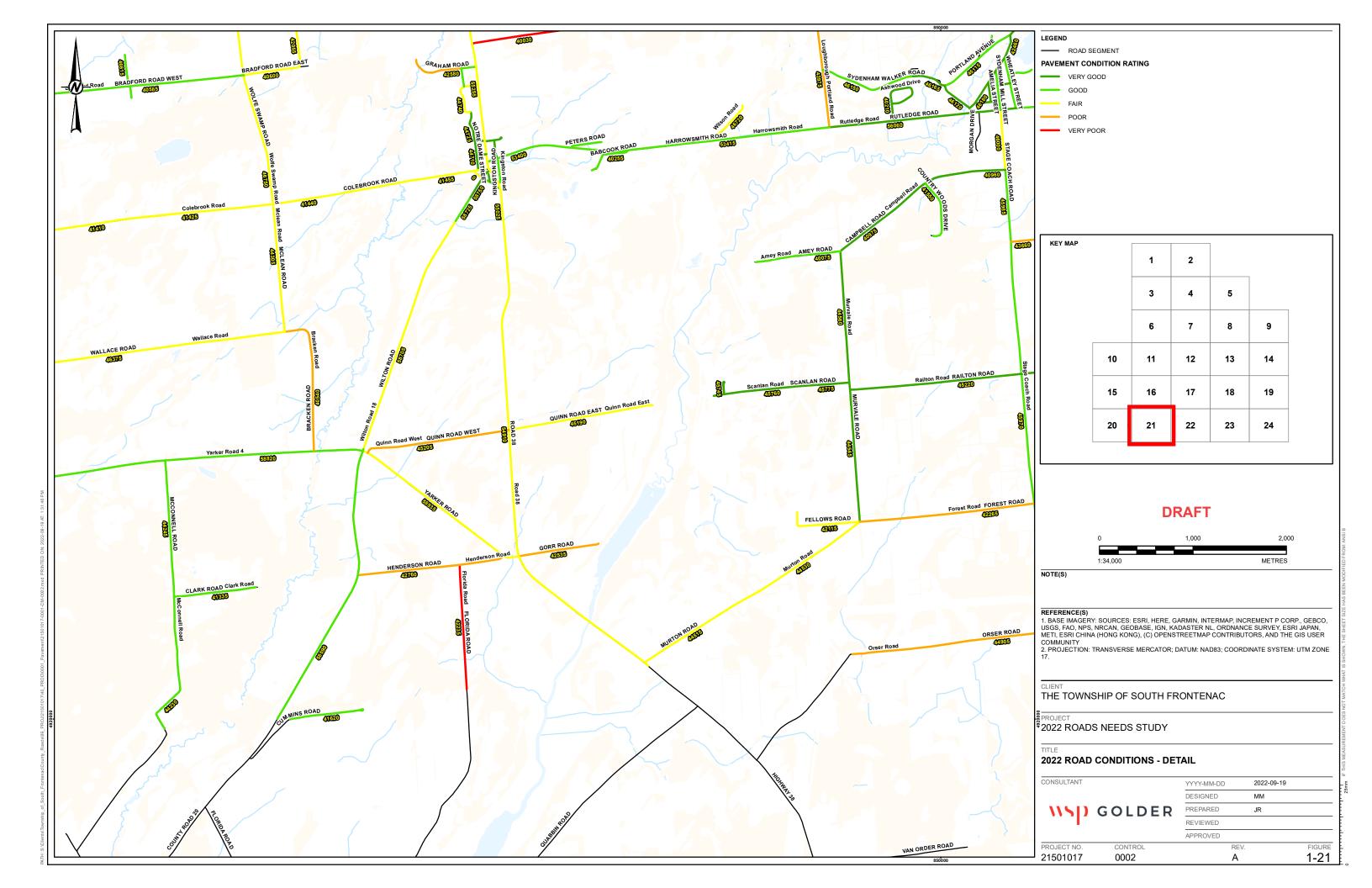


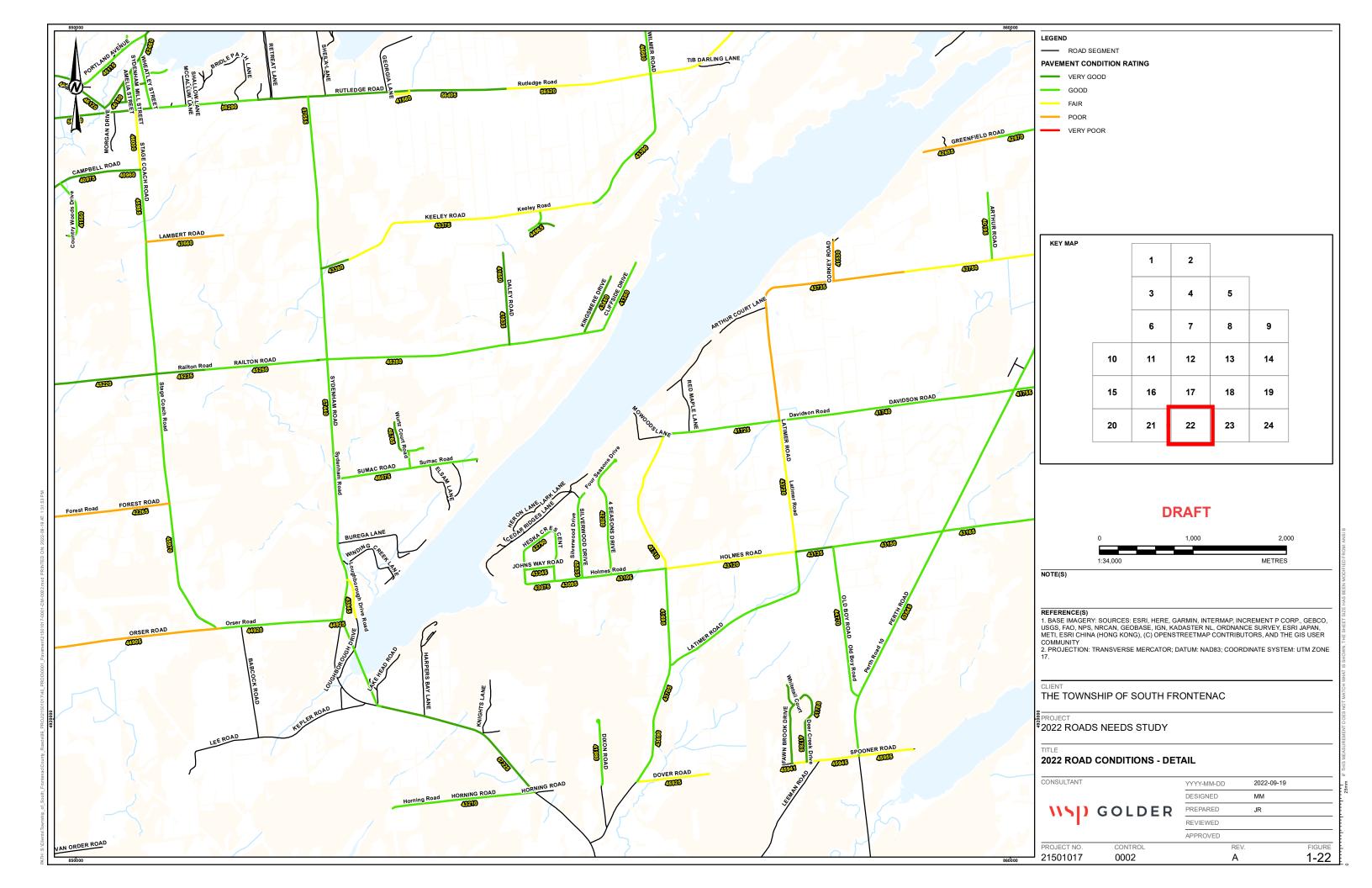


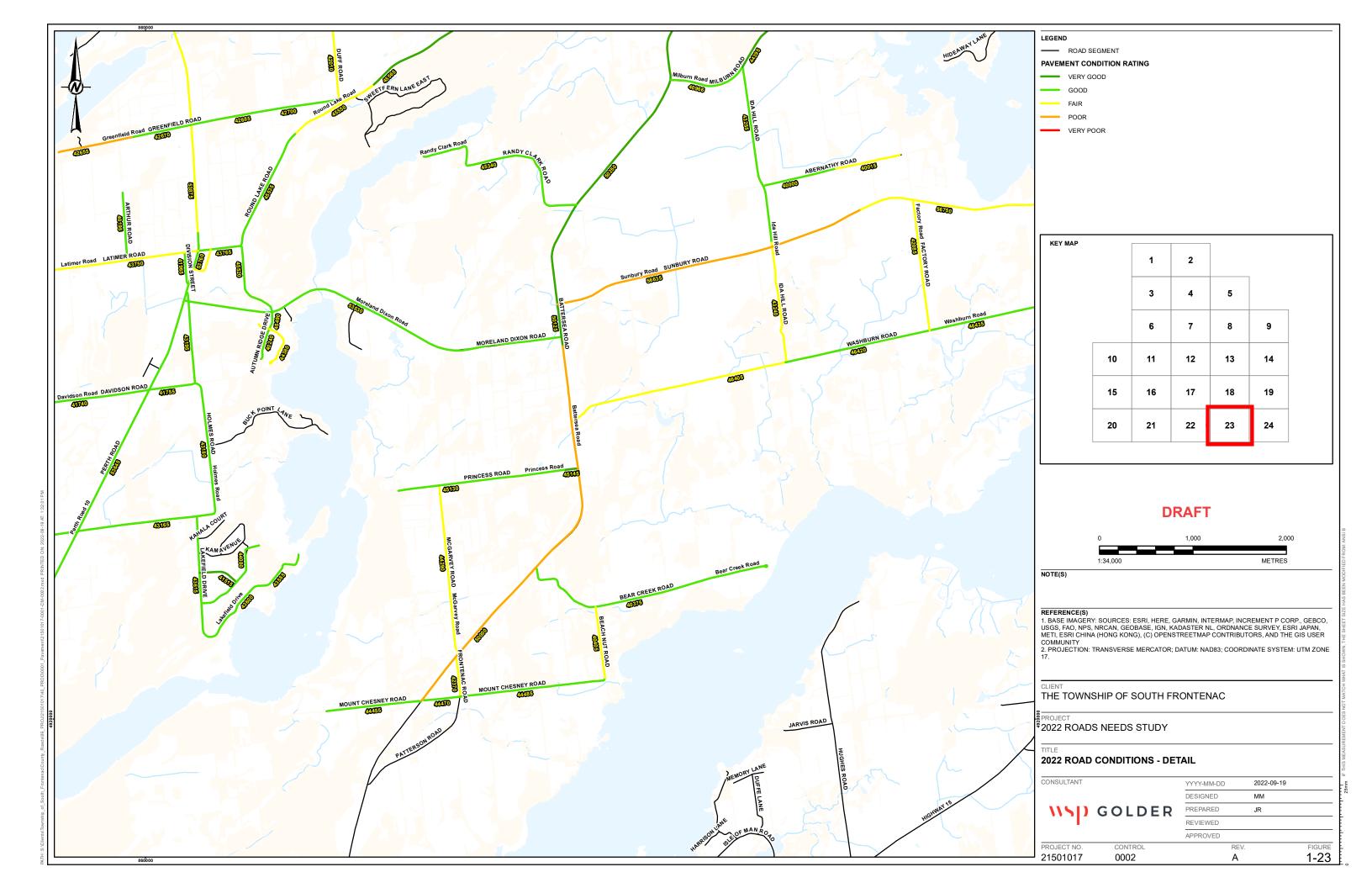


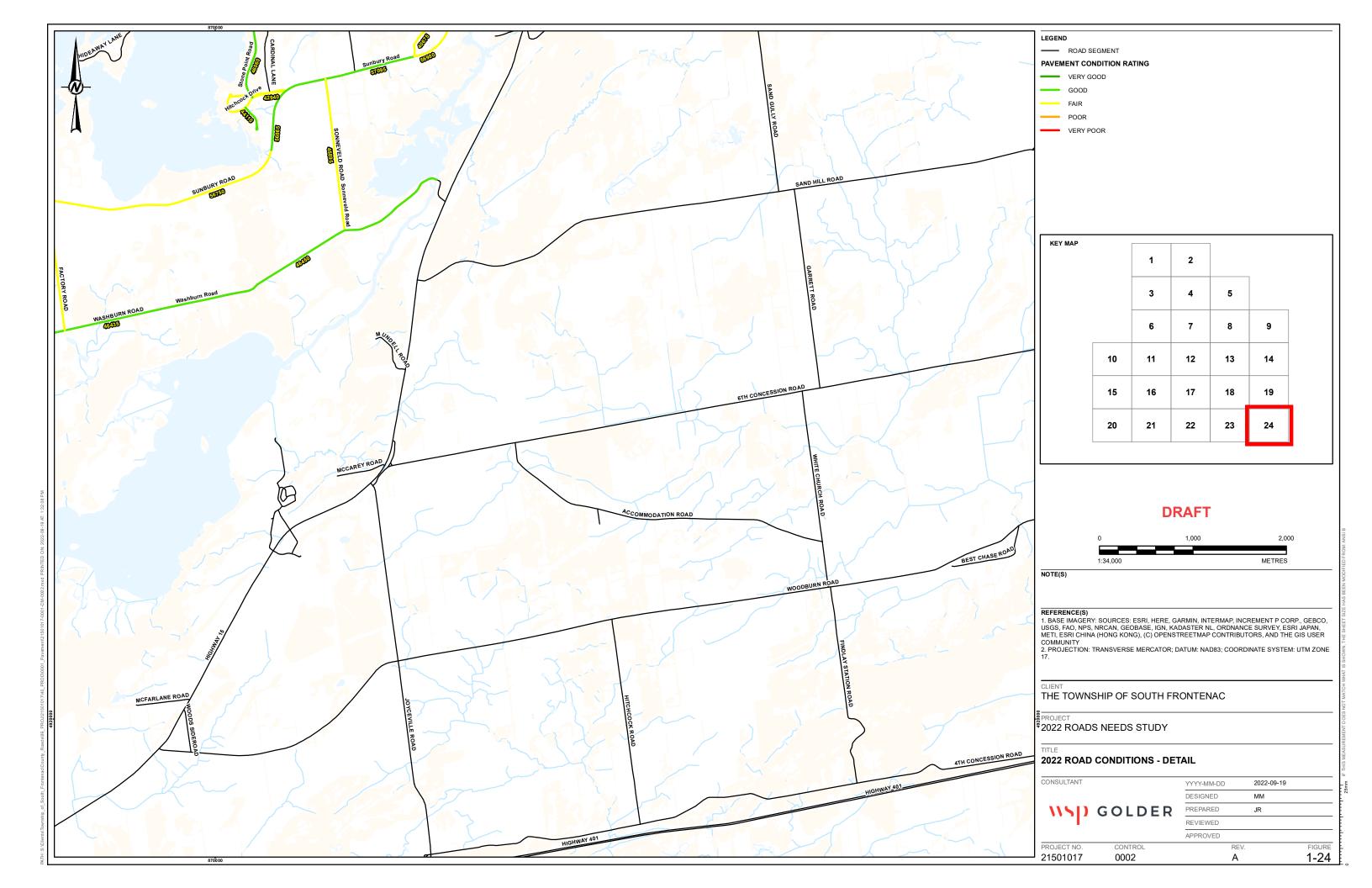












APPENDIX C

2022 South Frontenac Road Inventory

(Hot Mix Asphalt Roads)

			(HOT IVIIX AS	pilait Koausj									
Section ID	Road Name	Start	End	Functional Class	Roadside Environment	Minimum Maintenance Standard	AADT		Surface Width (m)	Surface Type	Pavement Condition Index (PCI)		DMI
50125	Battersea Road	Moreland Dixon Road	Sunbury Road	Major Arterial	Urban	3	4099	500	7	Hot Mix Asphalt	96	8.5	10
43360	Keeley Road	Sydenham Road	0.30km East of Sydenham Road	Collector	Rural		526	300	8	Hot Mix Asphalt	96		10
40690	Brewery Street	William Street	Sydenham Mill Street	Local	Urban		300	200	7	Hot Mix Asphalt	95	8	10
41305	Church Street (Harrowsmith)	Road 38	East End of Road	Local	Urban		100	200	7	Hot Mix Asphalt	95	8	10
46545	Whitetail Court	Fawn Brook Drive	North End of Road	Local	Rural		45	240	6	Hot Mix Asphalt	95	8	10
46712	Wilmer Road	Perth Road 10	Perth Road Crescent	Local	Urban		428	50	7	Hot Mix Asphalt	95	8	10
42108	Fawn Brook Drive	0.40km North of Spooner Road	Whitetail Court	Local	Rural		160	260	6	Hot Mix Asphalt	94	8.5	9.8
56060	Rutledge Road	Loughborough Portland Road	0.13km West of Sydenham Church Street	Minor Arterial	Rural	3	6513	1400	7	Hot Mix Asphalt	94		9.8
46645	William Street	Rutledge Road	Church Street (Harrowsmith)	Local	Urban		100	200	7	Hot Mix Asphalt	93		9.8
58750	Wilton Road 18	0.37km West of Road 38	0.12km West of Road 38	Major Arterial	Urban		3014	250	8	Hot Mix Asphalt	93		9.8
40315	Battersea Cross Street	Wellington Street	Battersea Road	Local	Urban		100	100	6	Hot Mix Asphalt	92		9.7
40345	Battersea Water Street	North End of Road	Battersea Road	Local	Urban		150	100	7	Hot Mix Asphalt	92		9.7
42445	George Street	Sydenham Mill Street	Wheatley Street	Major Arterial	Urban		2000	150	8	Hot Mix Asphalt	92		9.5
46495	Wellington Street	Battersea Road	United Street	Local	Urban		295	250	7	Hot Mix Asphalt	92	8	9.7
46710	Wilmer Road	0.05km West of Perth Road 10	Perth Road 10	Local	Urban		428	50	6	Hot Mix Asphalt	92	7.5	9.8
41788	Deer Creek Drive	0.4km North of Spooner Road	Whitetail Court	Local	Rural		110	560	6	Hot Mix Asphalt	91		9.6
44935	Ottawa Street	Railway Street	North End of Road	Local	Urban		100	100	6	Hot Mix Asphalt	91	8	9.6
46180	Sydenham William Street	Rutledge Road	Sydenham Mill Street	Collector	Urban		1200	500	8	Hot Mix Asphalt	91	8.5	9.4
46390	Walsh Road	Perth Road 10	0.15km East of Perth Road 10	Local	Rural		41	650	4	Hot Mix Asphalt	91		9.6
40180	Arena Boundary Road	2.15km East of Davey Road	Piccadilly Road	Local	Rural		237	450	6	Hot Mix Asphalt	90		9.5
51920	Bellrock Road	Bellrock Mill Street	Long Swamp Road	Minor Arterial	Rural		1552	2100	10	Hot Mix Asphalt	90		9.3
41200	Cemetery Road	Water Street	North End of Road	Local	Rural		49	50	5	Hot Mix Asphalt	90		9.8
41290	Church Street (Harrowsmith)	Notre Dame Street	Road 38	Local	Urban		100	100	10	Hot Mix Asphalt	90		9.5
41680	Davey Drive	South End of Road	Maple Drive	Local	Rural		100	450	7	Hot Mix Asphalt	90		9.6
44710	Notre Dame Street	Colebrook Road	Church Street (Harrowsmith)	Local	Urban		516	350	7	Hot Mix Asphalt	90		9.5
46135	Sydenham Cross Street	Sydenham Mill Street	Wheatley Street	Local	Urban		200	150	6	Hot Mix Asphalt	90		9.5
40060	Amelia Street	Brewery Street	William Street	Local	Urban		200	200	8	Hot Mix Asphalt	89		9.3
40525	Boyce Road	0.7km West of Road 38	Road 38	Local	Rural		585	680	6	Hot Mix Asphalt	89	8	9.4
43645	Lakeview Drive	Salmon Drive	Pine Ridge Road	Local	Rural		49	150	6	Hot Mix Asphalt	89	7	9.7
44140	Maria Street	Notre Dame Street	Road 38	Local	Urban		100	100	8	Hot Mix Asphalt	89		9.4
54790	Perth Road 10	McComish Lane	0.85km North of McComish Lane	Minor Arterial	Rural		1800	400	7	Hot Mix Asphalt	89		9.4
54460	Perth Road 10	9.60km North of Perth Road Crescent	Roushorn Road	Minor Arterial	Rural		1910	500	7	Hot Mix Asphalt	89		9.3
44995	Perth Road Crescent	Perth Road 10	Perth Road 10	Local	Urban		249	600	7	Hot Mix Asphalt	89		9.3
45070	Piccadilly Road	Road 38	Arena Boundary Road	Local	Rural		250	150	6	Hot Mix Asphalt	89		9.3
45265	Railton Road	Sydenham Road	0.05km East of Sydenham Road	Collector	Rural			50	6	Hot Mix Asphalt			9.5
56405	Rutledge Road	Storm Haven Lane	2.20km East of Sydenham Road		Rural		4783	2750	0 a	Hot Mix Asphalt	89		9.3
56175	Rutledge Road	0.13km West of Sydenham Church Street	Wheatley Street	Major Arterial			6513	550	10	Hot Mix Asphalt	89		9.4
	Sydenham Road	Horning Road	2.00km North of Horning Road	Minor Arterial			5638	2000	a	Hot Mix Asphalt	89		9.2
58775	Wilton Road 18	0.12km West of Road 38	Road 38				3014	120	11	Hot Mix Asphalt	89		9.4
50250	Battersea Road	Sunbury Road	Larry York Road				3 2911	5200	7	Hot Mix Asphalt	88		9.2
41800	Deer Run Way	Fox Ridge Trail	Bedford Road	Local	Rural		227	450	6	Hot Mix Asphalt	88		9.4
54565	Perth Road 10	Roushorn Road	Clear Lake Road		Rural		1910	500	7	Hot Mix Asphalt	88		9.2
54680	Perth Road 10	Clear Lake Road	McComish Lane				1800	2100	10	Hot Mix Asphalt	88		9.2
46120	Sydenham Church Street	William Street	Portland Avenue	Local	Rural		286	400	6	Hot Mix Asphalt	88		9.2
46165	Sydenham Walker Road	Rock Quarry Lane	Sydenham Church Street	Local	Rural		441	400	6	Hot Mix Asphalt	88		9.2
		·					49		2				9.3
40465 42460	Bellrock Pepper Street George Street	Bellrock Road Wheatley Street	First Lake Road Portland Avenue	Local Major Arterial	Rural Urban		2000	100 200	0	Hot Mix Asphalt Hot Mix Asphalt	87 87		9.3
42460	Holleford Road	Road 38	0.15km East of Road 38	Local	Urban		872	150	β	Hot Mix Asphalt	87		9.1
42970 45730	Sarah Street	Water Street	Battersea Road	Local	Rural		150	200	7	Hot Mix Asphalt	87		9.1
		1.2km North of Freeman Road			Rural			300	0				
51230	Bedford Road		1.5km North of Freeman Road				883		0	Hot Mix Asphalt	86		9.2
51000	Bedford Road	Portland Avenue	Alton Road	Major Arterial	Urban		1472	1000	0	Hot Mix Asphalt	86		9.2
42105	Fawn Brook Drive	Spooner Road	0.40km North of Spooner Road	Local	Rural		160	400	0	Hot Mix Asphalt	86		8.9
42295	Fox Ridge Trail	West End of Road	East End of Road	Local	Rural		100	600	U	Hot Mix Asphalt	86		9.2
43855	Leveque Road	Bellrock Mill Street	0.10km North of Bellrock Mill Street	Local	Rural		45	100	14	Hot Mix Asphalt	86		9.2
44320	McMahon Drive	Verona Sand Road	Bank Street	Local	Rural		100	250	Jο	Hot Mix Asphalt	86	7.5	9.2

Section Poad Name				(Hot Mix Aspi	,									
Earlies Princess Road		Road Name	Start	End			Maintenance	AADT	Length	Width	Surface Type	Pavement Condition Index (PCI)	RCR	DMI
Series Princess Read	725	Notre Dame Street	Church Street (Harrowsmith)	0.35km South of Centennial Park Road	Local	Urban	5	100	350	8	Hot Mix Asphalt	86	7.5	9.2
59356 Perth Road 10 3,00km North of Perth Road Crascent 4,10km North of Perth Road Crascent Minor Arterial Rural 6,49 100 5 Hot Mix Apphalt A8252 Samon Drive Lakeview Drive East End of Food Coal Rural 6,49 100 5 Hot Mix Apphalt A8252 Goodstin Street Pertry Street Pertry Street Main Street Local Rural 6,49 100 4 Hot Mix Apphalt Rural 6,40 100 4 Hot Mix Apphalt Rural 6,40 Hot Mix Apphalt Rural Rural 6,40 Hot Mix Apphalt Rural Rural 6,40 Hot Mix Apphalt Rural Rural Rural 6,40 Hot Mix Apphalt Rural Rura										1-		86	8	9
										7		85	7.5	9.1
		I .								5		85	7	9.3
		1			Local					4		84	7.5	9
Ferth Road 1 0 0.85km North of McComish Lane 6.00km North of McComish Lane 3.1764 5150 7 Hot Mix Asphalt 6725 Wilson Road 18 0.65km West of Road 38 0.95km West of Road 38 0					Major Arterial					7		84	7.5	9
East End of Road Coal Rural G.49 100 7 Hot Mix Asphalt										7		84	8	8.8
59415 Harrowsmith Road 0.45km East of Road 38 Loughborough Portland Road Minor Arterial Rural 3 5442 2000 10 Hot Mix Asphalt 57555 Sydenham Road 1.45km North of Keeley Road Ruledge Road Minor Arterial Rural 2 4643 350 9 Hot Mix Asphalt 57555 Sydenham Road 1.45km North of Keeley Road Ruledge Road Minor Arterial Rural 3 2077 3750 10 Hot Mix Asphalt Rural 3 2077 3750 10 Hot Mix Asphalt 40435 Bellrock Mill Street Bellrock Road First Lake Road Local Urban 6,190 450 5 Hot Mix Asphalt 40435 Bellrock Mill Street Bellrock Road South End of Road Local Urban 6,40 350 6 Hot Mix Asphalt 42710 Grey Owl Road Oak Blidfe Road South End of Road Local Rural 6,40 350 6 Hot Mix Asphalt 40431 A14511 Portland Avenue Sydenham Church Street George Street Local Rural 6,40 350 6 Hot Mix Asphalt 58715 Road 38 Desert Lake Road 0.80km North of Snider Road Minor Arterial Rural 2,3746 3100 8 Hot Mix Asphalt 45805 Bellrock Road West End of Road Bellrock Mill Street Migor Arterial Urban 3,922 3350 7 Hot Mix Asphalt 45805 Pine Ridge Road 8 0.80km North of Snider Road Local Urban 5,242 450 5 Hot Mix Asphalt 45805 Pine Ridge Road 8 0.80km North of Snider Road Local Urban 5,242 450 5 Hot Mix Asphalt 45800 Pine Ridge Road Road 38 East End of Road Local Urban 5,242 450 5 Hot Mix Asphalt 45800 Pine Ridge Road Road 38 Local Urban 5,242 450 5 Hot Mix Asphalt 45800 Pine Ridge Road Road 38 Local Urban 5,242 450 5 Hot Mix Asphalt 45800 Pine Ridge Road Road 38 Local Urban 5,242 450 5 Hot Mix Asphalt 45800 Pine Ridge Road Road 38 Local Urban 5,242 450 5 Hot Mix Asphalt 45800 Pine Ridge Road Road 38 Local Urban 5,242 450 5 Hot Mix Asphalt 45800 Pine Ridge Road Road 38 Local Urban 5,771 Road 39 Pine R	725	Wilton Road 18	0.65km West of Road 38	0.37km West of Road 38	Major Arterial	Urban	3	3014	280	12	Hot Mix Asphalt	84	8	8.8
Face-paid Rutledge Road Wheatley Street Storm Haven Lane Major Arterial Urban 3 (6513 1100 10 Hot Mix Asphalt 58820 Yarker Road 1.45km North of Keeley Road Rutledge Road Minor Arterial Rural 2 (4643 330 9 Hot Mix Asphalt 40435 Bellitock Mill Street Bellitock Road Wilton Road 18 Minor Arterial Rural 3 (2027 3750 10 Hot Mix Asphalt 40435 Bellitock Mill Street Bellitock Mill Street Bellitock Mill Street Bellitock Mill Street Bellitock Road Cemetry Road Local Urban 6 (49 450 6 Hot Mix Asphalt 41140 Carton Drive Road 38 Cemetry Road Local Urban 6 (49 450 6 Hot Mix Asphalt 421710 Grey Owl Road Oak Bliffs Road South End of Road Local Rural 5 (249 700 7 Hot Mix Asphalt 45115 Portland Avenue Sydenham Church Street George Street Local Rural 5 (249 700 7 Hot Mix Asphalt 45116 Portland Avenue Sydenham Church Street George Street Local Rural 5 (249 700 7 Hot Mix Asphalt 45160 Bellitock Road West End of Road Bellitock Mill Street Major Arterial Urban 3 (2027 3766 3100 8 Hot Mix Asphalt 45160 Bellitock Road West End of Road Bellitock Mill Street Major Arterial Urban 3 (2027 3766 3100 8 Hot Mix Asphalt 45085 Pine Ridge Road Road 38 Gast End of Road Local Urban 5 (242 450 5 Hot Mix Asphalt 45085 Pine Ridge Road Road 38 George Street Major Arterial Urban 4 (400 400 9 Hot Mix Asphalt 45700 Verona Sand Road McMahon Drive Road 38 Local Urban 4 (675 250 7 Hot Mix Asphalt 44001 400 9 Hot Mix Asphalt 44001 400 9 Hot Mix Asphalt 44001 400 400 400 400 400 400 400 400 400 400 400 400 400 400 400 400 400 400 400 400 400 400 400 400 400 400 400 400 400 400 400 400 400 400 400 400 400 400 400 400 400 400 400 400 400 400 400 400 400 400 400 400 400 40	430	Genge Street	Road 38	East End of Road	Local	Rural	6	3 49	100	7	Hot Mix Asphalt	83	7.5	8.9
S755 Sydenham Road	1 15	Harrowsmith Road	0.45km East of Road 38	Loughborough Portland Road	Minor Arterial	Rural	3	3442	3200	10	Hot Mix Asphalt	83	8	8.7
58820 Yarker Road 4 Camden Portland Boundary Road Willion Road 18 Minor Arterial Rural 3 2027 3750 10 Hoft Mix Asphalt 40435 Belirock Mill Street Belirock Road Local Urban 6 100 250 5 Hoft Mix Asphalt 41140 Carlton Drive Road 38 Cemetery Road Local Urban 6 49 450 6 Hoft Mix Asphalt 421710 Grey Owl Road Oak Bluffs Road South End of Road Local Urban 6 49 450 6 Hoft Mix Asphalt 45115 Portland Avenue Sydenham Church Street George Street Local Rural 5 249 700 7 Hoft Mix Asphalt 45115 Portland Avenue Sydenham Church Street George Street Local Rural 5 249 700 7 Hoft Mix Asphalt 15715 Road 38 Desert Lake Road 0 80km North of Snider Road Minor Arterial Urban 3 220 3350 7 Hoft Mix Asphalt 1400 4508 Pine Ridge Road West End of Road Belirock Mill Street Major Arterial Urban 5 242 450 5 Hoft Mix Asphalt 1400 4508 Pine Ridge Road Road 38 East End of Road Local Urban 5 242 450 5 Hoft Mix Asphalt 1400 4508 Pine Ridge Road Road 38 Discover Mill Street Major Arterial Urban 5 242 450 5 Hoft Mix Asphalt 1400 4500 Pine Ridge Road Road 38 Discover Mill Street Major Arterial Urban 4 400 400 9 Hoft Mix Asphalt 1400 400 400 400 9 Hoft Mix	290	Rutledge Road	Wheatley Street	Storm Haven Lane	Major Arterial	Urban	3	6513	1100	10	Hot Mix Asphalt	83	8	8.7
Edellock Road Edellock Road Edellock Road Edellock Road Local Urban 6,100 250 5 Hot Mix Apphalt	555	Sydenham Road	1.45km North of Keeley Road	Rutledge Road	Minor Arterial	Rural	2	4643	350	9	Hot Mix Asphalt	83	8	8.7
Gartion Drive Road 38 Cemetery, Road Local Urban 6,49 450 6 Holf Mix Asphalt	320	Yarker Road 4	Camden Portland Boundary Road	Wilton Road 18	Minor Arterial	Rural	3	3 2027	3750	10	Hot Mix Asphalt	83		8.5
42710 Grey Owl Road Oak Bliffs Road South End of Road Local Rural 6 40 350 6 Hot Mix Asphalt 45115 Protated Avenue Sydenham Church Street George Street Local 45116 Protated Avenue Sydenham Church Street George Street Local 45116 Rural 5 249 70 6 Hot Mix Asphalt 45117 Road 38 Desert Lake Road 0.80km North of Snider Road Minor Arterial Rural 2 3746 3100 9 Hot Mix Asphalt 45105 Bellrock Road West End of Road Bellrock Mill Street Major Arterial Urban 6 242 450 5 Hot Mix Asphalt 45085 Pine Ridge Road Road 38 Bast End of Road Local Urban 6 242 450 5 Hot Mix Asphalt 45085 Pine Ridge Road 0.80km North of Snider Road Piccadility Road Minor Arterial Rural 2 3496 750 7 Hot Mix Asphalt 45700 Verona Sand Road Moment More Mix Asphalt More Arterial Urban 4 400 400 9 Hot Mix Asphalt 45700 Verona Sand Road Moment More Mix Asphalt More Arterial Urban 4 676 250 7 Hot Mix Asphalt 46116 Bradshaw Road Road 38 Bob's Lake Road Local Urban 4 676 250 7 Hot Mix Asphalt 46110 Cance Lake Road 3 0.80km North of Westport Road Local Urban 4 191 350 6 Hot Mix Asphalt 46110 Cance Lake Road 3 0.80km South of Westport Road Local Urban 4 191 350 6 Hot Mix Asphalt 46126 Major Atterial Wirban 4 191 350 6 Hot Mix Asphalt 46136 Major Atterial Wirban 4 191 350 6 Hot Mix Asphalt 46136 Major Atterial Wirban 4 191 350 6 Hot Mix Asphalt 46136 Major Atterial Wirban 4 191 350 6 Hot Mix Asphalt 46136 Major Atterial Wirban 4 191 350 6 Hot Mix Asphalt 46136 Major Atterial Wirban 4 191 350 6 Hot Mix Asphalt 46136 Major Atterial Wirban 4 191 350 6 Hot Mix Asphalt 46137 Wirban 4 191 350 6 Hot Mix Asphalt 46138 Wirban 4 191 350 6 Hot Mix Asphalt 46139 Wirban 4 191 300 7					Local		5	100		5		82	7.5	8.7
A5115					Local					6		82	7	8.9
		Grey Owl Road			Local					6		82	7	9
Sellrock Road West End of Road Bellrock Mill Street Major Arterial Urban 3,920 3350 7 Hot Mix Asphalt 45085 Prine Ridge Road Road 38 East End of Road Local Urban 5,242 450 5 Hot Mix Asphalt 55830 Road 38 0,80km North of Snider Road Piccadilly Road Minor Arterial Rural 2,3496 750 7 Hot Mix Asphalt Road Road 38 Local Urban 4,400 400 9 Hot Mix Asphalt 4,000 4,000 9 Hot Mix Asphalt 4			·							7		82		8.7
Fine Ridge Road Road 38 Road 3					Minor Arterial					8		82	7.5	8.7
Fost										7		81	8	8.5
F2710 Sydenham Mill Street Rutledge Road George Street Major Arterial Urban 4 400 400 9 Hot Mix Asphalt 45700 Verona Sand Road McMahon Drive Road 38 Local Urban 4 675 250 7 Hot Mix Asphalt 40615 Bradshaw Road Road 38 Bob's Lake Road Local Rural 4 393 900 7 Hot Mix Asphalt 4110 Canoe Lake Road 3.0km South of Westport Road 3.4km South of Westport Road Local Rural 4 191 350 6 Hot Mix Asphalt 43495 Kingston Road Road 38 Harrowenith Road Local Urban 5 771 300 7 Hot Mix Asphalt 44065 Main Street Bellrock Road Bellrock Mill Street Local Urban 5 771 300 7 Hot Mix Asphalt 44755 Oak Bluffs Road South End of Road Bellrock Mill Street Local Urban 5 100 450 4 Hot Mix Asphalt 44780 Percy Street Bellrock Road Bellrock Mill Street Local Rural 4 63 3050 6 Hot Mix Asphalt 44880 Percy Street Bellrock Road Bellrock Mill Street Local Rural 4 63 3050 6 Hot Mix Asphalt 44980 Percy Street Bellrock Road Bellrock Mill Street Local Rural 5 100 250 3 Hot Mix Asphalt 44980 Percy Street Bellrock Road Bellrock Mill Street Local Rural 3 1910 5500 7 Hot Mix Asphalt 44980 Percy Street Bellrock Road Minor Arterial Rural 3 1910 5500 7 Hot Mix Asphalt 44980 Perth Road 10 4 10km North of Perth Road Crescent Minor Arterial Rural 3 1910 5500 7 Hot Mix Asphalt 44980 Perth Road 10 Spooner Road Moreland Dixon Road Minor Arterial Rural 3 4239 5300 7 Hot Mix Asphalt 44910 Point Road Wheatley Street East End of Road Local Urban 5 100 250 10 Hot Mix Asphalt 44910 Point Road Wheatley Street East End of Road Local Urban 5 100 250 10 Hot Mix Asphalt 44910 North Shore Crescent Rural 4 4493 5 5 9 Hot Mix Asphalt 44925 Orser Road 1 2 2 2 3 4 3 3 3 3 3 3 3 3										5		81	7	8.8
										7		81	8	8.5
Borls Lake Road										9		81	7	8.8
Att Att		I .								7		81	<u> 7</u>	8.8
43495 Kingston Road Road 38 Harrowsmith Road Local Urban 5 771 300 7 Hot Mix Asphalt 44065 Main Street Bellrock Road Bellrock Mill Street Local Urban 5 100 450 4 Hot Mix Asphalt 44755 Oak Bluffs Road South End of Road Alf Patterson Road Local Rural 4 63 3050 6 Hot Mix Asphalt 44980 Percy Street Bellrock Road Bellrock Mill Street Local Rural 5 100 250 3 Hot Mix Asphalt 44980 Perth Road 10 4.10km North of Perth Road Crescent 9.60km North of Perth Road Crescent Minor Arterial Rural 3 1910 5500 7 Hot Mix Asphalt 5450 Wilton Road 18 3.6km West of Yarker Road 4 Yarker Road 4 Yarker Road 4 Minor Arterial Rural 3 1661 3600 7 Hot Mix Asphalt 53645 Perth Road 10 Spooner Road Moreland Dixon Road Minor Arterial Rural 2 7842 5400 9 Hot Mix Asphalt 53990 Perth Road 10 North Shore Crescent Perth Road Crescent Minor Arterial Rural 3 4239 5300 7 Hot Mix Asphalt 53990 Perth Road 10 North Shore Crescent Perth Road Crescent Minor Arterial Rural 3 4239 5300 7 Hot Mix Asphalt 5400 Point Road Wheatley Street East End of Road Local Urban 5 100 250 10 Hot Mix Asphalt 54330 Verona Street Verona Sand Road North End of Road Local Urban 5 358 900 6 Hot Mix Asphalt 55945 Road 38 Bradshaw Road 3.30km North of Bradshaw Road Minor Arterial Rural 3 1945 3300 6 Hot Mix Asphalt 546540 Wheatley Street Rutedge Road George Street Local Urban 5 350 6 Hot Mix Asphalt 54095 Maple Drive Road 38 East End of Road Local Rural 4 982 100 6 Hot Mix Asphalt 54095 Maple Drive Road 38 Revell Road Local Rural 4 982 100 6 Hot Mix Asphalt 54095 Alexandrock Road 38 Revell Road Local Rural 4 393 1250 7 Hot Mix Asphalt 54095 Road 38 Revell Road Local Rural 4 393 1250 7 Hot Mix Asphalt 54095 Road 38		I .								7		80	<u> 7</u>	8.7
Main Street Bellrock Road Bellrock Mill Street Local Urban 5 100 450 4 Hot Mix Asphalt										6		80	7.5	8.5
A4755 Oak Bluffs Road South End of Road Alf Patterson Road Local Rural 4 63 3050 6 Hot Mix Asphalt		-								7		80	7.5	8.5
Hot Mix Asphalt Selrock Road Bellrock Mill Street Local Rural 5 100 250 3 Hot Mix Asphalt S4450 Perth Road 10 4.10km North of Perth Road Crescent 9.60km North of Perth Road Crescent Minor Arterial Rural 3 1910 5500 7 Hot Mix Asphalt S5859 Wilton Road 18 3.6km West of Yarker Road 4 Yarker Road 4 Minor Arterial Rural 3 1661 3600 7 Hot Mix Asphalt S3645 Perth Road 10 Spooner Road Moreland Dixon Road Minor Arterial Rural 2 7842 5400 9 Hot Mix Asphalt S3990 Perth Road 10 North Shore Crescent Perth Road Crescent Minor Arterial Rural 3 4239 5300 7 Hot Mix Asphalt S4100 Point Road Wheatley Street East End of Road Local Urban 5 100 250 10 Hot Mix Asphalt S7440 Sydenham Road Orser Road North End of Road Local Urban 5 100 250 9 Hot Mix Asphalt S7440 Sydenham Road Orser Road North End of Road Local Urban 5 358 900 6 Hot Mix Asphalt S995 Road 38 Bradshaw Road S130km North of Bradshaw Road Minor Arterial Rural 3 1945 3300 6 Hot Mix Asphalt Hot Mix Asphalt S995 Road 38 Bradshaw Road George Street Local Urban 5 400 550 8 Hot Mix Asphalt H										4		80		8.5
Second Perth Road 10												80		8.5
58590 Wilton Road 18 3.6km West of Yarker Road 4 Yarker Road 4 Minor Arterial Rural Rural 3 1661 3600 7 Hot Mix Asphalt 53645 Perth Road 10 Spooner Road Moreland Dixon Road Minor Arterial Rural 2 7842 5400 9 Hot Mix Asphalt 53990 Perth Road 10 North Shore Crescent Perth Road Crescent Minor Arterial Rural 3 4239 5300 7 Hot Mix Asphalt 45100 Point Road Wheatley Street East End of Road Local Urban 5 100 250 10 Hot Mix Asphalt 46330 Verona Street Street Street Local Urban 5 358										3		80	7.5	8.5
53645 Perth Road 10 Spooner Road Moreland Dixon Road Minor Arterial Rural 2 7842 5400 9 Hot Mix Asphalt 53990 Perth Road 10 North Shore Crescent Perth Road Crescent Minor Arterial Rural 3 4239 5300 7 Hot Mix Asphalt 45100 Point Road Wheatley Street East End of Road Local Urban 5 100 250 10 Hot Mix Asphalt 57440 Sydenham Road Orser Road 1.45km North of Keeley Road Minor Arterial Rural 2 4643 5250 9 Hot Mix Asphalt 46330 Verona Street Verona Sand Road North End of Road Local Urban 5 358 900 6 Hot Mix Asphalt 5945 Road 38 Bradshaw Road 3.30km North of Bradshaw Road Minor Arterial Rural 3 1945 3300 6 Hot Mix Asphalt 46540 Wheatley Street Rutledge Road George Street Local Urban 5 400 50 8 Hot Mix Asphalt										7		80	8	8.3
53990 Perth Road 10 North Shore Crescent Perth Road Crescent Minor Arterial Rural 3 4239 5300 7 Hot Mix Asphalt 45100 Point Road Wheatley Street East End of Road Local Urban 5 100 250 10 Hot Mix Asphalt 57440 Sydenham Road Orser Road 1.45km North of Keeley Road Minor Arterial Rural 2 4643 5250 9 Hot Mix Asphalt 46330 Verona Street Verona Sand Road North End of Road Local Urban 5 358 900 6 Hot Mix Asphalt 5945 Road 38 Bradshaw Road 3.30km North of Bradshaw Road Minor Arterial Rural 3 1945 3300 6 Hot Mix Asphalt 46540 Wheatley Street Rutledge Road George Street Local Urban 5 400 550 8 Hot Mix Asphalt 44095 Maple Drive Road 38 East End of Road Local Rural 5 400 6 Hot Mix Asphalt 40285 Bank Stre										1		80 79	8	8.3 8.2
Fig. Foint Road Foint Roa										9		78		8.3
57440Sydenham RoadOrser Road1.45km North of Keeley RoadMinor ArterialRural2 464352509Hot Mix Asphalt46330Verona StreetVerona Sand RoadNorth End of RoadLocalUrban5 3589006Hot Mix Asphalt55945Road 38Bradshaw Road3.30km North of Bradshaw RoadMinor ArterialRural3 194533006Hot Mix Asphalt46540Wheatley StreetRutledge RoadGeorge StreetLocalUrban5 4005508Hot Mix Asphalt44095Maple DriveRoad 38East End of RoadLocalRural5 4115506Hot Mix Asphalt44925Orser Road1.20km East of Stage Coach RoadSydenham RoadLocalRural4 9821006Hot Mix Asphalt40285Bank StreetRoad 38Revell RoadLocalUrban5 1004006Hot Mix Asphalt40630Bradshaw RoadBob's Lake RoadSteele RoadLocalRural4 39312507Hot Mix Asphalt										10		78		8.3
46330 Verona Street Verona Sand Road North End of Road Local Urban 5 358 900 6 Hot Mix Asphalt 55945 Road 38 Bradshaw Road 3.30km North of Bradshaw Road Minor Arterial Rural 3 1945 3300 6 Hot Mix Asphalt 46540 Wheatley Street Rutledge Road George Street Local Urban 5 400 550 8 Hot Mix Asphalt 44095 Maple Drive Road 38 East End of Road Local Rural 5 411 550 6 Hot Mix Asphalt 44925 Orser Road 1.20km East of Stage Coach Road Sydenham Road Local Rural 4 982 100 6 Hot Mix Asphalt 40285 Bank Street Road 38 Revell Road Local Urban 5 100 400 6 Hot Mix Asphalt 40630 Bradshaw Road Bob's Lake Road Steele Road Local Rural 4 393 1250 7 Hot Mix Asphalt						.						78		8.1
55945 Road 38 Bradshaw Road 3.30km North of Bradshaw Road Minor Arterial Rural 3 1945 3300 6 Hot Mix Asphalt 46540 Wheatley Street Rutledge Road George Street Local Urban 5 400 550 8 Hot Mix Asphalt 44095 Maple Drive Road 38 East End of Road Local Rural 5 411 550 6 Hot Mix Asphalt 44925 Orser Road 1.20km East of Stage Coach Road Sydenham Road Local Rural 4 982 100 6 Hot Mix Asphalt 40285 Bank Street Road 38 Revell Road Local Urban 5 100 400 6 Hot Mix Asphalt 40630 Bradshaw Road Bob's Lake Road Steele Road Local Rural 4 393 1250 7 Hot Mix Asphalt						+						78		8.3
46540Wheatley StreetRutledge RoadGeorge StreetLocalUrban5 4005508Hot Mix Asphalt44095Maple DriveRoad 38East End of RoadLocalRural5 4115506Hot Mix Asphalt44925Orser Road1.20km East of Stage Coach RoadSydenham RoadLocalRural4 9821006Hot Mix Asphalt40285Bank StreetRoad 38Revell RoadLocalUrban5 1004006Hot Mix Asphalt40630Bradshaw RoadBob's Lake RoadSteele RoadLocalRural4 39312507Hot Mix Asphalt										6		77	7.5	8.4
44095 Maple Drive Road 38 East End of Road Local Rural 5 411 550 6 Hot Mix Asphalt 44925 Orser Road 1.20km East of Stage Coach Road Sydenham Road Local Rural 4 982 100 6 Hot Mix Asphalt 40285 Bank Street Road 38 Revell Road Local Urban 5 100 400 6 Hot Mix Asphalt 40630 Bradshaw Road Bob's Lake Road Steele Road Local Rural 4 393 1250 7 Hot Mix Asphalt		1			+					8		76	7	8.3
44925 Orser Road 1.20km East of Stage Coach Road Sydenham Road Local Rural 4 982 100 6 Hot Mix Asphalt 40285 Bank Street Road 38 Revell Road Local Urban 5 100 400 6 Hot Mix Asphalt 40630 Bradshaw Road Bob's Lake Road Steele Road Local Rural 4 393 1250 7 Hot Mix Asphalt		·								6		75	7.5	8
40285 Bank Street Road 38 Revell Road Local Urban 5 100 400 6 Hot Mix Asphalt 40630 Bradshaw Road Bob's Lake Road Steele Road Local Rural 4 393 1250 7 Hot Mix Asphalt										6		75	7.5	8.2
40630 Bradshaw Road Bob's Lake Road Steele Road Local Rural 4 393 1250 7 Hot Mix Asphalt		I .	Ü	•						6		74		8.3
		1								7		74		7.9
										6		74		8.1
43765 Latimer Road Perth Road 10 Round Lake Road Local Urban 5 1048 450 6 Hot Mix Asphalt										6		74		7.9
54105 Perth Road 10 Perth Road Crescent 1.40km North of Perth Road Crescent Minor Arterial Rural 3 2739 1400 10 Hot Mix Asphalt						 				10		74		7.8
54220 Perth Road 10 1.40km North of Perth Road Crescent 3.90km North of Perth Road Crescent Minor Arterial Rural 3 1910 2500 7 Hot Mix Asphalt										7		74	7	8.1
46465 Water Street Road 38 East End of Road Local Urban 6 49 150 7 Hot Mix Asphalt										7		74	7	8.1
58130 Westport Road 1.10km East of Lee Road 0.76km West of Bresee Road Minor Arterial Rural 4 371 1300 9 Hot Mix Asphalt										9		74	7	8.1
41965 Division Street Perth Road 10 Latimer Road Local Rural 5 200 300 6 Hot Mix Asphalt		·								-		73	7	7.9
42280 Four Seasons Drive Holmes Road North End of Road Local Rural 5 446 1350 6 Hot Mix Asphalt										6		73	7.5	7.7
53530 Moreland Dixon Road Perth Road 10 Battersea Road Minor Arterial Rural 3 1937 4150 7 Hot Mix Asphalt			<u> </u>		<u> </u>					7		72	7.5	7.6
53760 Perth Road 10 Moreland Dixon Road 0.70km North of Moreland Dixon Road Major Arterial Urban 2 6594 700 8 Hot Mix Asphalt										8		72	7	7.8
50375 Battersea Road Larry York Road Sarah Street Major Arterial Urban 3 878 2050 7 Hot Mix Asphalt										7		69	6	8
41455 Colebrook Road 5.30km East of Camden Portland Boundary Road Road 38 Local Rural 4 1563 1100 7 Hot Mix Asphalt										7		69	7	7.5
43750 Latimer Road 1.70km West of Perth Road 10 Perth Road 10 Local Rural 4 523 1700 6 Hot Mix Asphalt										6	<u> </u>	69	6	8.1

September 2022 Township of South Fontenac 2022 Road Needs Study (Hot Mix Asphalt Roads)

			(Hot MIX As	phalt Roads)									
Section ID	Road Name	Start	End	Functional Class	Roadside Environment	Minimum Maintenance Standard	AADT	Section Length (m)	Surface Width (m)	Surface Type	Pavement Condition Index (PCI)	RCR	DMI
40915	Burridge Road	Westport Road	Green Bay Road	Local	Rural	4	320	1700	6	Hot Mix Asphalt	68	7	7.4
55150	Road 38	Wilton Road 18	Harrowsmith Road	Major Arterial	Urban	2	9180	80	12	Hot Mix Asphalt	68	7	7.4
55025	Road 38	0.50km South of Kingston Road	Kingston Road	Major Arterial	Urban	2	7709	500	10	Hot Mix Asphalt	68	7	7.4
55485	Road 38	Verona Sand Road	Pine Ridge Road	Major Arterial	Urban	2	6305	1200	8	Hot Mix Asphalt	68	6.5	7.6
55140	Road 38	Kingston Road	Wilton Road 18	Major Arterial	Urban	2	9180	160	8	Hot Mix Asphalt	68	7	7.4
52035	Bellrock Road	Long Swamp Road	Cross Road	Minor Arterial	Rural	3	1552	3200	7	Hot Mix Asphalt	65	6.5	7.3
42850	Hinchinbrooke Road	Road 38	0.20km North of Road 38	Local	Rural	5	602	600	7	Hot Mix Asphalt	65	7	7.1
55600	Road 38	Pine Ridge Road	Desert Lake Road	Major Arterial	Urban	2	5436	500	8	Hot Mix Asphalt	65	7	7.1
50500	Battersea Road	0.10km North of Sarah Street	Burnt Hills Road	Minor Arterial	Rural	3	878	2300	6	Hot Mix Asphalt	64	7	6.9
53875	Perth Road 10	0.70km North of Moreland Dixon Road	North Shore Crescent	Minor Arterial	Rural	2	5540	3100	7	Hot Mix Asphalt	64	7	6.9
58705	Wilton Road 18	Yarker Road 4	0.65km West of Road 38	Minor Arterial	Rural	3	2039	2700	7	Hot Mix Asphalt	64	7.5	6.7
41215	Centennial Park Road	Notre Dame Street	Road 38	Local	Rural	5	100	150	7	Hot Mix Asphalt	63	6.5	7.1
46000	Stage Coach Road	Campbell Road	Rutledge Road	Collector	Urban	4	1721	650	7	Hot Mix Asphalt	63	6.5	7.1
41020	Canoe Lake Road	0.8km North of Desert Lake Road	1.3km North of Desert Lake Road	Local	Rural	4	371	500	6	Hot Mix Asphalt	62	7	6.7
0	Robinson Rd	Wilton Road 18	Colebrook Road	Major Arterial	Urban	5	1563	120	8	Hot Mix Asphalt	62	6.5	36
55175	Road 38	Harrowsmith Road	0.56km North of Harrowsmith Road	Major Arterial	Urban	2	9180	560	12	Hot Mix Asphalt	61	6	7.2
54910	Road 38	Murton Road	0.50km South of Kingston Road	Minor Arterial	Rural	2	9205	5350	8	Hot Mix Asphalt	60	6	7
55370	Road 38	0.70km North of Hinchinbrooke Road	Verona Sand Road	Minor Arterial	Rural	2	8705	3900	8	Hot Mix Asphalt	60	7.5	6.3
55255	Road 38	0.56km North of Harrowsmith Road	0.70km North of Hinchinbrooke Road	Minor Arterial	Rural	2	7691	4750	8	Hot Mix Asphalt	58	6.5	6.5
44740	Notre Dame Street	0.35km South of Centennial Park Road	Park Street	Local	Rural	5	100	350	7	Hot Mix Asphalt	57	6	6.7
56520	Rutledge Road	2.20km East of Sydenham Road	Perth Road 10	Minor Arterial	Rural	3	2139	5850	7	Hot Mix Asphalt	55	6	6.5
58935	Yarker Road 4	Wilton Road 18	Road 38	Minor Arterial	Rural	3	1131	2050	7	Hot Mix Asphalt	55	6.5	6.2
52150	Bellrock Road	Cross Road	Road 38	Minor Arterial	Rural	3	2183	1300	7	Hot Mix Asphalt	53	6.5	6
45685	Verona Sand Road	0.70km East of Cross Road	McMahon Drive	Local	Rural	4	675	1250	7	Hot Mix Asphalt	51	6.5	5.8
50000	Battersea Road	4.30km South of Moreland Dixon Road	Moreland Dixon Road	Minor Arterial	Rural	3	3595	4300	7	Hot Mix Asphalt	46	6.5	5.2
	Sunbury Road	Battersea Road	0.60km West of Factory Road	Minor Arterial			1600	3400	7	Hot Mix Asphalt	46	6	5.5
	Walker Street	Verona Street	Road 38	Local	Urban		100	50	9	Hot Mix Asphalt	41	5	5.7

			(Surface 1	Treated Roads)								
Section ID	Road Name	Start	End	Functional Class	Roadside Environment	Minimum Maintenance AADT Standard		Surface Width (m)	Surface Type	Pavement Condition Index (PCI)	RCR	DN
12910	Hinchinbrooke Road	Moore Farm Lane	Desert Lake Road	Local	Rural	5 108	4400	6	Surface Treated	94	8.5	9.9
1650	Daley Road	0.60km North of Railton Road	North End of Road	Local	Rural	4 350	500	6	Surface Treated	93	8	10
2895	Hinchinbrooke Road	0.99km North of Trousdale Road	Moore Farm Lane	Local	Rural	5 477	1400	6	Surface Treated	93	8	10
4545	Murvale Road	Murton Road	Scanlan Road	Local	Rural	4 747	1550	6	Surface Treated	93	8	10
5565	Round Lake Road	2.20km East of Latimer Road	3.50km East of Latimer Road	Local	Urban	4 1141	1300	6	Surface Treated	93	8	10
4410	Milburn Road	1.80km South of Wellington Street	Wellington Street	Local	Rural	4 171	1800	6	Surface Treated	92	8	9.9
5235	Railton Road	Stage Coach Road	0.55km East of Stage Coach Road	Collector	Rural	4 639	550	6	Surface Treated	92	8	9.9
6765	Wurzl Crescent	Vienna Crescent	0.05km North of Vienna Crescent	Local	Rural	6 2	50	7	Surface Treated	92	8	9.9
5805	Short Street	Bank Street	North End of Road	Local	Rural	5 100	50	5	Surface Treated	91	7.5	9.9
1170	Carrying Place Road	1.0km South of Burnt Hills Road	Burnt Hills Road	Local	Rural	4 228	1050	6	Surface Treated	90	8	9.6
1515	Copper Kettle Drive	Lakefield Drive	Maple Crest Court	Local	Rural	5 49	400	6	Surface Treated	90	8	9.
1635	Daley Road	Railton Road	0.60km North of Railton Road	Local	Rural	4 350	600	6	Surface Treated	90	8	9.0
1785	Deer Creek Drive	Spooner Road	0.4km North of Spooner Road	Local	Rural	5 110	400	6	Surface Treated	90	8	9.0
2475	German Road	Long Swamp Road	0.20km South of Long Swamp Road	Local	Rural	4 294	200	5	Surface Treated	90	8	9.
4350	Meadow Ridge Road	Park Valley Road	East End of Road	Local	Rural	6 49	130	7	Surface Treated	90	8	9.
0967	Milburn Road	2.9km East of Battersea Road	0.45km East of Ormsbee Road	Local	Rural	4 651	1450	6	Surface Treated	90	8	9.
4560	Murvale Road	Scanlan Road	Amey Road	Local	Rural	4 533	1400	6	Surface Treated	90	8	9.
5025	Petworth Road	Garrison Court	River Road	Local	Rural	4 538	1250	7	Surface Treated	90	8	9.
5760	Scanlan Road	West End of Road	0.50km West of Murvale Road	Local	Rural	5 224	950	6	Surface Treated	90	7.5	9.
5775	Scanlan Road	0.50km West of Murvale Road	Murvale Road	Local	Rural	5 224	500	6	Surface Treated	90	7.5	9.
2610	Desert Lake Road	0.15km West of High Falls Road	0.15km East of High Falls Road	Minor Arterial	Rural	5 953	300	7	Surface Treated	89	8	9.
10720	Buck Bay Road	0.3km North of Westport Road	White Lake Road	Local	Rural	4 893	1700	6	Surface Treated	88	7.5	9.
5040	Petworth Road	River Road	Kerr Road	Local	Rural	4 440	3250	7	Surface Treated	88	8	9.
6480	Watson Road	Petworth Road	Boyce Road	Local	Rural	4 254	1400	6	Surface Treated	88	7.5	9.
0210	Ashwood Drive	Rutledge Road	North End of Road	Local	Rural	5 49	800	6	Surface Treated	87	8	9.
0750	Buck Bay Road	2.6 km North of White Lake Road	Bob's Lake Road	Local	Rural	4 245	3800	6	Surface Treated	87	8	9.
1155	Carrying Place Road	South End of Road	1.0km South of Burnt Hills Road	Local	Rural	4 297	4800	6	Surface Treated	87	8	9.
1950	Deyos Road	Desert Lake Road	Morey Lane	Local	Rural	4 211	1100	4	Surface Treated	87	8	9.
13135	Holmes Road	Latimer Road	Old Boy Road	Local	Rural	4 327	400	6	Surface Treated	87	8	9.
3480	Kingsmere Drive	Railton Road	North End of Road	Local	Rural	5 98	700	6	Surface Treated	87	8	9.
5220	Railton Road	Murvale Road	Stage Coach Road	Collector	Rural	4 422	1800	7	Surface Treated	87	8	9.
0300	Bank Street	Revell Road	Revell Road	Local	Rural	5 100	500	6	Surface Treated	86	8	9.
2145	First Lake Road	Bellrock Mill Street	0.70km North of Bellrock Mill Street	Local	Rural		700	5	Surface Treated	86	8.5	9.
10840	Burnt Hills Road	1.4km East of Battersea Road	1.8km East of Battersea Road	Local	Rural	4 556	400	6	Surface Treated	85		9.
0960	Campbell Road	0.5km West of Stage Coach Road	Stage Coach Road	Local	Rural	4 742	2000	6	Surface Treated	85	8	9.
0975	Campbell Road	Murvale Road	Stage Coach Road	Local	Rural	4 742	2000	6	Surface Treated	85	8	9.
2550	Gould Lake Road	Freeman Road	0.85km North of Freeman Road	Local	Rural	4 256	900	6	Surface Treated	85	8	9.
3810	Leland Road	Perth Road 10	0.30km East of Perth Road 10	Local	Rural	4 173	300	6	Surface Treated	85	7.5	9.
4395	Milburn Road	Ida Hill Road	2.00km West of Ida Hill Road	Local	Rural	4 681	2000	6	Surface Treated	85		9.
5505	Rosedale Road	Alton Road	Freeman Road	Local	Rural	4 622	1350	6	Surface Treated	85		9.
15745	Scanlan Court	Scanlan Road	North End of Road	Local	Rural	6 49	200	6	Surface Treated	85		9.
10075	Amey Road	West End of Road	Murvale Road	Local	Rural	4 186	950	4	Surface Treated	84	7.5	9.
10360	Bauder Road	Desert Lake Road	East End of Road	Local	Rural	4 211	1200	1	Surface Treated	84	18	9.
0495	Botting Road	Bedford Road	Sills Bay Road	Local	Rural	4 254	750	6	Surface Treated	84	8	9
0495	Camden Portland Boundary Road		Petworth Road	Local	Rural	4 519	2100	6	Surface Treated	84	8	9
1550	Country Woods Drive	Campbell Road	South End of Road		Rural	4 75	700	6		84	7.5	9.
1000	Country Woods Drive	Campueli Nuau	Journ Ella of Road	Local	ji xurar	4 /3	100	Įυ	Surface Treated	10 4	1.0	۱a

Local

Local

Local

Local

Local

Local

Local

Local

Local

Rural

Rural

Rural

Rural

Rural

Rural

Rural

Rural

Rural

42700

42880

44680

44685

43665

45430

45490

45715

45835

Greenfield Road

Norway Road

Norway Road

Norway Road

Rideau Road

Sands Road

Rockwood Place

Silverwood Drive

Hinchinbrooke Road

0.77km East of Perth Road 10

Draper Lake Road

Charlie Green Road

Draper Lake Road

Collins Drive

Holmes Road

Battersea Road

0.29km North of Trousdale Road

0.75km North of Burnt Hills Road

Duff Road

Charlie Green Road

McFadden Road

North End of Road

East End of Road

North End of Road

Moreland Dixon Road

Norway Road

0.99km North of Trousdale Road

4 544 5 477

4 266

4 266

6 10

4 181

5 209

4 406

4 594

830

700

100

350

150

100

200

950

2600

Surface Treated

84

9

9.1

9.3

9.1

9.1

9.3

9.1

7.5

7.5

Township of South Fontenac 2022 Road Needs Study (Surface Treated Roads)

			(Surface freat										
Section ID	Road Name	Start	End	Functional Class	Roadside Environment	Minimum Maintenance Standard	AADT	Section Length (m)		Surface Type	Pavement Condition Index (PCI)	RCR	DMI
45865	Snider Road	Arena Boundary Road	2.00km South of Arena Boundary Road	Local	Rural		470	2000	6	Surface Treated	84	7.5	9.1
46150	Sydenham Walker Road	Loughborough Portland Road	Rock Quarry Lane	Local	Rural		441	1000	6	Surface Treated	84	7.5	9.1
	Desert Lake Road	Bauder Drive	Deyos Road	Minor Arterial	Rural		300	2200		Surface Treated	83	7.5	9
43000	Holleford Road	Vanluven Road	Trousdale Road	Local	Rural	4	243	1350	6	Surface Treated	83	7	9.2
44080	Maple Crest Road	Lakefield Drive	0.80km East of Lakefield Drive	Local	Rural		96	800	6	Surface Treated	83	8	8.9
44110	Maple Hill Way	South End of Road	Hitchcock Drive	Local	Rural	6	3 49	300	6	Surface Treated	83	7.5	9
44845	Opinicon Road	Post Office Gate Lane	1.70km East of Post Office Gate Lane	Local	Rural	5	433	1700	6	Surface Treated	83	7.5	9
45055	Petworth Road	Kerr Road	Road 38	Local	Rural	4	729	3550	6	Surface Treated	83	7.5	9
45250	Railton Road	0.55km East of Stage Coach Road	Sydenham Road	Local	Rural	4	958	1200	7	Surface Treated	83	8	8.9
46555	White Lake Road	West End of Road	Buck Bay Road	Local	Rural		154	1100	7	Surface Treated	83	8	8.9
	Wilmer Road	Norway Road	0.05km West of Perth Road 10	Local	Rural		428		5	Surface Treated	83	7.5	9
40489	Bob's Lake Road	Green Bay Road	Bradshaw Road	Local	Rural		220			Surface Treated	82	8	8.8
41335	Clark Road	McConnell Road	East End of Road	Local	Rural		125	900	4	Surface Treated	82	7.5	8.9
41380	Cliffside Drive	Railton Road	North End of Road	Local	Rural		150	800	6	Surface Treated	82	8	8.8
43210	Horning Road	West End of Road	Sydenham Road	Local	Rural		245	1550	6	Surface Treated	82	8	8.8
44185	Masonville Road	North End of Road	Craig Road	Local	Rural		49	250	4	Surface Treated	82	7	9.1
	Mica Point Road	South End of Road	Badour Road	Local	Rural		49	450		Surface Treated	82	7.5	8.9
	Railton Road	0.05km East of Sydenham Road	Cliffside Drive	Collector	Rural		1451	2900	6	Surface Treated	82	8	8.8
45340	Randy Clark Road	West End of Road	Battersea Road	Local	Rural		201	2200	6	Surface Treated	82	7.5	8.9
45880	Snider Road	2.00km South of Arena Boundary Road	Road 38	Local	Rural		436	3000	6	Surface Treated	82	7.5	8.9
46075	Sumac Road	Sydenham Road	East End of Road	Local	Rural		264	1150	7	Surface Treated	82	7.5	8.9
40570	Bradford Road	Camden Portland Boundary Road	2.00km East of Camden Portland Boundary Roa	Local	Rural		136	500	6	Surface Treated	81	8	8.6
41245	Centreville Road	0.40km East of Devil Lake Road	0.80km East of Devil Lake Road	Local	Rural		226	400	6	Surface Treated	81	8	8.7
41365	Clearwater Road	Bedford Road	Botting Road	Local	Rural		101	500		Surface Treated	81	8	8.7
		Perth Road 10	0.77km East of Perth Road 10	Local	Rural		544	770		Surface Treated	81	7.5	8.8
43585	Lakefield Drive	South End of Road	Holmes Road	Local	Rural	4	643	600	6	Surface Treated	81	7.5	8.8
	· · · · · · · · · · · · · · · · · · ·	Battersea Road	Frontenac Road	Local	Rural		245	400	6	Surface Treated	81	7	9
	Park Valley Road	South End of Road	Keeley Road	Local	Rural		87	450	7	Surface Treated	81	7.5	8.8
45580	Round Lake Road	3.50km East of Latimer Road	4.10km East of Latimer Road	Local	Rural		800	600	6	Surface Treated	81	8	8.7
45820	Sills Bay Road	Botting Road	North End of Road	Local	Rural		75		6	Surface Treated	81	7	9
40045	Alton Road	Loughborough Portland Road	Bedford Road	Collector	Rural		536	3700	6	Surface Treated	80	8	8.5
40135		Second Lake Road	Snider Road	Local	Rural		237	800		Surface Treated	80	7.5	8.7
40585	Bradford Road	2.00km East of Camden Portland Boundary Ro	ad Wolfe Swamp Road	Collector	Rural		322		6	Surface Treated	80	8	8.5
40855	Burnt Hills Road	5.0km East of Battersea Road	0.61km West of Carrying Place Road	Local	Rural	4	556	1000	6	Surface Treated	80	7.5	8.7
41260	Charlie Green Road	Little Long Lake Road	Norway Road	Local	Rural		96			Surface Treated	80		8.7
	Desert Lake Road	1.90km West of Bedford Road	1.70km West of Bedford Road	Minor Arterial	Rural		260	200		Surface Treated	80	7.5	8.7
	Desert Lake Road	Deyos Road	Holleford Road	Minor Arterial	Rural		260	2800		Surface Treated	80	7.5	8.7
	Garrison Court	South End of Road	Petworth Road	Local	Rural		78	450		Surface Treated	80	7.5	8.7
43180	Holmes Road	Lakefield Drive	Davidson Road	Local	Rural		1302	1500		Surface Treated	80	7.5	8.7
43075	Holmes Road	Heska Crescent	Heska Crescent	Local	Rural		541	1350		Surface Treated	80	7	8.9
43390	Keeley Road	Park Valley Road	Rutledge Road	Local	Rural		223	2200		Surface Treated	80	7.5	8.7
44860	Opinicon Road	1.70km East of Post Office Gate Lane	4.65km East of Post Office Gate Lane	Local	Rural		316	2950		Surface Treated	80	8	8.5
	Park Street	Centennial Park Road	Graham Road	Local	Rural		100	200		Surface Treated	80	7.5	8.7
46030	Steele Road	South End of Road	Bradshaw Road	Local	Rural		148	2200		Surface Treated	80	7	8.9
		Portland Avenue	North End of Road	Local	Rural		100	200		Surface Treated	80	7	8.9
	Washburn Road	Ida Hill Road	Factory Road	Local	Rural		792	1600		Surface Treated	80	6.5	9.1
	Burnt Hills Road	1.2km East of Battersea Road	1.4km East of Battersea Road	Local	Rural		556	200		Surface Treated	79	7.5	8.6
	Camden Portland Boundary Road		Colebrook Road	Local	Rural		711	2850		Surface Treated	79	7.5	8.6
41275	` ′	Bellrock Road	Mary Moore Road	Local	Rural		200	1500		Surface Treated	79	7.5	8.6
52725	Desert Lake Road	0.15km East of High Falls Road	Bauder Drive	Minor Arterial	Rural		345	1550		Surface Treated	79	8	8.4
43150	Holmes Road	Old Boy Road	Perth Road 10	Local	Rural		327	1200		Surface Treated	79	8	8.4
43630	Lakeside Road	West End of Road	Duff Road	Local	Rural		96	300		Surface Treated	79	8	8.4
45010	Peters Road	Harrowsmith Road	East End of Road	Local	Rural		51	300		Surface Treated	79	8	8.4
	Round Lake Road	Latimer Road	1.20km East of Latimer Road	Local	Rural		395	1200		Surface Treated	79		8.6
45520	Round Lake Road	Moreland Dixon Road	Latimer Road	Local	Rural	5	299	800	6	Surface Treated	79	7.5	8.6

Section D	Road Name	Start	End	Functional Class	Roadside Environment	Minimum Maintenance Standard	AADT	Section Length (m)	Surface Width (m)	Surface Type	Pavement Condition Index (PCI)	RCR	DM
15970	Stage Coach Road	Orser Road	Railton Road	Local	Rural		773	2900	6	Surface Treated	79	7.5	8.6
16345	Vienna Crescent	Sumac Road	North End of Road	Local	Rural		112	350	6	Surface Treated	79		8.8
0240	Autumn Ridge Drive	Middle Woodland Drive	South End of Road	Local	Rural		3 49	300	7	Surface Treated	78		8.7
0645	Bradshaw Road	Steele Road	East End of Road	Local	Rural		97	1900	5	Surface Treated	78		8.5
2250	Forest Hill Point	Valleyview Drive	South End of Road	Local	Rural		6 49	400	7	Surface Treated	78		8.7
2355	Freeman Road	Bedford Road	Sills Bay Road	Local	Rural		100	800	6	Surface Treated	78		8.5
2505	German Road	1.65km North of Petworth Road	Long Swamp Road	Local	Rural	4	242	1500	6	Surface Treated	78	8 8	8.3
6675	Wilmer Road	McFadden Road	Ritchie Road	Local	Rural	4	250	800	5	Surface Treated	78	7.5	8.5
1575	Bedford Road	Salmon Lake Road	1.00km North of Salmon Lake Road	Minor Arterial	Rural		220	1000	6	Surface Treated	77		8.4
2595	Graham Road	Park Street	Road 38	Local	Rural		100	200	5	Surface Treated	77		8.8
3255	Ida Hill Road	Sunbury Road	Milburn Road	Local	Rural		341	1900	7	Surface Treated	77		8.4
3600	Lakefield Drive	2.00km South of Holmes Road	1.30km South of Holmes Road	Local	Rural		643	700	6	Surface Treated	77		8.2
3825	Leland Road	0.30km East of Perth Road 10	1.60km East of Perth Road 10	Local	Rural		185	1300	6	Surface Treated	77		8.4
4485	Mount Chesney Road	Frontenac Road	Beach Nut Road	Local	Rural		167	1600	6	Surface Treated	77		8.4
6435	Washburn Road	Factory Road	1.00km East of Factory Road	Local	Rural		792	1000	6	Surface Treated	77	6	9
6735	Wolfe Lake Road	Westport Road	North End of Road	Local	Rural		257	2200	6	Surface Treated	77	_	8.4
0000	Abernathy Road	Ida Hill Road	0.8km East of Ida Hill Road	Local	Rural		158	800	6	Surface Treated	76		8.7
0765	Bunker Hill Road	Westport Road	James Wilson Road	Local	Rural		200	2600	5	Surface Treated	76		8.5
1065	Canoe Lake Road	Holsgrove Lane	James Wilson Road	Local	Rural		371	2300	6	Surface Treated	76		8.3
1740	Davidson Road	Latimer Road	Perth Road 10	Local	Rural		222	2600	6	Surface Treated	76		8.3
3300	Desert Lake Road	1.70km West of Bedford Road	Bedford Road		Rural		219	550	7	Surface Treated	76		8.5
2325	Freeman Road	1.05km West of Gould Lake Road	Gould Lake Road	Local	Rural		379	1150	6	Surface Treated	76		8.5
4245	McConnell Road	Clark Road	Yarker Road 4	Local	Rural		272	1450	6	Surface Treated	76		8.5
4455	Mount Chesney Road	West End of Road	Battersea Road	Local	Rural		233	1000	5	Surface Treated	76		8.5
4815	Opinicon Road	4.40km East of Perth Road 10	7.70km East of Perth Road 10	Local	Rural		433	3300	6	Surface Treated	76		8.3
4830	Opinicon Road	7.70km East of Perth Road 10	Post Office Gate Lane	Local	Rural		433	3950	6	Surface Treated	76		8.3
5415	Rideau Road	Burnt Hills Road	0.75km North of Burnt Hills Road	Local	Rural		181	950	5	Surface Treated	76		8.7
0270	Badour Road	South End of Road	Crow Lake Road	Local	Rural		158	2200	5	Surface Treated	75		8.4
0375	Bear Creek Road	Battersea Road	East End of Road	Local	Rural		224	2700	6	Surface Treated	75		8.1
1460	Bedford Road	Busch Lane	Salmon Lake Road		Rural		293	2400	7	Surface Treated	75		8.3
0510	Boyce Road	Watson Road	0.7km West of Road 38	Local	Rural		585	1780	6	Surface Treated			8.1
1005	Canoe Lake Road	Desert Lake Road	0.8km North of Desert Lake Road	Local	Rural		371	850	6	Surface Treated	75		8.4
	Davidson Road	Perth Road 10	Holmes Road	Local	Rural		703	500	6	Surface Treated	75		8.4
	Davidson Road		Latimer Road					_	6	Surface Treated		+ +	_
1725 3070	Davidson Road Desert Lake Road	Mowoods Lane 2.55km West of Bedford Road	1.90km West of Bedford Road	Local	Rural		231	1300 650	7		75		8.4 8.1
2790	Heska Crescent	Holmes Road	Holmes Road		Rural Rural		225	1250	7	Surface Treated Surface Treated			8.3
3165		Perth Road 10	Lakefield Drive	Local	Rural		910		6		75		8.4
	Holmes Road		Heska Crescent	Local	Rural			1400	6	Surface Treated	75		_
3345	Johns Way Road	Heska Crescent		Local			49	300	0	Surface Treated	75		8.1
3450	Kildeer Drive	Pine Ridge Road	North End of Road	Local	Rural		49	200	5	Surface Treated	75		8.4
3570	Lake Road	0.60km West of Lower Round Lake Road	Lower Round Lake Road	Local	Rural		7	600	5	Surface Treated	75		8.4
3690	Latimer Road	Dover Road	Davidson Road	Collector	Rural		1171	950	6	Surface Treated	75		8.1
4230	McConnell Road	South End of Road	Clark Road	Local	Rural		272	1600	4	Surface Treated	75		8.3
4920	Orser Road	Stage Coach Road	1.20km East of Stage Coach Road	Local	Rural		982	1200	6	Surface Treated	75		8.2
5130	Princess Road	West End of Road	0.15km West of Battersea Road	Local	Urban		366	1650	6	Surface Treated			8.2
	Stone Point Road	North End of Road	Hitchcock Drive	Local	Rural		49	1150	/	Surface Treated	75		8.4
	Wellington Street	Milburn Road	East End of Road	Local	Rural		224	1700	6	Surface Treated	75		8.3
	White Lake Road	Buck Bay Road	1.70km East of Buck Bay Road	Local	Rural		100	1700	6	Surface Treated	75		8.4
2490	German Road	Petworth Road	1.65km North of Petworth Road	Local	Rural		242	1650	6	Surface Treated	74	7.5	8
670	Greenfield Road	0.70km West of Perth Road 10	Perth Road 10	Local	Rural		187	700	7	Surface Treated	74	7.5	8
260	McFadden Road	Wilmer Road	Norway Road	Local	Rural		250	1850	7	Surface Treated	74		8.2
370	Redmond Road	0.25km West of Holleford Road	Holleford Road	Local	Rural		6 40	250	6	Surface Treated	74	7	8.2
	Wellington Street	United Street	Milburn Road	Local	Rural	4	295	550	6	Surface Treated	74	6.5	8.5
735	Buck Bay Road	White Lake Road	2.6 km North of White Lake Road	Local	Rural		211	2650	7	Surface Treated	73	7	8.1
185	Cedarwoods Drive	Valleyview Drive	0.30km North of Valleyview Drive	Local	Rural		100	310	7	Surface Treated	73	7	8.1

0.30km North of Valleyview Drive

James Wilson Road

Valleyview Drive

Morey Lane

Deyos Road

Cedarwoods Drive

41185

41935

Rural

Rural

5 100

4 143

310

2500

Local

Local

73

73

8.1

7.5

Surface Treated

Surface Treated

			(Surface Treat	ed Roads)			1						
Section ID	Road Name	Start	End	Functional Class	Roadside Environment	Minimum Maintenance Standard	AADT		Surface Width (m)	Surface Type	Pavement Condition Index (PCI)	RCR	DMI
42070	Ernie Road	West End of Road	Lower Round Lake Road	Local	Rural	6	6 49	400	6	Surface Treated	73	6.5	8.4
	Holmes Road	Silverwood Drive	Davidson Road	Local	Rural		11162	900	6	Surface Treated	73	7.5	7.9
	Holmes Road	Heska Crescent	Silverwood Drive	Local	Rural		4 541	600	6	Surface Treated	73	7	8.1
	Milburn Road	Battersea Road	Ida Hill Road	Local	Rural		1 1205	850	6	Surface Treated	73	6.5	8.4
44800	Opinicon Road	Perth Road 10	4.40km East of Perth Road 10	Local	Rural		5 550	4400	6	Surface Treated	73	7.5	7.9
	Stage Coach Road	Railton Road	Campbell Road	Collector	Rural		1 1184	2200	6	Surface Treated	73	7.5	7.9
	Bedford Road	1.5km North of Freeman Road	Busch Lane		Rural		4 883	4050	6	Surface Treated	72	7	8
	Holleford Road	Trousdale Road	New Morin Road	Local	Rural		1 127	1800	6	Surface Treated	72	7	8
	Holmes Road	Davidson Road	Moreland Dixon Road	Local	Rural		4 400	600	6	Surface Treated	72	7	8
43615	Lakefield Drive	1.30km South of Holmes Road	Holmes Road	Local	Rural		4 743	1300	5	Surface Treated	72	7	8
	Old Boy Road	Perth Road 10	Holmes Road	Local	Rural		4 767	1600	6	Surface Treated	72	7.5	7.8
	Sunbury Road	0.65km West of Hitchcock Drive	Hitchcock Drive	Minor Arterial	Rural		3 1339	700	7	Surface Treated	72	6.5	8.2
	Wilmer Road	Rutledge Road	McFadden Road	Local	Rural		4 910	4750	7	Surface Treated	72	7	8
	Burnt Hills Road	0.61km West of Carrying Place Road	0.49km East of Rideau Road	Local	Rural		4 556	1700	5	Surface Treated	71	7.5	7.7
	Burnt Hills Road	Battersea Road	1.2km East of Battersea Road	Local	Rural		4 556	1200	6	Surface Treated	71	7.5	7.7
41125	Canoe Lake Road	Westport Road	3.0km South of Westport Road	Local	Rural		1 191	3000	6	Surface Treated	71	7	7.9
	Davidson Road	Latimer Road	Holmes Road	Local	Rural		4 828	1000	6	Surface Treated	71	7	7.9
	Sunbury Road	Hitchcock Drive	Brewer Lake Road	Minor Arterial	Rural		3 1339	1400	7	Surface Treated	71	8	7.5
	Wilmer Road	Ritchie Road	Norway Road	Local	Rural		4 250	1750	5	Surface Treated	71	7	7.9
	Burnt Hills Road	1.8km East of Battersea Road	5.0km East of Battersea Road	Local	Rural		4 556	3250	6	Surface Treated	70	7.5	7.6
41230	Centreville Road	Devil Lake Road	0.40km East of Devil Lake Road	Local	Rural		4 226	400	6	Surface Treated	70	7	7.8
43705	Latimer Road	Davidson Road	Holmes Road	Collector	Rural		4 449	2300	6	Surface Treated	70	7.5	7.6
	Quarry Road	0.40km North of Boyce Road	1.30km North of Boyce Road	Local	Rural		6 28	900	6	Surface Treated	70	6.5	8
	Washburn Road	1.00km East of Factory Road	East End of Road	Local	Urban		4 792	3150	6	Surface Treated	70	6.5	8
	Burnett Road	South End of Road	Road 38	Local	Rural		4 84	300	6	Surface Treated	69	7	7.7
	Collins Drive	Autumn Ridge Drive	West End of Road	Local	Rural		3 49	150	7	Surface Treated	69	6.5	7.9
	Frontenac Road	Mount Chesney Road	Battersea Road	Local	Rural		4 114	500	6	Surface Treated	69	6.5	7.9
	Mary Moore Road	2.07km North of Church Road (Bellrock)	3.17km North of Church Road (Bellrock)	Local	Rural		4 306	1100	6	Surface Treated	69	6.5	7.9
	Quarry Road	Boyce Road	0.40km North of Boyce Road	Local	Rural		300	400	5	Surface Treated	69		7.9
	River Road	West End of Road	Petworth Road	Local	Rural		4 83	250	4	Surface Treated	60	6.5	7.9
	Bradford Road	Wolfe Swamp Road	Ellerbeck Road	Local	Rural		4 99	650	6	Surface Treated	68	6.5	7.8
41035	Canoe Lake Road	1.3km North of Desert Lake Road	2.8km North of Desert Lake Road	Local	Rural		4 371	1500	7	Surface Treated	68	7	7.6
	Colebrook Road	3.80km East of Camden Portland Boundary Road			Rural		4 1255	1500	6	Surface Treated	68	17	7.6
	Hitchcock Drive	West End of Road	Sunbury Road	Local	Rural		4 307	850	6	Surface Treated	68	7	7.6
		0.10km North of Bellrock Mill Street	Bellrock Pero Road		Rural		3 45	1000	6			17	
	Leveque Road Mustard Road	East End of Road	Craig Road	Local Local	Rural		3 49	250	4	Surface Treated Surface Treated	68 68	17	7.6 7.6
		McFadden Road							5		_	7	
	Norway Road		Wilmer Road	Local	Rural		4 266	1900	<u> </u>	Surface Treated	68	10.5	7.6
	Round Lake Road	1.20km East of Latimer Road	2.20km East of Latimer Road	Local	Rural		927	1000	6	Surface Treated	68	6.5	7.8
	Hinchinbrooke Road	0.20km North of Road 38	0.29km North of Trousdale Road	Local	Rural		5 477	1000	6	Surface Treated	07	10.5	7.5
	Hogan Road	West End of Road	Wilmer Road	Local	Rural		4 243	1900	5	Surface Treated	67	6.5	7.7
	Holmes Road	Davidson Road	Latimer Road	Local	Rural		4 670	1400	/	Surface Treated	67	1/	7.5
	North Shore Crescent	Perth Road 10	Perth Road 10	Local	Rural		4 279	1100	6	Surface Treated	67	1/	7.5
	North Shore Road	North Shore Crescent	Hewlett Packard Road	Local	Rural		454	5800	6	Surface Treated	67	1/	7.5
	Quinn Road East	Road 38	East End of Road	Local	Rural		4 136	1600	5	Surface Treated	67	6.5	7.7
	Valleyview Drive	South End of Road	Cedarwoods Drive	Local	Urban		5 100	500	6	Surface Treated	67	6	7.9
	Westport Road	2.70km West of Buck Bay Road	Buck Bay Road		Rural		4 841	2700	6	Surface Treated	67	6.5	7.7
	Cedarwoods Drive	Road 38	Valleyview Drive	Local	Rural		5 232	360	7	Surface Treated	66	6	7.8
	Holleford Road	0.15km East of Road 38	Vanluven Road	Local	Rural		4 872	1600	6	Surface Treated	66	1/	7.3
43300	Jamieson Road	Road 38	1.30km East of Road 38	Local	Rural		4 396	1300	6	Surface Treated	66	<u> 7</u>	7.3
	Middle Woodlands Drive	Autumn Ridge Drive	South End of Road	Local	Rural		6 49	500	7	Surface Treated	66	7	7.4
	Revell Road	Bank Street	North End of Road	Local	Urban		5 131	900	6	Surface Treated	66	7	7.4
	Ritchie Road	Wilmer Road	Perth Road 10	Local	Urban		192	1900	7	Surface Treated	66	7	7.3
	Spooner Road	Perth Road 10	East End of Road	Local	Rural		104	550	6	Surface Treated	66	7	7.4
	Washburn Road	Battersea Road	lda Hill Road	Local	Urban		4 792	2000	6	Surface Treated	66	7	7.4
41395	Colebrook Road	Camden Portland Boundary Road	1.70km East of Camden Portland Boundary Roa	Local	Rural		4 515	1700	6	Surface Treated	65	6.5	7.5

Class Environment Color				(Sarrace ricae										
Green Bay Road	Section ID	Road Name	Start	End			Maintenance	AADT	Length	Width	Surface Type	Condition		DMI
Green Bay Road	41905	Devil Lake Road	Centreville Road	Westnort Road	Local	Rural	6	243	1650	7	Surface Treated	65	7	7.2
Author Church Road Churc										6			6	7.7
April					<u> </u>					+			7	
Annex Sourciary Florids		•		,									7	
Author Content Front Author Content Front Author Content Content Front Author					<u> </u>					1-			6	
September Sept										1-			6	
										4				7.4
Auton Branchalay Road Sender Road Dever Road Dever Road North Ford Pound Dever Road										6				7.3
Month Control Contro		<u> </u>				 				5			7	7
Martin Martin Road Cing Froad 0.1000 North of Cing Read 0.004 Natural 0.100 10 10 10 10 10 10					Local	Rural				+		63	6.5	7.2
Section Florida Street Lace Road 1.50m East of Brever Lace Road Monto Arterial Portal 3 077 1500 7 Surface Treated 63 7 7 7 7 7 7 7 7 7									+	4				7.5
September Road		Sunbury Road			Minor Arterial	Rural	3	1077	1300	7	Surface Treated	63	7	7
14710 Devition Road Informe Road Informe Road Mowocols Line Local Rural 4,222 1500 6 Suthor Treated 62 7 6 6 4 4500 Road Rural 4,000 Rural Rural Rural 4,000 Rural R	50875		4.50km North of Burnt Hills Road	East End of Road	Minor Arterial	Rural				7			7.5	6.7
Add	41050	Canoe Lake Road	Desert Lake Road	Holsgrove Lane	Local	Rural	4	371	2000	7	Surface Treated	62	6.5	7.1
Surbury Road 0.00km West of Factory Road 0.00km West of Hitchrook Drive Minor Arterial Rural 3 1000 2000 7 Surface Treated 62 0 7.7	41710	Davidson Road			Local	Rural	4	232	1500	6		62	7	6.9
27786 Westport Road Buck Bay Road New Road Minor Arterial Rural 4 (600 7700 7 Surface Treated 62 7 6 5 7 42000 Fate properties Fate properties 7 5 5 7 4 5 5 7 4 5 5 7 4 5 5 7 4 5 5 7 4 5 5 7 4 5 5 7 4 5 5 7 4 5 5 7 4 5 5 7 4 5 5 7 4 5 5 7 4 5 5 7 4 5 5 7 4 5 5 7 4 5 5 7 4 5 5 7 4 5 5 7 4 5 5 7 4 5 5 7 4 5 5 7 5 5 7 5 5 7 5 5	44590	New Morin Road	Vanluven Road	Holleford Road	Local	Rural	4	591	1700	6	Surface Treated	62	6.5	7.1
Agriculture Pearly Road Pert Road 10 Latimer Road Local Rural 5,200 300 6 Surface Treated 61 6,5 7, 4000 Holler Road Deer Park Lane Deer Lake Road Local Rural 4,325 2700 7 Surface Treated 60 6 7, 2 43375 Keeley Road 0,00km East of Sycterham Road Park Valley Road Local Rural 4,173 2200 8 Surface Treated 60 6 7, 2 4,4275 McGarray Road Balteresa Road Deer Park Lane Deer Lake Road Local Rural 4,173 2200 8 Surface Treated 60 6 7, 2 4,4440 Mortison Road West End of Road William Road William Road Local Rural 4,173 1,200 8 Surface Treated 60 6 7, 2 4,4440 Mortison Road West End of Road William Road Local Rural 4,173 1,200 8 Surface Treated 60 6 7, 2 4,4440 Mortison Road West End of Road William Road Local Rural 4,172 1,200 8 Surface Treated 60 6 5 8, 3 6, 3 6, 3 6, 3 6, 3 6, 3 6, 3 6, 3 6, 3 6, 3 6, 3 6, 3 6, 3 6, 3 6, 3 6, 3 6, 3 6, 3 6, 3 6, 3 6, 3 6, 3 6, 3 6, 3 6, 3 6, 3 6, 3 6, 3 6, 3 6, 3 6, 3 6, 3 6, 3 6, 3 6, 3 6, 3 6, 3 6, 3 6, 3 6, 3 6, 3 6, 3 6, 3 6, 3 6, 3 6, 3 6, 3 6, 3 6, 3 6, 3 6, 3 6, 3 6, 3 6, 3 6, 3 6, 3 6, 3 6, 3 6, 3 6, 3 6, 3 6, 3 6, 3 6, 3 6, 3 6, 3 6, 3 6, 3 6, 3 6, 3 6, 3 6, 3 6, 3 6, 3 6, 3 6, 3 6, 3 6, 3 6, 3 6, 3 6, 3 6, 3 6, 3 6, 3 6, 3 6, 3 6, 3 6, 3 6, 3 6, 3 6, 3 6, 3 6, 3 6, 3 6, 3 6, 3 6, 3 6, 3 6, 3 6, 3 6, 3 6, 3 6, 3 6, 3 6, 3 6, 3 6, 3 6, 3 6, 3 6, 3 6, 3 6, 3 6, 3 6, 3 6, 3 6, 3 6, 3 6, 3 6, 3 6, 3 6, 3 6, 3 6, 3 6, 3 6, 3 6, 3 6, 3 6, 3 6, 3 6, 3 6, 3 6, 3 6, 3 6, 3 6, 3 6, 3 6, 3 6, 3 6, 3 6, 3 6, 3 6, 3 6, 3 6, 3 6, 3 6, 3 6, 3 6, 3 6, 3 6, 3 6, 3 6, 3 6, 3 6, 3 6, 3 6, 3 6, 3 6, 3 6, 3	56750	Sunbury Road	0.60km West of Factory Road	0.65km West of Hitchcock Drive	Minor Arterial	Rural	3	1600	3200	7	Surface Treated	62	6	7.4
Party (Party Product Party (Party Road Party Road Doer Part Jume	57785	•	·		Minor Arterial	Rural	4	606	7700	7			7	6.9
Assay Company Compan	42100	Fairgrounds Road		Latimer Road	Local	Rural	5	200	300	6		61	6.5	7
Assay Company Compan			Deer Park Lane	Desert Lake Road	Local	Rural				7		60		7.8
MoSarveyRoad Battersea Road 0.15km North of Battersea Road 0.15km		Keeley Road	0.30km East of Sydenham Road	Park Valley Road	Local	Rural				6		60		7.2
Martison Road Mest End of Road West End of Road Williame Road Local Rural 4 221 1200 6 Surface Treated 60 6.5 6.9					Local	Rural				6		60	6	7.2
Mailsce Road Camden Portland Boundary Road Molean Road Local Rural 4 92 3300 6 Surface Treated 60 6,5 6 8 8 8 8 5 8 9 4 5 5 6 5 6 5 6 5 6 5 6 5 6 5 6 5 6 5 6 5 6 5 6 5 6 5 6 5 6 5 6 5 6 5 6 5 6 5 6 6					Local					6		_	6.5	6.9
Selfor S										6				6.9
14606 Cow Lake Road 0.45km West of Badour Road 0.10km East of Badour Road Local Rural 4 600 650 6 Surface Treated 59 6.5 7.1	58475									7				6.9
First Lake Road 0.70km North of Bellrock Mill Street 1.70km East of Camden Portland Boundary Road 1.70km East of Road 1			0.45km West of Badour Road	0.10km East of Badour Road	Local					6		59		7.1
Latimer Road Holmes Road Holmes Road Holmes Road Local Rural 4 585 1400 6 Surface Treated 59 6 7					Local					6			6.5	6.8
Eletbeck Road					Local	Rural				6	 			7
Ellerbeck Road	41410	Colebrook Road	1.70km East of Camden Portland Boundary Road	2.70km East of Camden Portland Boundary Roa	Local	Rural	4	515	1000	6	Surface Treated	58	6	6.9
Fellows Road West End of Road Murale Road Local Rural 6 38 800 4 Surface Treated 58 6 6 9		Ellerbeck Road				Rural	6	55		4		58		6.7
Aughborough Portland Road Alton Road A	42115	Fellows Road		Murvale Road	Local	Rural			800	4				6.9
46750 Wolfe Swamp Road Colebrook Road Petworth Road Local Rural 4 422 2900 6 Surface Treated 58 6.5 6.7 42340 Freeman Road Gould Lake Road Bedford Road Local Urban 4 270 250 6 Surface Treated 57 7 64 45940 Spooner Road West End of Road 0.45km West of Perth Road 10 Local Urban 4 770 250 6 Surface Treated 57 6 6.8 45940 Spooner Road 0.45km West of Perth Road 10 Local Urban 4 770 250 6 Surface Treated 57 6 6.8 45970 Verona Sand Road Cross Road 0.76km West of Perth Road 10 Local Urban 4 470 450 6 Surface Treated 57 6 6.8 45670 Verona Sand Road Cross Road 0.76km West of Perth Road 10 Local Rural 4 466 700 5 Surface Treated 56 6 6.7 7 53600 Westport Road Bresee Road Concession 12 Minor Arterial Rural 4 750 1400 7 Surface Treated 56 6 6.7 7 5400 5 5400 5 5400 5 5400 5 5400 5 5400 5 5400 5 5400 5 5400 5 5400 5 5400 5 5400 5 5400 5 5400 5 5400 5 5400 5 5400 5 5400 5 5400 5 5400 5 5400 5 5400 5 5400 5 5400 5 5400 5 5400 5 5400 5 5400 5 5400 5 5400 5 5400 5 5400 5 5400 5 5400 5 5400 5 5400 5 5400 5 5400 5 5400 5 5400 5 5400 5 5400 5 5400 5 5400 5 5400 5 5400 5 5400 5 5400 5 5400 5 5400 5 5400 5 5400 5 5400 5 5400 5 5400 5 5400 5 5400 5 5400 5 5400 5 5400 5 5400 5 5400 5 5400 5 5400 5 5400 5 5400 5 5400 5 5400 5 5400 5 5400 5 5400 5 5400 5 5400 5 5400 5 5400 5 5400 5 5400 5 5400 5 5400 5 5400 5 5400 5 5400 5 5400 5 5400 5 5400 5 5400 5 5400 5 5400 5 5400 5 5400 5 5400 5 5400 5 5400 5 5400 5 5400 5 5400 5 5400 5 5400 5 5400 5 5400 5 54	43990	Loughborough Portland Road	Alton Road	Jamieson Road	Collector	Rural			1350	6		58	6	6.9
Agraed Freeman Road Gould Lake Road Bedford Road Local Rural 4 200 1950 6 Surface Treated 57 7 6.4	44530	Murton Road	1.35km East of Road 38	Murvale Road	Local	Rural	4	810	900	6	Surface Treated	58	7	6.5
45940 Spooner Road West End of Road 0.45km West of Perth Road 10 Local Urban 4 /770 250 6 Surface Treated 57 6 6.8 45945 Spooner Road 0.45km West of Perth Road 10 Perth Road 10 Local Urban 4 /770 450 6 Surface Treated 57 6 6.8 45970 Verona Sand Road Cross Road 0.70km East of Cross Road Local Rural 4 /750 1400 7 Surface Treated 56 6 6.7 58360 Westport Road Bresee Road Concession 12 Minor Arterial Rural 4 /750 1400 7 Surface Treated 56 6 6.7 44305 Mclean Road Wallace Road Colebrook Road Local Rural 4 /916 1850 6 Surface Treated 55 6.5 6.3 44305 Miclan Road Wallace Road Local Cross Road Local Rural 4 /916 1850 6 Surface Treated 55<	46750	Wolfe Swamp Road	Colebrook Road	Petworth Road	Local	Rural	4	422	2900	6	Surface Treated	58	6.5	6.7
45940 Spooner Road West End of Road 0.45km West of Perth Road 10 Local Urban 4 /770 250 6 Surface Treated 57 6 6.8 45945 Spooner Road 0.45km West of Perth Road 10 Perth Road 10 Local Urban 4 /770 450 6 Surface Treated 57 6 6.8 45970 Verona Sand Road Cross Road 0.70km East of Cross Road Local Rural 4 /750 1400 7 Surface Treated 56 6 6.7 58360 Westport Road Bresee Road Concession 12 Minor Arterial Rural 4 /750 1400 7 Surface Treated 56 6 6.7 44305 Mclean Road Wallace Road Colebrook Road Local Rural 4 /916 1850 6 Surface Treated 55 6.5 6.3 44305 Miclan Road Wallace Road Local Cross Road Local Rural 4 /916 1850 6 Surface Treated 55<	42340	Freeman Road	Gould Lake Road	Bedford Road	Local	Rural	4	200	1950	6	Surface Treated	57	7	6.4
Verona Sand Road Cross Road	45940	Spooner Road	West End of Road	0.45km West of Perth Road 10	Local	Urban				6		57	6	6.8
Verona Sand Road Cross Road Cross Road Cross Road Coression 12 Minor Arterial Rural 4 666 700 5 Surface Treated 56 6 6.7	45945	Spooner Road	0.45km West of Perth Road 10	Perth Road 10	Local	Urban	4	770	450	6	Surface Treated	57	6	6.8
42085 Factory Road Washburn Road Sunbury Road Local Rural 4 79 1400 6 Surface Treated 55 5.5 6.9	45670	Verona Sand Road	Cross Road	0.70km East of Cross Road	Local	Rural	4	466	700	5	Surface Treated	56	6	6.7
Mode Marcian	58360	Westport Road	Bresee Road	Concession 12	Minor Arterial	Rural	4	750	1400	7	Surface Treated	56	6	6.7
44515 Murton Road Road 38 1.35km East of Road 38 Local Rural 4 916 1850 6 Surface Treated 55 6.5 6.3 46015 Station Street Walker Street Bank Street Local Urban 5 49 100 5 Surface Treated 55 5 7.2 46270 Trousdale Road Hinchinbrooke Road Holleford Road Local Urban 4 127 1700 6 Surface Treated 55 5 7.2 46270 Trousdale Road Hinchinbrooke Road Holleford Road Local Urban 4 127 1700 6 Surface Treated 55 6.5 6.3 46505 Verona Sand Road West End of Road Cross Road Local Rural 4 186 2200 5 Surface Treated 55 5 7.2 57900 West port Road West End of Road Stage Coach Road Local Rural 4 712 1200 6 Surface Treated 55 5 7.2	42085	Factory Road	Washburn Road	Sunbury Road	Local	Rural	4	79	1400	6	Surface Treated	55	5.5	6.9
46015 Station Street Walker Street Bank Street Local Urban 5 49 100 5 Surface Treated 55 5 7.2 46270 Trousdale Road Hinchinbrooke Road Holleford Road Local Urban 4 127 1700 6 Surface Treated 55 6.3 6.3 45655 Verona Sand Road West End of Road Cross Road Local Rural 4 86 2200 5 Surface Treated 55 5 7.2 57900 West port Road New Road 0.20km East of Burridge Road Minor Arterial Rural 4 371 3400 7 Surface Treated 55 5 7.2 48640 Salmon Lake Road Bedford Road North End of Road Local Rural 4 712 1200 6 Surface Treated 54 6.5 6.2 48640 Salmon Lake Road Bedford Road North End of Road Local Rural 4 712 1200 6 Surface Treated 54 6.5	44305	Mclean Road	Wallace Road	Colebrook Road	Local	Rural	4	491	1350	6	Surface Treated	55	6.5	6.3
46270 Trousdale Road Hinchinbrooke Road Holleford Road Local Urban 4 127 1700 6 Surface Treated 55 6.5 6.3 45655 Verona Sand Road West End of Road Cross Road Local Rural 4 86 2200 5 Surface Treated 55 5 7.2 57900 Westport Road New Road 0.20km East of Burridge Road Minor Arterial Rural 4 371 3400 7 Surface Treated 55 7 6.1 44905 Orser Road West End of Road Stage Coach Road Local Rural 4 712 1200 6 Surface Treated 55 7 6.1 45640 Salmon Lake Road Bedford Road North End of Road Local Rural 4 712 1200 6 Surface Treated 54 6.5 6.5 58015 Westport Road 0.20km East of Burridge Road 1.10km East of Lee Road Minor Arterial Rural 4 371 2500 7 Surface Treated 54 6 6.5 41590 Cross Road Bellrock Road Verona S	44515	Murton Road	Road 38	1.35km East of Road 38	Local	Rural	4	916	1850	6	Surface Treated	55	6.5	6.3
45655 Verona Sand Road West End of Road Cross Road Local Rural 4 86 2200 5 Surface Treated 55 5 7.2 57900 Westport Road New Road 0.20km East of Burridge Road Minor Arterial Rural 4 371 3400 7 Surface Treated 55 7 6.1 44905 Orser Road West End of Road Stage Coach Road Local Rural 4 712 1200 6 Surface Treated 54 6.5 6.2 45640 Salmon Lake Road Bedford Road North End of Road Local Rural 5 189 2100 6 Surface Treated 54 6.5 6.5 58015 Westport Road 0.20km East of Burridge Road 1.10km East of Lee Road Minor Arterial Rural 4 371 2500 7 Surface Treated 54 6.5 58015 Westport Road Bellrock Road Verona Sand Road Local Rural 4 185 550 4 Surface Treated 53 6 </td <td>46015</td> <td>Station Street</td> <td>Walker Street</td> <td>Bank Street</td> <td>Local</td> <td>Urban</td> <td>5</td> <td>49</td> <td>100</td> <td>5</td> <td>Surface Treated</td> <td>55</td> <td>5</td> <td>7.2</td>	46015	Station Street	Walker Street	Bank Street	Local	Urban	5	49	100	5	Surface Treated	55	5	7.2
57900 Westport Road New Road 0.20km East of Burridge Road Minor Arterial Rural 4 371 3400 7 Surface Treated 55 7 6.1 44905 Orser Road West End of Road Stage Coach Road Local Rural 4 712 1200 6 Surface Treated 54 6.5 6.2 45640 Salmon Lake Road Bedford Road North End of Road Local Rural 5 189 2100 6 Surface Treated 54 6.5 6.5 58015 Westport Road 0.20km East of Burridge Road 1.10km East of Lee Road Minor Arterial Rural 4 371 2500 7 Surface Treated 54 6 6.5 58015 Westport Road 0.20km East of Burridge Road 1.10km East of Lee Road Minor Arterial Rural 4 371 2500 7 Surface Treated 54 6 6.5 41590 Cross Road Bellrock Road Verloa Sand Road Local Rural 4 185 550 4 Surface	46270	Trousdale Road	Hinchinbrooke Road	Holleford Road	Local	Urban	4	127	1700	6	Surface Treated	55	6.5	6.3
57900 Westport Road New Road 0.20km East of Burridge Road Minor Arterial Rural 4 371 3400 7 Surface Treated 55 7 6.1 44905 Orser Road West End of Road Stage Coach Road Local Rural 4 712 1200 6 Surface Treated 54 6.5 6.2 45640 Salmon Lake Road Bedford Road North End of Road Local Rural 5 189 2100 6 Surface Treated 54 6.5 6.5 58015 Westport Road 0.20km East of Burridge Road 1.10km East of Lee Road Minor Arterial Rural 4 371 2500 7 Surface Treated 54 6 6.5 58015 Westport Road 0.20km East of Burridge Road 1.10km East of Lee Road Minor Arterial Rural 4 371 2500 7 Surface Treated 54 6 6.5 41590 Cross Road Bellrock Road Verloa Sand Road Local Rural 4 185 550 4 Surface	45655	Verona Sand Road	West End of Road	Cross Road	Local	Rural			2200	5	Surface Treated	55		7.2
44905 Orser Road West End of Road Stage Coach Road Local Rural 4 712 1200 6 Surface Treated 54 6.5 6.2 45640 Salmon Lake Road Bedford Road North End of Road Local Rural 5 189 2100 6 Surface Treated 54 6.5 6.5 58015 Westport Road 0.20km East of Burridge Road 1.10km East of Lee Road Minor Arterial Rural 4 371 2500 7 Surface Treated 54 6.5 6.5 41590 Cross Road Bellrock Road Verona Sand Road Local Rural 4 185 550 4 Surface Treated 53 6 6.4 42760 Henderson Road Wilton Road 18 Yarker Road 4 Local Rural 5 708 1600 6 Surface Treated 53 6 6.4 45205 Quinn Road West Wilton Road 18 Road 38 Local Rural 4 146 1550 4 Surface Treated 53 6.5 <td>57900</td> <td>Westport Road</td> <td></td> <td>0.20km East of Burridge Road</td> <td>Minor Arterial</td> <td>Rural</td> <td></td> <td></td> <td>3400</td> <td>7</td> <td></td> <td>55</td> <td></td> <td>6.1</td>	57900	Westport Road		0.20km East of Burridge Road	Minor Arterial	Rural			3400	7		55		6.1
45640 Salmon Lake Road Bedford Road North End of Road Local Rural 5 189 2100 6 Surface Treated 54 6 6.5 58015 Westport Road 0.20km East of Burridge Road 1.10km East of Lee Road Minor Arterial Rural 4 371 2500 7 Surface Treated 54 6 6.5 41590 Cross Road Bellrock Road Verona Sand Road Local Rural 4 185 550 4 Surface Treated 53 6 6.4 42760 Henderson Road Wilton Road 18 Yarker Road 4 Local Rural 5 708 1600 6 Surface Treated 53 6 6.4 45205 Quinn Road West Wilton Road 18 Road 38 Local Rural 4 146 1550 4 Surface Treated 53 6 6.4 46240 Tom Watson Road West End of Road Watson Road Local Rural 4 670 400 4	44905	Orser Road	West End of Road	Stage Coach Road	Local	Rural	4	712	1200	6	Surface Treated	54	6.5	6.2
58015 Westport Road 0.20km East of Burridge Road 1.10km East of Lee Road Minor Arterial Rural 4 371 2500 7 Surface Treated 54 6 6.5 41590 Cross Road Bellrock Road Verona Sand Road Local Rural 4 185 550 4 Surface Treated 53 6 6.4 42760 Henderson Road Wilton Road 18 Yarker Road 4 Local Rural 5 708 1600 6 Surface Treated 53 6 6.4 45205 Quinn Road West Wilton Road 18 Road 38 Local Rural 4 146 1550 4 Surface Treated 53 6 6.4 46240 Tom Watson Road West End of Road Watson Road Local Rural 4 670 2400 6 Surface Treated 53 5.5 6.7 46315 Vanluven Road Holleford Road Loughborough Portland Road Local Rural 4 670 2400 6 Surface Treated 53 6.5		Salmon Lake Road	Bedford Road		Local					6		54	6	6.5
42760 Henderson Road Wilton Road 18 Yarker Road 4 Local Rural 5 708 1600 6 Surface Treated 53 6 6.4 45205 Quinn Road West Wilton Road 18 Road 38 Local Rural 4 146 1550 4 Surface Treated 53 6 6.4 46240 Tom Watson Road West End of Road Watson Road Local Rural 6 49 400 4 Surface Treated 53 5.5 6.7 46315 Vanluven Road Holleford Road Loughborough Portland Road Local Rural 4 670 2400 6 Surface Treated 53 6.5 6.1	58015	Westport Road	0.20km East of Burridge Road	1.10km East of Lee Road	Minor Arterial	Rural	4			7	Surface Treated	54	6	6.5
42760 Henderson Road Wilton Road 18 Yarker Road 4 Local Rural 5 708 1600 6 Surface Treated 53 6 6.4 45205 Quinn Road West Wilton Road 18 Road 38 Local Rural 4 146 1550 4 Surface Treated 53 6 6.4 46240 Tom Watson Road West End of Road Watson Road Local Rural 6 49 400 4 Surface Treated 53 5.5 6.7 46315 Vanluven Road Holleford Road Loughborough Portland Road Local Rural 4 670 2400 6 Surface Treated 53 6.5 6.1	41590	Cross Road	Bellrock Road	Verona Sand Road	Local	Rural	4	185	550	4	Surface Treated	53	6	6.4
45205 Quinn Road West Wilton Road 18 Road 38 Local Rural 4 146 1550 4 Surface Treated 53 6 6.4 46240 Tom Watson Road West End of Road Watson Road Local Rural 6 49 400 4 Surface Treated 53 5.5 6.7 46315 Vanluven Road Holleford Road Loughborough Portland Road Local Rural 4 670 2400 6 Surface Treated 53 6.5 6.1	42760	Henderson Road	Wilton Road 18	Yarker Road 4	Local	Rural				6		53	6	6.4
46240 Tom Watson Road West End of Road Watson Road Watson Road Local Rural 6 49 400 4 Surface Treated 53 5.5 6.7 46315 Vanluven Road Holleford Road Loughborough Portland Road Local Rural 4 670 2400 6 Surface Treated 53 6.5 6.1	45205	Quinn Road West	Wilton Road 18		Local	Rural			1550	4			6	6.4
46315 Vanluven Road Holleford Road Loughborough Portland Road Local Rural 4 670 2400 6 Surface Treated 53 6.5 6.1	46240				Local	+				4			5.5	6.7
	46315									6				6.1
TITO TIEVO II JOURNO TOULOU TOU TO TOULOU TO	58245	Westport Road		Bresee Road	Minor Arterial	Rural			1200	7	Surface Treated	53		6.4

September 2022 Township of South Fontenac 2022 Road Needs Study (Surface Treated Roads)

			(Surтасе	Treated Roads)									
Section ID	Road Name	Start	End	Functional Class	Roadside Environment	Minimum Maintenance Standard	AADT	Section Length (m)	Surface Width (m)	Surface Type	Pavement Condition Index (PCI)	RCR	DMI
42265	Forest Road	Murvale Road	Stage Coach Road	Local	Rural	5	379	1900	6	Surface Treated	52	6.5	6
43315	Jamieson Road	1.30km East of Road 38	Loughborough Portland Road	Local	Rural	4	248	2300	6	Surface Treated	51	6.5	5.9
40540	Bracken Road	Yarker Road 4	Mclean Road	Local	Rural	4	519	1550	6	Surface Treated	50	6	6.1
42025	Easy Street	West End of Road	Road 38	Local	Rural	6	49	100	5	Surface Treated	50	6	6.1
43045	Holleford Road	Johnny Martin Road	Deer Park Lane	Local	Rural	4	579	1600	7	Surface Treated	49	4	7.4
43435	Kerr Road	Petworth Road	North End of Road	Local	Rural	4	71	600	4	Surface Treated	48	5	6.5
42535	Gorr Road	Road 38	East End of Road	Local	Rural	4	56	900	5	Surface Treated	47	5	6.4
42580	Graham Road	Park Street	West End of Road	Local	Rural	5	100	500	5	Surface Treated	47	5	6.4
43735	Latimer Road	Davidson Road	1.70km West of Perth Road 10	Local	Rural	4	455	2900	6	Surface Treated	46	5.5	5.9
44020	Lower Round Lake Road	Round Lake Road	Ernie Road	Local	Rural	4	780	2100	7	Surface Treated	46	5	6.2
51690	Bedford Road	1.00km North of Salmon Lake Road	Desert Lake Road	Minor Arterial	Rural	4	147	3600	6	Surface Treated	45	5	6.1
43975	Loughborough Portland Road	Harrowsmith Road	Alton Road	Collector	Rural	4	1055	1400	6	Surface Treated	45	6	5.5
50675	Battersea Road	1.70km North of Burnt Hills Road	2.30km North of Burnt Hills Road	Major Arterial	Urban	5	490	600	6	Surface Treated	44	6	5.4
43030	Holleford Road	New Morin Road	Johnny Martin Road	Local	Rural	4	578	2900	7	Surface Treated	44	6	5.4
43930	Long Swamp Road	German Road	2.05km South of Bellrock Road	Local	Rural	6	50	2100	6	Surface Treated	42	5	5.8
44665	North Shore Road	Hewlett Packard Road	Convery Lane	Local	Rural	4	142	4000	6	Surface Treated	42	4	6.7
45595	Round Lake Road	4.10km East of Latimer Road	Battersea Road	Local	Rural	4	909	2200	6	Surface Treated	41	5	5.7
42655	Greenfield Road	West End of Road	0.70km West of Perth Road 10	Local	Rural	4	214	150	6	Surface Treated	40	4	6.4
40330	Battersea Mill Street	Battersea Road	South End of Road	Local	Rural	5	50	150	3	Surface Treated	38	5	5.4
50625	Battersea Road	Burnt Hills Road	1.70km North of Burnt Hills Road	Minor Arterial	Rural	5	490	1700	6	Surface Treated	38	6	4.7
52495	Desert Lake Road	Road 38	0.15km West of High Falls Road	Minor Arterial	Rural	5	953	2950	6	Surface Treated	37	4	6.1
51115	Bedford Road	Alton Road	Freeman Road	Minor Arterial	Rural	4	883	3850	6	Surface Treated	35	6	4.4
42235	Florida Road	1.30km South of Henderson Road	Henderson Road	Local	Rural	4	243	1300	6	Surface Treated	33	5	4.8
40030	Alton Road	Road 38	Loughborough Portland Road	Local	Rural	5	334	2700	6	Surface Treated	30	4	5.3
44035	Lower Round Lake Road	Ernie Road	East End of Road	Local	Rural	4	371	1450	6	Surface Treated	30	4	5.3
44890	Ormsbee Road	Milburn Road	East End of Road	Local	Rural	4	578	2650	6	Surface Treated	30	5	4.5
50750	Battersea Road	2.30km North of Burnt Hills Road	4.50km North of Burnt Hills Road	Minor Arterial	Rural	5	490	2200	7	Surface Treated	29	6	3.7
41575	Craig Road	Road 38	3.75km North of Road 38	Local	Rural	4	325	3750	5	Surface Treated	23	5	3.7

			(Grave	l Roads)								
Section ID	Road Name	Start	End	Functional Class	Roadside Environment	Minimum Maintenance AAD Standard	Section Length (m)	Surface Width (m)	Surface Type	Pavement Condition Index (PCI)	RCR	DMI
46195	Tett Crescent	Perth Road 10	Perth Road 10	Local	Rural	5 88	900	5	Gravel	85	8	12
46285	Twilight Road	Maple Leaf Road	West End of Road	Local	Rural	6 49	350	4	Gravel	83	7	10
41620	Cummins Road	0.18km E of Wilton Road 18	East End of Road	Local	Rural	4 52	1400	6	Gravel	82	7.5	13
43406	Keir Road	Applewood Lane	West End of Road	Local	Rural	6 5	75	6	Gravel	82	8	15
44215	McAndrews Road	West End of Road	Township Boundary	Local	Rural	4 165	4200	4	Gravel	82	8	15
46615	Whitty Road North	Bradford Road	North End of Road	Local	Rural	6 16	300	5	Gravel	82	8	16
46630	Whitty Road South	South End of Road	Bradford Road	Local	Rural	6 5	150	4	Gravel	82	8	16
40450	Bellrock Mill Street	First Lake Road	East End of Road	Local	Rural	5 10	100	5	Gravel	80	7	13.5
41350	Clear Lake Road	0.70km West of Perth Road 10	Perth Road 10	Local	Rural	6 13	700	4	Gravel	80	8	18
41830	Depot Street	Bellrock Road	North End of Road	Local	Rural	6 49	100	5	Gravel	80	7.5	16.5
42835	Hidden Valley Road	Perth Road 10	0.50km East of Perth Road 10	Local	Rural	4 142	500	4	Gravel	80	7.5	16
41665	Darling Road	Opinicon Road	0.50km North of Opinicon Road	Local	Rural	6 15	500	4	Gravel	79	7	15
	Arthur Road	Latimer Road	North End of Road	Local	Rural	6 49	600	6	Gravel	78	7	16
40601	Bradford Road	Ellerbeck Road	East End of Road	Local	Rural	6 5	93	6	Gravel	78	7.5	18
45400	Rickards Road	Rutledge Road	West End of Road	Local	Rural	4 68	300	4	Gravel	78	8	21
46585	White Lake Road	1.70km East of Buck Bay Road	Green Bay Road	Local	Rural	4 101	3000	5	Gravel	78	7.5	18
42190	Fish Creek Road	2.5km West of Bob's Lake Road	Bob's Lake Road	Local	Rural	6 44	2500	4	Gravel	77		17.5
43555	Lake Road	0.70km West of Lower Round Lake Road	0.60km West of Lower Round Lake Road	Local	Rural	66	150	3	Gravel	76	6	15
45610	Roushorn Road	Perth Road 10	Perth Road 10	Local	Rural	4 58	500	4	Gravel	76	7.5	21
42745	Haughton Road	Westport Road	Lee Road	Local	Rural	6 15	500	4	Gravel	75	7	21
43420	Keller Road	North End of Road	Larry York Road	Local	Rural	6 49	150	5	Gravel	75	7	20
43960	Loughborough View Road	West End of Road	Battersea Road	Local	Rural	4 203	700	5	Gravel	75	7	21
45445	Ritchie Road	West End of Road	Wilmer Road	Local	Rural	4 9	200	5	Gravel	75	 	20
45295	Railway Street	Wilton Road 18	Road 38	Local	Rural	5 156	250	4	Gravel	74	8	25.5
40255	Babcook Road	Lagoon Road	Harrowsmith Road	Local	Rural	6 49	200	4	Gravel	73	7.5	25
43465	Kingsford Lake Road	South End of Road	Devil Lake Road	Local	Rural	6 49	300	4	Gravel	73		21
45850	Simpson Road	Battersea Road	South End of Road	Local	Rural	6 59	2200	4	Gravel	73		25
41980	Dixon Road	0.45km North of Latimer Road	North End of Road	Local	Rural	4 76	1150	4	Gravel	72		24.5
42715	Hanna Road	Westport Road	North End of Road	Local	Rural	4 74	1400	4	Gravel	72		26
43795	Leisure Point Road	Massassauga Road	2.40km North of Massassauga Road	Local	Rural	6 100	230	14	Gravel	72	7	24
46395	Walsh Road	0.15km East of Perth Road 10	0.80km East of Perth Road 10	Local	Rural	6 46	650	4	Gravel	72	6.5	22
42400	Garrett Road	Westport Road	Green Bay Road	Local	Rural	4 72	2200	4	Gravel	70		26.5
43540	Lagoon Road	South End of Road	Harrowsmith Road	Local	Rural	6 12	200	4	Gravel	70		22.5
	Shales Road	Trotter Road	Perth Road 10	Local	Rural	4 158	3100	4	Gravel	70	7	27
	Devil Lake Road	Canoe Lake Road	Kingsford Lake Road	Local	Rural	4 67	1600	5	Gravel	69	7	28.5
	Eel Bay Road	South End of Road	Charlie Green Road	Local	Rural	4 132	800	4	Gravel	69	 / ₇	29
43510	Knowlton Lake Road	Loughborough Portland Road	North End of Road	Local	Rural	6 55	800	5	Gravel	69	7	29
43525	Koen Road	South End of Road	North Shore Road	Local	Rural	6 52	500	4	Gravel	69	7	29
44290	McGarvey Road	0.15km North of Battersea Road	Princess Road	Local	Rural	4 410	1800	6	Gravel	69	 / ₇	29
40225	Asselstine Road	Ritchie Road	West End of Road	Local	Rural	6 49	200	3	Gravel	68	6.5	27
41560	Coupland Road	Rutledge Road	South End of Road	Local	Rural	6 100	150	1/1	Gravel	68	6	25
	Dean Smith Road	Leland Road	East End of Road	Local	Rural	4 76	2000	1/1	Gravel	68	6	25.5
	Dover Road	Latimer Road	East End of Road East End of Road	Local	Rural	4 100	800	4	Gravel	68	7	30
	Reynolds Road	Snider Road	0.35km South of Snider Road	Local	Rural	6 28	350	4	Gravel	68	6.5	28
	Anderson Road	Bradshaw Road	2.55km North of Bradshaw Road	Local	Rural	6 45	2550	5	Gravel	67		26.5
					Rural		300	3			6.5	
40480 43240	Bellrock Pero Road Ida Hill Road	West End of Road Washburn Road	Leveque Road Sunbury Road	Local Local	Rural	6 9 6 60	1300	6	Gravel Gravel	67 67		29 28.5
	Beech Nut Road		Bear Creek Road		Rural	6 30	1500	6	Gravel		6.5	28.5
		Mount Chesney Road		Local	Rural			4		66	17	
	Brewer Lake Road	Sunbury Road	Sunbury Road	Local		6 15	800	'1	Gravel	66		32
43675	Larry York Road	Battersea Road	North End of Road	Local	Rural	6 75	400) 4	Gravel	66	17	33
	White Road	Westport Road	Westport Road	Local	Rural	6 8	600	4	Gravel	66	1	33
	Bell Road	Holleford Road	East End of Road	Local	Rural	4 29	400	4	Gravel	65	10	30
	Deerhurst Road	South End of Road	Bellrock Road	Local	Rural	6 43	800	4	Gravel	65		31
	Maple Leaf Road	Opinicon Road	Billy Green Road	Local	Rural	4 178	1800	10	Gravel	64		35.5
40015	Abernathy Road	0.8km East of Ida Hill Road	East End of Road	Local	Rural	4 158	700	4	Gravel	63	1	37

			(Gravern										
Section ID	Road Name	Start	End	Functional Class	Roadside Environment	Minimum Maintenance Standard	AADT	Section Length (m)	Surface Width (m)	Surface Type	Pavement Condition Index (PCI)	RCR	DMI
40555	Bradden Road	North End of Road	Battersea Road	Local	Rural	6	3 24	500	4	Gravel	63	7	36
	Draper Lake Road	Norway Road	North End of Road	Local	Rural		5 55	2900	4	Gravel			34.5
42175	First Lake Road	1.70km North of Bellrock Mill Street	Snider Road	Local	Rural			3700		Gravel	63	7	36.5
42385	Frye Road	1.0km South of Roushorn Road	Roushorn Road	Local	Rural		124	1000	4	Gravel	63	7	37
46255	Trotter Road	Shales Road	North End of Road	Local	Rural		39	500	4	Gravel	63	6	32.5
44620	Nolan Road	Clair Road	North End of Road	Local	Rural		6 9	350	4	Gravel	62	6	33
43285	James Wilson Road	2.00km West of Canoe Lake Road	Canoe Lake Road	Local	Rural		1 90	1000	4	Gravel		5.5	33
44200	Massassauga Road	Perth Road 10	1.40km East of Perth Road 10	Local	Rural	4	1 285	1400	4	Gravel	61	6.5	37
44875	O'Riley Road	Holleford Road	East End of Road	Local	Rural	6	38	600	4	Gravel	61	5	30.5
40120	Anderson Road	Bertrim Lane	1.4km North of Bertrim Lane	Local	Rural	6	56	1400	5	Gravel	60	5	31.5
42130	Firehall Road	Garrett Road	Burridge Road	Local	Rural	6	3 15	1500	4	Gravel	60	5.5	33.5
43780	Lee Road	Westport Road	North End of Road	Local	Rural	4	158	5400	4	Gravel	60	5.5	34.5
46720	Wilson Road	Harrowsmith Road	North End of Road	Local	Rural	6	51	800	6	Gravel	60	7	40
40795	Burns Road	Green Bay Road	North End of Road	Local	Rural		107	3300	4	Gravel	59	6	38
41080	Canoe Lake Road	James Wilson Road	Devil Lake Road	Local	Rural	4		2100	6	Gravel	59	6.5	39
42210	Fitzgerald Road	Westport Road	North End of Road	Local	Rural			500	3	Gravel	59		32.5
44355	Meeks Road	Leveque Road	0.30km East of Leveque Road	Local	Rural		3 7	300	3	Gravel	59		33.5
40105	Anderson Road	2.55km North of Bradshaw Road	Bertrim Lane	Local	Rural		51	2100	5	Gravel	58	4.5	33
44205	Massassauga Road	3.90km East of Perth Road 10	South End of Road	Local	Rural			5700	4	Gravel	58		38.5
40390	Bedford Mills Road	Perth Road 10	Perth Road 10	Local	Rural		6 49	700	5	Gravel		6.5	42
40484	Billy Green Road	Maple Leaf Road	North End of Road	Local	Rural			6000	4	Gravel	57	7	45
40990	Canal Road	Sunbury Road	North End of Road	Local	Rural		1 74	500	5	Gravel	57	6.5	42.5
42625	Green Bay Road	White Lake Road	Burns Road	Local	Rural			5200	6	Gravel	57	5	36
45895	Sonneveld Road	Washburn Road	Sunbury Road	Local	Rural		103	1600	5	Gravel	57		39.5
40900	Burridge Road	Green Bay Road	North End of Road	Local	Rural		151	8200		Gravel	56	5	36.5
41320	Clair Road	Church Road (Bellrock)	Leveque Road	Local	Rural		6 40	3600	4	Gravel	56	6	42
42310	Freeman Road	Loughborough Portland Road	1.05km West of Gould Lake Road	Local	Rural			550	4	Gravel	56		36.5
44785	Old Thirteen Island Road	South End of Road	Westport Road	Local	Rural		51	1600	5	Gravel	56	6	41
42775	Henry Road	Westport Road	1.0km East of Westport Road	Local	Rural		35	1000	4	Gravel	55	5	39
43225	lawah Road	Lee Road	1.50km East of Lee Road	Local	Rural		3 11	1500	5	Gravel	55		42.5
45910	Split Rail Road	South End of Road	Opinicon Road	Local	Rural			500	14	Gravel			45.5
41095	Canoe Lake Road	Devil Lake Road	3.4km South of Westport Road	Local	Rural			3400	6	Gravel	54	5	39.5
41860	Devil Lake Road	Kingsford Lake Road Tobin Road	4.20km East of Kingsford Lake Road	Local	Rural		3 46	4200 1950	5	Gravel	54	5.5 6	42 43.5
	Devil Lake Road Gould Lake Road		Centreville Road North End of Road	Local	Rural		203		10	Gravel	54		
	Harris Road	0.85km North of Freeman Road Battersea Road	1.90km East of Battersea Road	Local	Rural		175 5 5	3300 1900	4	Gravel	54 54		40 46
43330	Johnny Martin Road	Holleford Road	East End of Road	Local	Rural		6 20	900	4	Gravel	53		40.5
43840	Leland Road	1.60km East of Perth Road 10	North Shore Road	Local	Rural			4200	5	Gravel	53		43.5
46225	Tobin Road	West End of Road	Devil Lake Road	Local	Rural		3 11	1000	13	Gravel	53	4.5	39
41545	Cottage Road	West End of Road	Gould Lake Road	Local	Rural			400	4	Gravel	52		44
44050	MacGillivary Road	Billy Green Road	1.50km East of Billy Green Road	Local	Rural		6 40	1500	4	Gravel	52	6	47
44500	Mulville Road	Devil Lake Road	South End of Road	Local	Rural			2400	4	Gravel			44
43660	Lambert Road	Stage Coach Road	East End of Road	Local	Rural			800	6	Gravel	51		48.5
46045	Steve Babcock Road	James Wilson Road	North End of Road	Local	Rural		3 43	350	4	Gravel	51	4	40
46210	Timmerman Road	South End of Road	James Wilson Road	Local	Rural		6 49		3	Gravel		1 2	42
41500	Concession 12	Mulville Road	Westport Road	Local	Rural		6 40	1100		Gravel	50	4	40.5
40660	Bresee Road	South End of Road	Westport Road	Local	Rural			400	4	Gravel	49	3	38.5
43885	Leveque Road	Bellrock Pero Road	North End of Road	Local	Rural		6 79	3550	5	Gravel	49	5	46
45355	Redmond Road	West End of Road	0.25km West of Holleford Road	Local	Rural		6 40	1000	5	Gravel		4	44
41920	Dewitt Road	North End of Road	Burridge Road	Local	Rural			2600	4	Gravel	45		43.5
42610	Green Bay Road	Buck Bay Road	White Lake Road	Local	Rural			5400	5	Gravel	45		49.5
43270	James Wilson Road	Bunker Hill Road	2.00km West of Canoe Lake Road	Local	Rural			5900	4	Gravel	45	4	47
41530	Corkey Road	Latimer Road	North End of Road	Local	Rural			450	4	Gravel	44	3	44
	Hickey Road	Buck Bay Road	East End of Road	Local	Rural		1 87	1200	14	Gravel			55.5
42820	II IICKEY I COAU	IDuck Day Road						11200					

Township of South Fontenac 2022 Road Needs Study

			(Gr	avel Roads)									
Section ID	Road Name	Start	End	Functional Class	Roadside Environment	Minimum Maintenance Standard	AADT		Surface Width (m)	Surface Type	Pavement Condition Index (PCI)		DMI
46090	Sweetman Road	West End of Road	Dewitt Road	Local	Rural	6	2	600	4	Gravel	44	2	40
43405	Keir Road	0.7km West of Duff Road	Duff Road	Local	Rural	4	95	700	2	Gravel	43	5	55
42805	Hewlett Packard Road	North Shore Road	North End of Road	Local	Rural	6	25	800	4	Gravel	42	4	52
40885	Burridge Lake Road	Burridge Road	North End of Road	Local	Rural	6	43	1800	5	Gravel	41	3	48
41875	Devil Lake Road	4.20km East of Kingsford Lake Road	Tobin Road	Local	Rural	6	203	4500	5	Gravel	41	5.5	59
42925	Hinchinbrooke Road North	Desert Lake Road	North End of Road	Local	Rural	6	24	3200	4	Gravel	40	4	54.5
43900	Little Long Lake Road	Bedford Road	Charlie Green Road	Local	Rural	6	45	1800	3	Gravel	39	5	60
45310	Ramparts Road	North End of Road	1.10km North of Battersea Road	Local	Rural	5	172	800	5	Gravel	39	4	56
45325	Ramparts Road	1.10km North of Battersea Road	Battersea Road	Local	Rural	5	172	1100	5	Gravel	37	5	62
42205	Fishing Lake Road	North Shore Road	North End of Road	Local	Rural	6	6	8000	4	Gravel	36	4	59.5
44335	McNiel Road	Burridge Road	Lee Road	Local	Rural	6	2	3100	4	Gravel	35	3	56
43915	Long Swamp Road	2.05km South of Bellrock Road	Bellrock Road	Local	Rural	6	50	2100	4	Gravel	34	1	49
44605	New Road	Westport Road	Green Bay Road	Local	Rural	6	19	500	5	Gravel	34	2	53

APPENDIX D

Pavement Condition Evaluation Forms



FLEXIBLE PAVEMENT CONDITION EVALUATION FORM (MUNICIPALITIES)

io (Stage Co) (Stage Co	ach F	Road)		_		From	: Campl	pell R	load					To:	Rutled	ge R	oad				
0.7	0.7	_(K	(m)		Sı	urve	y Date	:	A	pr-22		Tr	affic	Dire	ction:	В	B (Both E (East	Direction); W (We:	ns); N (N est)	orth); S	ያ (South)	ı;
2150	21501	017			_									C	Class:	С	F: Free [®] Arterial	way, C: C , M: Minor	connectir r Arterial	ng Link, , R: Re	, A: Majo ∉sidential	r
63	63	R	CR:		6.5		<u>-</u>	I	Eval	uated by:	MM/	JB										-
			Severity Distres		Distr	ensity o	ent of	Shoulde	r Distre	ess Manifestion			Severity	y of Distr	ess				nsity of			
								D	4 T	Distance		Right			Left			Right			Left	
2	2)			+			Dominar	it Type	Distress	Slight	Moderate	Severe	Slight	Moderate	Severe	<20	20-50	>50	<20	20-50	>!
oor Very Poor	or Very Poor		ate		Intermittent	Frequent	Extensive	Paved Full		Pavement Edge Paved Shoulder Separation												-
		Slight	Moderate	Severe	Inte	Fre	 	Paved		Cracking							H			\vdash	┢	十
		Siğ	₽	Se	<20	20-50	>50	Partial		Breakup and								·	 			†
estion	tion	1	2	3	1	2	3	Surface		Potholes												1
g		1						Treated		Distortion									 	[†
3		2	<u> </u>	†	<u> </u>		11	Duine and		Pavement Edge												T
s		3			T			Primed		Curb Separation									i '			
ent Edge Breaks	Edge Breaks	1	Х		T	Х																
es & Catchbasins	& Catchbasins	5	T								N	/laintena	ince Ti	reatmei	nt					l		
and Shoving	nd Shoving	3									Exter	nt of Occu	rrence,				F	Extent o	of	1		
rack Rutting		7	<u> </u>						Pave	ment		%]	Shoulder		Occ	currence	e, %	l		
n		3		<u> </u>	<u> </u>		<u> </u>				<10	10-20	20-50]	Onoulaci		<10	10-20	20-50	1		
renches)									1	2	3				1	2	3	1		
dinal	nal ^	0		Х	<u> </u>	Х	<u> </u>	Manual Pa	tching					Manual P	Patching				ļ	l		
erse	e ´	1		Х	<u> </u>	X	<u> </u>	Machine P	atching					Manual S	Spray Patchi	ng			ļ	l		
ent Edge		2		Х	<u> </u>	X		Manual Sp		hing				Manual C					ļ	l		
		3	X	ļ	<u> </u>	Х		Manual Ch	•					Crack Ro	out & Seal					i		
•		4		Х		Х		Machine C	hip Seal					_								
								Fog Seal						1								
								Surface Tr						4								
,								Manual Bu		ıl												
ove):								Crack Rou	t & Seal					J								
								Other Co	omme	nts (e.g. subsect	ions, ad	dditional co	ontracts):	:			<u> </u>					- -
oove):	ve):		-				_			Other Comme					Other Comments (e.g. subsections, additional contracts):							



SURFACE TREATED PAVEMENT CONDITION EVALUATION FORM

1.85							Road 38							oad 38	
	(Kr	n)		S	Surve	ey Date:	Apr-22	Traffic	Direc	ction:	В	B (Both D E (East);	irections) W (West)	; N (North); S	(South);
2150	01017								С	lass:	М	F: Freewa Arterial, M	ay, C: Cor 1: Minor A	nnecting Link, <i>i</i> arterial, R: Res	Դ։ Major idential
55	RCI	R:		6.5			Evaluated by:	MM/JB							
	Sever	ity of Di	istress					Shoulder							
Poor Very Poor	. aht	derate	vere	Intermittent	Frequent	Extensive			10-30 1	eft >30 2		9ht >30 2			
nifestion		-		<20	20-50	>50									
aking	1 2 3		3	1	2	3		Maintenance Treatment fo	or Pavem	nent				of Occurren	>50
ement Edge Break	5	х				х						1		2	3
el Track Rutting	6 7 8 X	х		x	Х		In Situ Recycling	9							
sverse			X X	Х	Х	 x	Manual Chip Se Machine Chip Se	al							
		Х			Х			Seal							
l above):							t her Comments (e.g. su	ubsections, additional contra	acts):						
nn aki	Poor Very Poor ifestion f Cover Aggregate ing es eent Edge Break g and Shoving Track Rutting ion udinal eerse eent Edge	Sever Sever	Severity of D	Severity of Distress	Severity of Distress Densi (Extent	Severity of Distress Density of Distrest (Extent of Occur %)	Severity of Distress CExtent of Occurrence, %)	Severity of Distress	Severity of Distress Continue Continue	Severity of Distress Density of Distress (Extent of Occurrence, %) Foot Very Poor Very Poo	Severity of Distress Density of Distress Extent of Occurrence, %) Poor Very Poor	Severity of Distress Cextent of Occurrence,	Severity of Distress Cextent of Occurrence,	Severity of Distress	Severity of Distress Celerated Occurrence, Severity of Distres



GRAVEL SURFACE PAVEMENT CONDITION EVALUATION FORM

Road No. (Stre	eet): 43900 (Li	ttle Lo	ong L	.ake F	Road	d)	_	Fro	om:	E	Bedford Ro	oad	_	To:		Cł	narlie	Gree	en Ro	ad				
LHRS		km	l			Sec	tion		1.8	km	Distri	ct		Hi	ighw	/ay								
Survey Date	OFFSET 2022 April YEAR MONTH				PCI	R	3	B 9	ENGTH			Traffic Direction	В	S E	N: NOF S: SOL E: EAS	TH DIR RTH BO ITH BO T BOU ST BO	DUND DUND JND	NS						
Project No.	21501017																							
				everity Distres		Dist	ensity ress (curren	Extent						Sev	erity (of Dist	ress				nsity o			
						٦.								Righ	t		Left			Right	[Left	
			Slight	Moderate	Severe	Intermittent	Frequent	Extensive					Slight	Moderate	Severe	Slight	Moderate	Severe	Intermittent	Frequent	Extensive	Intermittent	Frequent	Extensive
Roadway Surface	Distress Manifest	ation	1	2	3	10-20					lder Distre estation	ess	1	2	3	1	2	3	< 20 1	20-50	> 50 3	< 20 1	20-50	
	Loose Gravel Dust	1 2	х					х		Exces	sive Height	t												
Surface Defects	Potholes Breakup	3	 		Х			Х		Pondi	ng													
Surface	Washboard Rutting	5	 	X	Х		X			Overg	rowth													
Deformations	Flat / Reverse Crown Distortion	7	- 		x		<u></u> -	x		Suga	ested Ma	aintenance	Trea	ıtmeı	nt:	<u> </u>	<u>!</u>		<u>I</u>					
Distress comments (Ite	ms not covered above)	•											nated b		MM	/IR								
									•			Evalu	iateu D	y <u>.</u>	IVIIVI	JD				-				

APPENDIX E

Road Network Overview



December 7, 2022

Township of South Frontenac



Report Type: NetworkOverview

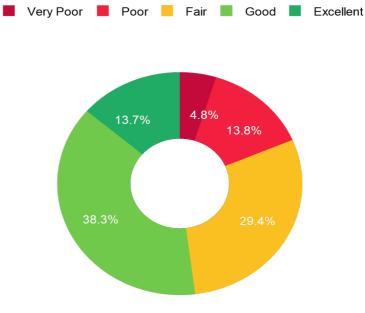
Report Generated by: Roozbeh Rashedi

Network Overview

The Township of South Frontenac has a total of 802 Km of Roads. The network overall condition based on the latest condition assessment data is estimated at 68, representing an overall "Fair" condition. The details of network overview information are as follows.

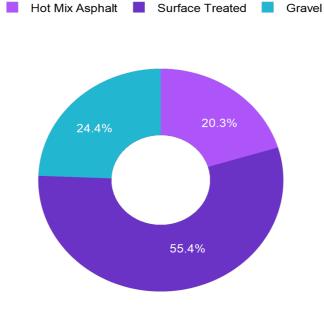
Title	Condition	Condition State
Gravel Overall Condition	57	Fair
HMA Overall Condition	75	Good
ST Overall Condition	71	Good

Network Condition Status



Condition	Length (Km)	Percentage
Very Poor	38.6	4.8%
Poor	110.4	13.8%
Fair	235.8	29.4%
Good	306.8	38.3%
Excellent	110.1	13.7%

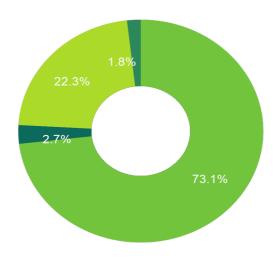
Surface Type Breakdown



Surface Type	Length (Km)	Percentage
Hot Mix Asphalt	162.4	20.3%
Surface Treated	444.0	55.4%
Gravel	195.4	24.4%

Functional Class Breakdown

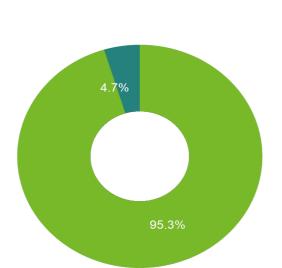




Functional Class	Length (Km)	Percentage
Local	586.2	73.1%
Collector	21.8	2.7%
Minor Arterial	178.9	22.3%
Major Arterial	14.8	1.8%

Rural Urban

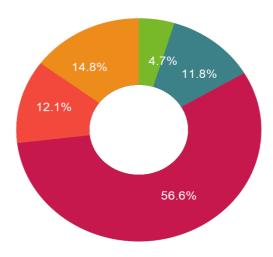
Roadside Environment Breakdown



Roadside Environment	Length (Km)	Percentage
Rural	763.7	95.3%
Urban	38.0	4.7%

MMS Breakdown

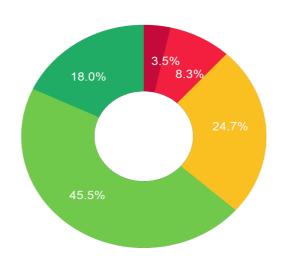




MMS	Length (Km)	Percentage
2	37.6	4.7%
3	94.5	11.8%
4	453.4	56.6%
5	97.2	12.1%
6	119.0	14.8%

Paved State Breakdown

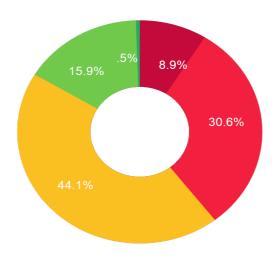




Condition	Length (Km)	Percentage
Very Poor	21.2	3.5%
Poor	50.6	8.3%
Fair	149.6	24.7%
Good	275.6	45.5%
Excellent	109.2	18.0% Page 1 of 1 Date: Dec

Gravel State Breakdown

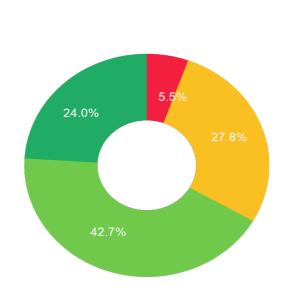




Condition	Length (Km)	Percentage
Very Poor	17.4	8.9%
Poor	59.8	30.6%
Fair	86.2	44.1%
Good	31.1	15.9%
Excellent	0.9	0.5%

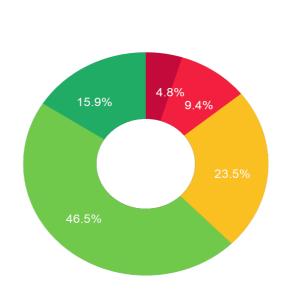
Poor Fair Good Excellent

HMA Condition States



Condition	Length (Km)	Percentage
Poor	9.0	5.5%
Fair	45.1	27.8%
Good	69.4	42.7%
Excellent	38.9	24.0%

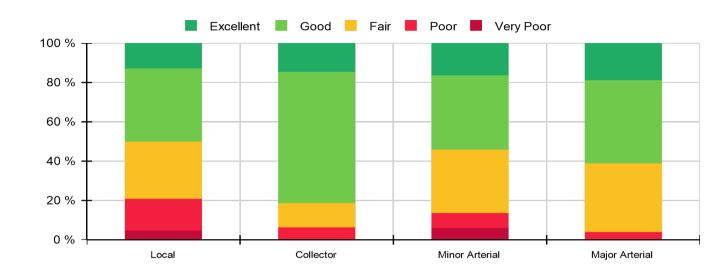
ST Condition States



■ Very Poor ■ Poor ■ Fair ■ Good ■ Excellent

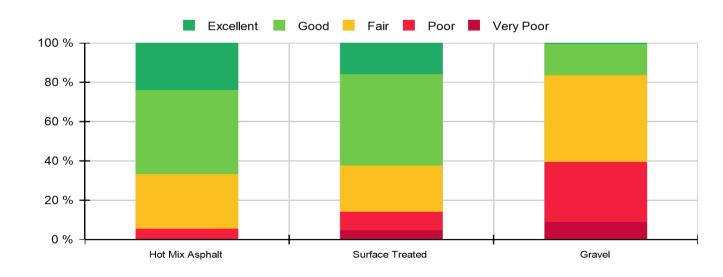
Condition	Length (Km)	Percentage
Very Poor	21.2	4.8%
Poor	41.6	9.4%
Fair	104.5	23.5%
Good	206.3	46.5%
Excellent	70.4	15.9%

Condition Status by Functional Class



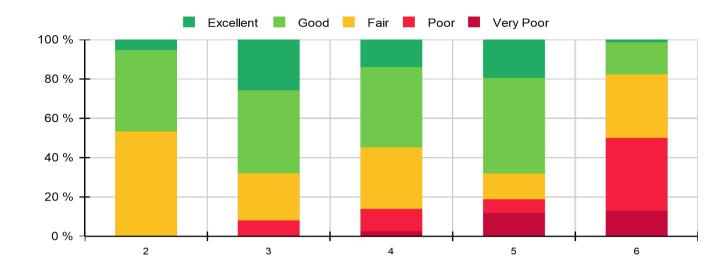
Functional Class	Excellent	Good	Fair	Poor	Very Poor
Local	74.9	218.4	170.3	94.6	28.0
Collector	3.2	14.6	2.7	1.4	0.0
Minor Arterial	29.2	67.6	57.6	13.8	10.7
Major Arterial	2.8	6.3	5.2	0.6	0.0

Condition Status by Surface Type



Surface Type	Excellent	Good	Fair	Poor	Very Poor
Hot Mix Asphalt	38.9	69.4	45.1	9.0	0.0
Surface Treated	70.4	206.3	104.5	41.6	21.2
Gravel	0.9	31.1	86.2	59.8	17.4

Condition Status by MMS



MMS	Excellent	Good	Fair	Poor	Very Poor
2	2.0	15.6	20.1	0.0	0.0
3	24.3	39.8	22.6	7.7	0.0
4	63.4	184.7	141.8	51.9	11.6
5	18.9	47.3	12.7	6.8	11.6
6	1.5	19.4	38.4	44.1	15.5

APPENDIX F

Proposed Treatment Options and Description

Treatment Methods				
Treatment	Description	Unit Cost	Inflation Rate	Cost Estimation Year
ST-Slurry	Slurry Seal	3.50 \$/m²	2.0%	2022
ST-SST	Single Surface Treatment (Chip Seal)	4.00 \$/m²	2.0%	2022
ST-Ovly	One Lift Overlay / Mill & One Lift Overlay	42.58 \$/m²	2.0%	2022
ST-FDR & DST	Full Depth Reclamation (FDR) + Double Surface Treatment	14.00 \$/m²	2.0%	2022
ST-FDR & Ovly	Full Depth Reclamation (FDR) + One lift Overlay	46.72 \$/m²	2.0%	2022
ST-FDR & 20vly	Full Depth Reclamation (FDR) + Two Lift Overlay	89.31 \$/m²	2.0%	2022
ST-FDR & EAS & ST	FDR with Emulsion/Expanded Asphalt Stabilization + Single Surface Treatment	26.50 \$/m²	2.0%	2022
HMA-Crack Seal	Crack Sealing	0.25 \$/m²	2.0%	2022
HMA-Slurry	Slurry Seal	3.50 \$/m²	2.0%	2022
HMA-EnhSurf	Enhanced Thin Surfacings (Microsurfacing, Thin HMA Overlay)	4.50 \$/m²	2.0%	2022
HMA-Enh2Surf	Enhanced Double Thin Surfacings (Cape Seal, Double Microsurfacing)	7.25 \$/m²	2.0%	2022
HMA-Ovly	One Lift Overlay / Mill and One Lift Overlay	42.58 \$/m²	2.0%	2022
HMA-20vly	Two Lift Overlay / Mill and Two Lift Overlay	85.17 \$/m²	2.0%	2022
HMA-FDR & 20vly	Full Depth Reclamation (FDR) + Two Lift Overlay	89.31 \$/m²	2.0%	2022
HMA-FDR & EAS & DST	FDR with Emulsion/Expanded Asphalt Stabilization + Double Surface Treatment	26.50 \$/m²	2.0%	2022
HMA-FDR & EAS & Ovly	FDR with Emulsion/Expanded Asphalt Stabilization + One Lift Overlay	66.24 \$/m²	2.0%	2022
HMA-FDR & EAS & 20vly	FDR with Emulsion/Expanded Asphalt Stabilization + Two Lift Overlay	108.83 \$/m²	2.0%	2022
HMA-FDARR & 20vly	Full depth asphalt removal and replacement (Two Lifts HMA)	91.08 \$/m²	2.0%	2022
HMA-FDARR & 30vly	Full depth asphalt removal and replacement (Three Lifts HMA)	133.67 \$/m²	2.0%	2022
Re-Gravelling (100 mm or 4 in)	Re-Gravelling (100 mm or 4 in)	22,000.00 \$/Km	2.0%	2022
Rehabilitation	Rehabilitation	25000.00 \$/Km	2.0%	2022
Re-Gravelling HT (100 mm or 4 in)	Re-Gravelling in High Traffic (100 mm or 4 in)	22,000.00 \$/Km	2.0%	2022
Rehabilitation HT	Rehabilitation in High Traffic	25,000.00 \$/Km	2.0%	2022

HMA (Paved Roads)

HMA-Crack Seal

Crack Sealing

Crack Sealing is the process of placing specialized materials into cracks in unique configurations to keep water and other matter out of the crack and the underlying pavement layers.



Crack Sealing

HMA-Slurry Slurry Seal

Slurry Seal is mixture of slow setting emulsified asphalt, well graded fine aggregate, mineral filler and water. This treatment is used to fill cracks and seal areas of old pavement, to restore a uniform surface texture, to seal the surface to prevent moisture and air intrusion into the pavement, and to improve skid resistance.



Slurry Seal

HMA-ST

Single Surface Treatment (Chip Seal)

Single Surface Treatment (Chip Seal) is a common type of pavement surfacing construction which involves an application of asphalt binder material (bitumen emulsion) and mineral aggregate (gravel). The emulsion is applied by a pressure distributor, followed immediately by an application of mineral aggregate, and finished by rolling



Surface Treatment (Chip Seal)

HMA-DST

Double Surface Treatment (Chip Seal)

The process for Single Surface Treatment (Chip Seal) is repeated for the second application of emulsion and mineral aggregate (gravel). The first application of aggregate is coarser than the aggregate used in the second application and usually determines the pavement thickness.

HMA-DST SAMI

Double Surface Treatment (Chip Seal) + SAMI

In addition to the Double Surface Treatment, the Stress Absorbing Membrane Interlayer (SAMI) is a geo textile mat that is laid between the surface treatments to strengthen the structure of the road.



SAMI

HMA-EnhSurf

Enhanced Thin Surfacings (Microsurfacing, Thin HMA Overlay)

Microsurfacing is an application of a mixture of polymer-modified asphalt emulsion, mineral aggregate, mineral filler, water, and other additives, properly proportioned, mixed, and spread on a paved surface. Unlike slurry seal, Microsurfacing can be used on high volume roadways to correct wheel path rutting and provide a skid resistant pavement surface.

Thin HMA Overlay is a Hot Mix Asphalt (HMA) overlay of 40 millimeters or less, and is sometimes used when Microsurfacing is not available.



Micro-surfacing

HMA-Enh2Surf

Enhanced Double Thin Surfacings (Double Microsurfacing, Cape Seal)

Double Microsurfacing is an application where the process of Microsurfacing is repeated for a second application.

Cape Seal is an application of a Chip Seal followed by the application of Slurry Seal or Microsurfacing at a later date.

HMA-Ovly

Mill and One Lift Overlay

50mm HMA Overlay with or without milling

HMA-20vly

Mill and Two Lift Overlay

HMA-FDR & 20vly

Full Depth Reclamation (FDR) + Two Lift Overlay

Full Depth Reclamation (FDR) is a process where the full pavement section and a pre-determined portion of the underlying materials are uniformly crushed or pulverized. In this treatment this recycled material is then stabilized by mixing it with a recycling agent and other chemical additives. The recycling agent is commonly asphalt-based emulsion or cold-foamed asphalt, or an emulsified engineered recycling agent. The mixture is then spread and compacted to produce a base layer. Two lifts (typically 50mm each) of Hot Mix Asphalt are applied as a surface material, where the second lift is usually a finer grade of Hot Mix.

HMA-FDR & EAS & DST

FDR with Emulsion/Expanded Asphalt Stabilization + Double Surface Treatment

Full Depth Reclamation (FDR) plus a recycle agent and other additives plus a second application of emulsion and mineral aggregate (gravel)

HMA-FDR & EAS & Ovly

FDR with Emulsion/Expanded Asphalt Stabilization + One Lift Overlay

Full Depth Reclamation (FDR) is a process where the full pavement section and a pre-determined portion of the underlying materials are uniformly crushed or pulverized. In this treatment this recycled material is then stabilized by mixing it with a recycling agent and other chemical additives. The recycling agent is commonly asphalt-based emulsion or cold-foamed asphalt, or an emulsified engineered recycling agent. The mixture is then spread and compacted to produce a base layer. A single lift (typically 50mm) of Hot Mix Asphalt is applied as a surface material.

HMA-FDR & EAS & 20vly

FDR with Emulsion/Expanded Asphalt Stabilization + Two Lift Overlay

Full Depth Reclamation (FDR) is a process where the full pavement section and a pre-determined portion of the underlying materials are uniformly crushed or pulverized. In this treatment this recycled material is then stabilized by mixing it with a recycling agent and other chemical additives. The recycling agent is commonly asphalt-based emulsion or cold-foamed asphalt, or an emulsified engineered recycling agent. The mixture is then spread and compacted to produce a base layer. Two lifts (typically 50mm each) of Hot Mix Asphalt are applied as a surface material, where the second lift is usually a finer grade of Hot Mix.



Expanded Asphalt Stabilization

HMA-FDARR & 20vly

Full depth asphalt removal and replacement (Two Lifts HMA)

This treatment is the complete milling and removal of all asphalt material without recycling, and replacing it with two lifts (typically 50mm each) of Hot Mix Asphalt, where the second lift is usually a finer grade of Hot Mix.

HMA-FDARR & 30vly

Full depth asphalt removal and replacement (Three Lifts HMA)

This treatment is the complete milling and removal of all asphalt material without recycling, and replacing it with three lifts (typically 50mm each) of Hot Mix Asphalt, where the final lift is usually a finer grade of Hot Mix.

HMA-Recon 90HMA

Full Depth Reconstruction (350 Gran B, 150 Gran A, 90 HMA)

Full Depth Reconstruction is the excavation and removal of all road materials down to the sub-base or soil, and then reconstructing it with new materials including 350mm of Granular B, 150mm of Granular A and 90mm of Hot Mix Asphalt, typically made up of 2 lifts where the second lift is a finer grade of Hot Mix. This expensive treatment is used as a last resort where a pavement has completely failed and none of the other treatments are determined to provide an adequate solution.

HMA-Recon 140HMA

Full Depth Reconstruction (350 Gran B, 150 Gran A, 140 HMA)

Full Depth Reconstruction is the excavation and removal of all road materials down to the sub-base or soil, and then reconstructing it with new materials including 350mm of Granular B, 150mm of Granular A and 140mm of Hot Mix Asphalt, typically made up of 2 or 3 lifts where the final lift is a finer grade of Hot Mix. This expensive treatment is used as a last resort where a pavement has completely failed and none of the other treatments are determined to provide an adequate solution.

ST (Surface Treated Roads)

ST-Slurry

Slurry Seal

Slurry Seal is mixture of slow setting emulsified asphalt, well graded fine aggregate, mineral filler and water. This treatment is used to fill cracks and seal areas of old pavement, to restore a uniform surface texture, to seal the surface to prevent moisture and air intrusion into the pavement, and to improve skid resistance.

ST-SST

Single Surface Treatment (Chip Seal)

Single Surface Treatment (Chip Seal) is a common type of pavement surfacing construction which involves an application of asphalt binder material (bitumen emulsion) and mineral aggregate (gravel). The emulsion is applied by a pressure distributor, followed immediately by an application of mineral aggregate, and finished by rolling.

ST-DST

Double Surface Treatment (Chip Seal)

The process for Single Surface Treatment (Chip Seal) is repeated for the second application of emulsion and mineral aggregate (gravel). The first application of aggregate is coarser than the aggregate used in the second application and usually determines the pavement thickness.

ST-DST SAMI

Double Surface Treatment (Chip Seal) & SAMI

In addition to the Double Surface Treatment, the Stress Absorbing Membrane Interlayer (SAMI) is a geo textile mat that is laid between the surface treatments to strengthen the structure of the road.

ST-EnhSurf

Enhanced Thin Surfacings (Microsurfacing, Thin HMA Overlay)

Microsurfacing is an application of a mixture of polymer-modified asphalt emulsion, mineral aggregate, mineral filler, water, and other additives, properly proportioned, mixed, and spread on a paved surface. Unlike slurry seal, Microsurfacing can be used on high volume roadways to correct wheel path rutting and provide a skid resistant pavement surface.

ST-Enh2Surf

Enhanced Double Thin Surfacings (Double Microsurfacing, Cape Seal)

Double Microsurfacing is an application where the process of Microsurfacing is repeated for a second application.

Cape Seal is an application of a Chip Seal followed by the application of Slurry Seal or Microsurfacing at a later date.

ST-Ovly

Mill and One Lift Overlay

50mm HMA Overlay with or without milling

ST-FDR & DST

Full Depth Reclamation (FDR) + Double Surface Treatment

Full Depth Reclamation (FDR) plus a recycle agent and other additives plus a second application of emulsion and mineral aggregate (gravel)

ST-FDR & DST & SAMI

Full Depth Reclamation (FDR) + Double Surface Treatment + SAMI

Full Depth Reclamation (FDR) plus a recycle agent and other additives plus a second application of emulsion and mineral aggregate (gravel), and SAMI

ST-FDR & Ovly

Full Depth Reclamation (FDR) + One lift Overlay

Full Depth Reclamation (FDR) is a process where the full pavement section and a pre-determined portion of the underlying materials are uniformly crushed or pulverized. In this treatment this recycled material is then stabilized by mixing it with a recycling agent and other chemical additives. The recycling agent is commonly asphalt-based emulsion or cold-foamed asphalt, or an emulsified engineered recycling agent. The mixture is then spread and compacted to produce a base layer. A single lift (typically 50mm) of Hot Mix Asphalt is applied as a surface material.

ST-FDR & 20vly

Full Depth Reclamation (FDR) + Two Lift Overlay

Full Depth Reclamation (FDR) is a process where the full pavement section and a pre-determined portion of the underlying materials are uniformly crushed or pulverized. In this treatment this recycled material is then stabilized by mixing it with a recycling agent and other chemical additives. The recycling agent is commonly asphalt-based emulsion or cold-foamed asphalt, or an emulsified engineered recycling agent. The mixture is then spread and compacted to produce a base layer. Two lifts (typically 50mm each) of Hot Mix Asphalt are applied as a surface material, where the second lift is usually a finer grade of Hot Mix.

ST-FDR & EAS & DST

FDR with Emulsion/Expanded Asphalt Stabilization + Double Surface Treatment

Full Depth Reclamation (FDR) plus a recycle agent and other additives plus a second application of emulsion and mineral aggregate (gravel)

ST-Recon & Ovly

Full Depth Reconstruction (350 Gran B, 150 Gran A, 90 HMA)

Full Depth Reconstruction is the excavation and removal of all road materials down to the sub-base or soil, and then reconstructing it with new materials including 350mm of Granular B, 150mm of Granular A and 90mm of Hot Mix Asphalt, typically made up of 2 lifts where the second lift is a finer grade of Hot Mix. This expensive treatment is used as a last resort where a pavement has completely failed and none of the other treatments are determined to provide an adequate solution.

ST-Recon &2 Ovlv

Full Depth Reconstruction (350 Gran B, 150 Gran A, 140 HMA)

Full Depth Reconstruction is the excavation and removal of all road materials down to the sub-base or soil, and then reconstructing it with new materials including 350mm of Granular B, 150mm of Granular A and 140mm of Hot Mix Asphalt, typically made up of 2 or 3 lifts where the final lift is a finer grade of Hot Mix. This expensive treatment is used as a last resort where a pavement has completely failed and none of the other treatments are determined to provide an adequate solution.

APPENDIX G

Scenario 1 (Paved Roads) - Long Term Financial Plan

Scenario Summary

Scenario

Name:	RNS Sc1.2 Paved - LTFP
Description:	Scenario 1 (Paved Roads) - Long Term Financial Plan
Year:	2023

Optimization Settings

Optimization Settings	
Optimization Mode	Standard
Planning Horizon (Years)	10
Include Priorities	Yes
Asset Replacement Value	No
Intervention Coordination	No
Discount Rate	0.00%
Rollover	No
Estimate Current Condition	False
Operational Efficiency	Yes
Condition Variation	10.0%
Project Size Limit	2000

Optimization Objective

Туре	Min/Max	Weight (Sum = 1)	Performance Attribute
Maximize Network Performance (Recommended)	Max	1	NA

LOS Constraints

A 4	-1-1-	D C -	
Accept	abie	Perto	rmance

Name	Perf. Class	Perf. Attribute	Constraint	Violation	Penalty
Major Arterial PCI > 55 Soft	PC4-Major Arterial	PCI	0.0% >= 55	Soft	Extreme
Collector PCI > 50 Soft	PC2-Collector	PCI	>= 50	Soft	Extreme
Minor Arterial PC > 55	PC3-Minor Arterial	PCI	>= 55	Soft	Extreme

Criticality Settings

Characterity Collange	
Functional Class	10
Collector	35
Freeway	0
Local	2
Major Arterial	100
Minor Arterial	70
Minimum Maintenance Standards	6
1	0
2	100
3	65
4	35
5	15
6	0
Roadside Environment	1
Rural	40

Semi-Urban	50
Urban	60
Service Type	0
Commercial	60
Industrial	100
Residential	30
Surface Type	2
Composite	0
Concrete	0
Earth	0
Gravel	30
Hot Mix Asphalt	100
Surface Treated	60
Brick	0
Paver Interlock	0
AADT	5
less than 20	0
20 - 50	10
50 - 100	20
100 - 250	30
250 - 500	45
500 - 1000	60
1000 - 2500	75
2500 - 5000	90
5000 and over	100

Budget Values - RNS Sc1.2 Paved - LTFP

Year	Total Capital Budget	Total Routine Maintenance
2023	6,679,000	300,000
2024	7,370,000	315,000
2025	6,953,000	330,750
2026	7,304,000	347,287
2027	7,671,000	364,651
2028	8,054,350	382,884
2029	8,457,067	402,028
2030	8,879,920	422,130
2031	8,879,920	443,236
2032	8,879,920	465,398

Optimization Result

Scenario Summary

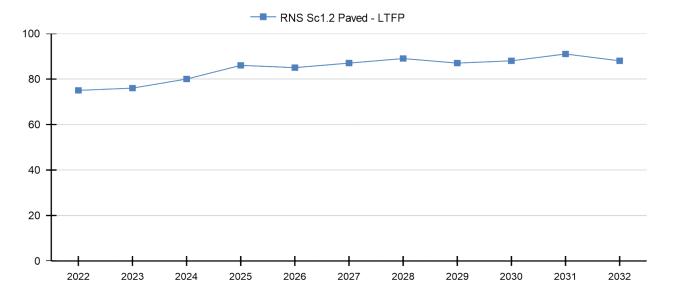
Scenario

Name:	RNS Sc1.2 Paved - LTFP
Description:	Sceanrio 1 (Paved Roads) - Long Term Financial Plan
Year:	2023

Optimization Settings

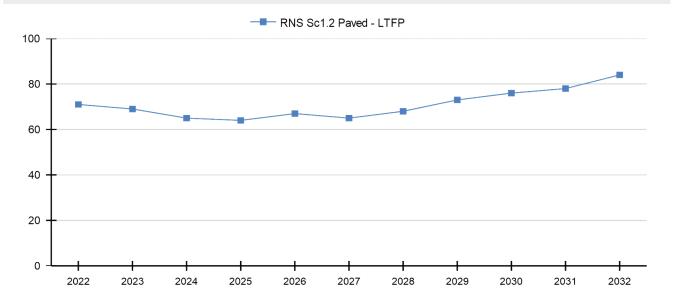
- Pro- 1 - 1 - 1 - 1 - 1 - 1 - 1 - 1 - 1 - 1	
Optimization Mode	Standard
Planning Horizon (Years)	10
Include Priorities	Yes
Asset Replacement Value	No
Estimate Current Condition	False
Operational Efficiency	Yes

HMA PCI Projection



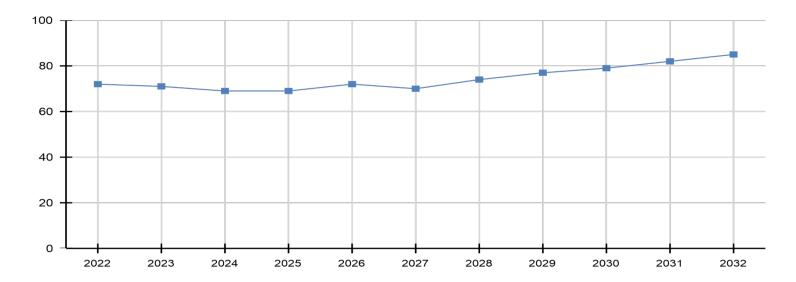
Year	Sc1.2 Paved - LTFF
2022	75
2023	76
2024	80
2025	86
2026	85
2027	87
2028	88
2029	87
2030	88
2031	91
2032	88

ST PCI Projection



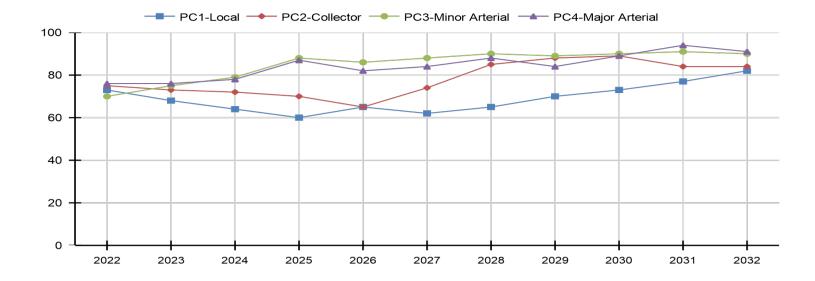
Year	Sc1.2 Paved - LTFP
2022	71
2023	69
2024	65
2025	64
2026	67
2027	65
2028	68
2029	73
2030	76
2031	78
2032	84

Network Condition



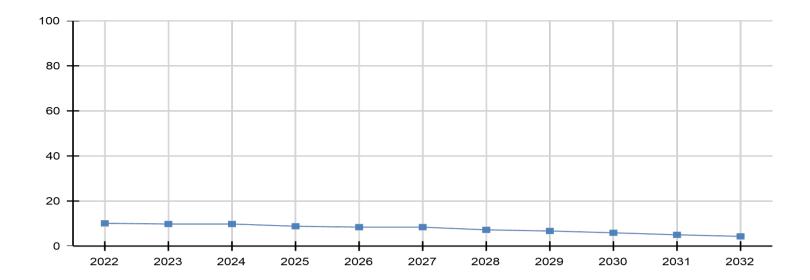
Year	Condition
2022	72
2023	71
2024	69
2025	69
2026	72
2027	70
2028	74
2029	77
2030	79
2031	82
2032	85

Network Condition by Performance Class



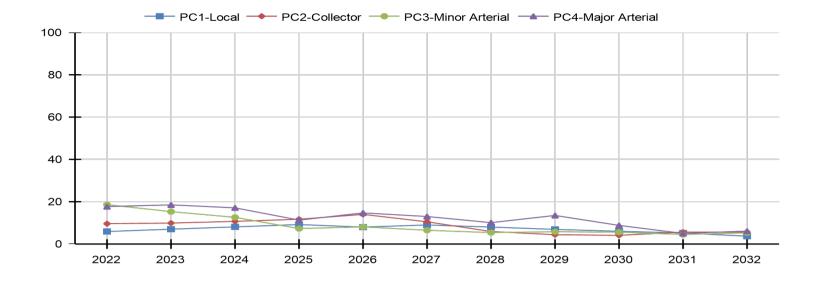
Year	PC1-Local	PC2-Collector	-Minor Arterial	-Major Arterial
2022	73	75	70	76
2023	68	73	75	76
2024	64	72	79	78
2025	60	70	88	87
2026	65	65	86	82
2027	62	74	88	84
2028	65	85	90	88
2029	70	88	89	84
2030	73	89	90	89
2031	77	84	91	94
2032	82	84	90	91

Network Risk Index



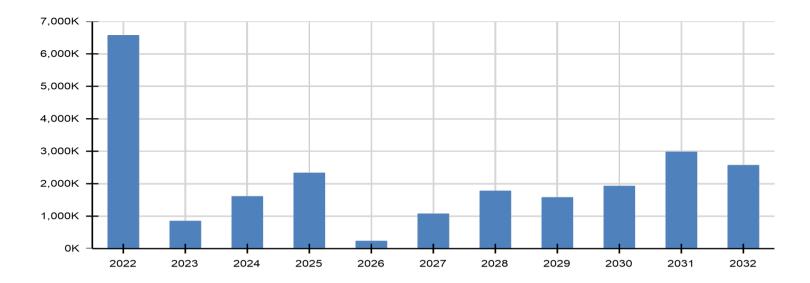
Year	Value
2022	10
2023	10
2024	10
2025	9
2026	8
2027	8
2028	7
2029	7
2030	6
2031	5
2032	4

Network Risk Index by Performance Class



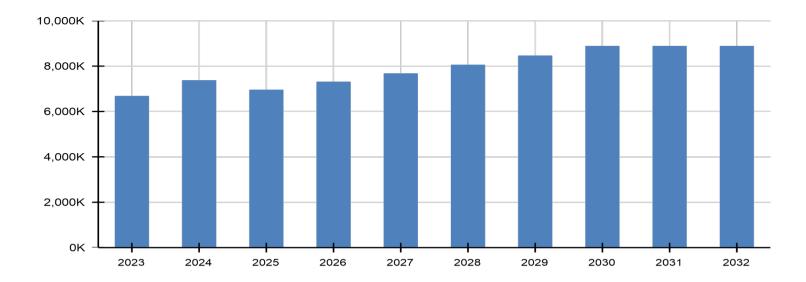
Year	PC1-Local	PC2-Collector	C3-Minor Arteri	C4-Major Arteri
2022	6	10	19	18
2023	7	10	15	19
2024	8	11	13	17
2025	9	12	7	11
2026	8	14	8	15
2027	9	11	7	13
2028	8	6	5	10
2029	7	4	6	14
2030	6	4	6	9
2031	5	6	5	5
2032	4	6	5	6

Deficit Projection



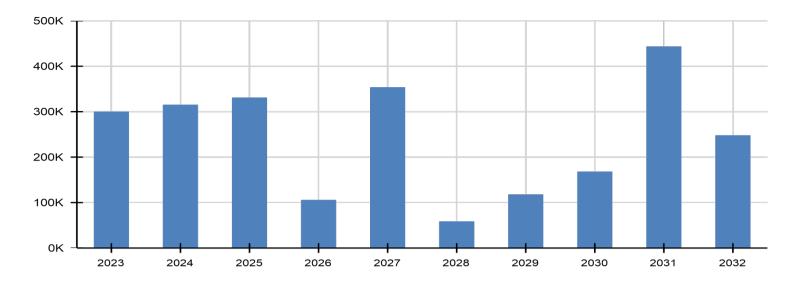
Year	Value
2022	\$6,568,110
2023	\$849,517
2024	\$1,608,042
2025	\$2,330,334
2026	\$233,249
2027	\$1,072,135
2028	\$1,777,558
2029	\$1,577,192
2030	\$1,925,933
2031	\$2,977,888
2032	\$2,568,193

Capital Expenditure



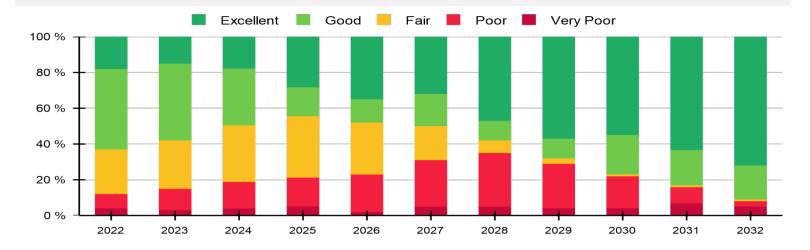
Year	Value
2023	\$6,678,278
2024	\$7,369,683
2025	\$6,951,541
2026	\$7,303,502
2027	\$7,669,649
2028	\$8,052,993
2029	\$8,456,914
2030	\$8,878,932
2031	\$8,878,283
2032	\$8,879,496

Maintenance Expenditure

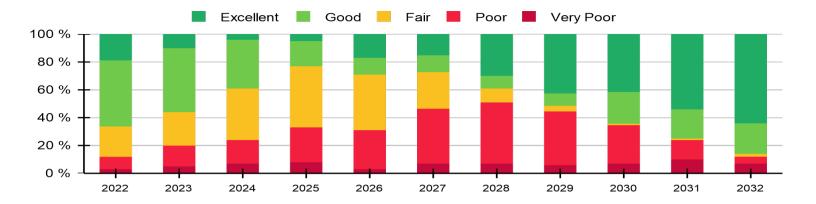


Year	Value
2023	\$299,935
2024	\$314,992
2025	\$330,733
2026	\$105,454
2027	\$353,451
2028	\$58,337
2029	\$117,499
2030	\$167,757
2031	\$443,148
2032	\$247,648

Network Condition Distribution

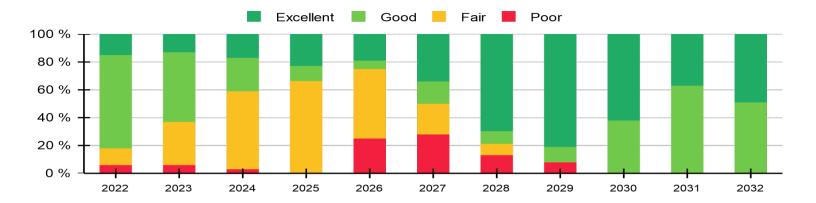


Year	Excellent	Good	Fair	Poor	Very Poor
2022	18%	45%	25%	8%	4%
2023	15%	43%	27%	12%	3%
2024	18%	32%	32%	15%	4%
2025	28%	16%	34%	16%	5%
2026	35%	13%	29%	21%	2%
2027	32%	18%	19%	26%	5%
2028	47%	11%	7%	30%	5%
2029	57%	11%	3%	25%	4%
2030	55%	22%	1%	18%	4%
2031	64%	20%	1%	9%	7%
2032	72%	19%	1%	3%	5%



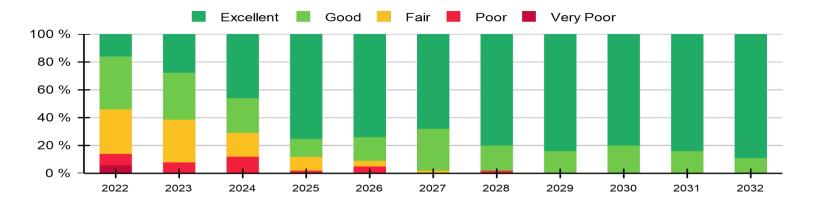
Year	Excellent	Good	Fair	Poor	Very Poor
2022	19%	48%	22%	9%	3%
2023	10%	46%	24%	15%	5%
2024	4%	35%	37%	17%	7%
2025	5%	18%	44%	25%	8%
2026	17%	12%	40%	28%	3%
2027	15%	12%	26%	39%	7%
2028	30%	9%	10%	44%	7%
2029	43%	9%	4%	39%	6%
2030	42%	23%	1%	28%	7%
2031	54%	21%	1%	14%	10%
2032	64%	22%	2%	5%	7%

PC2-Collector Condition Distribution



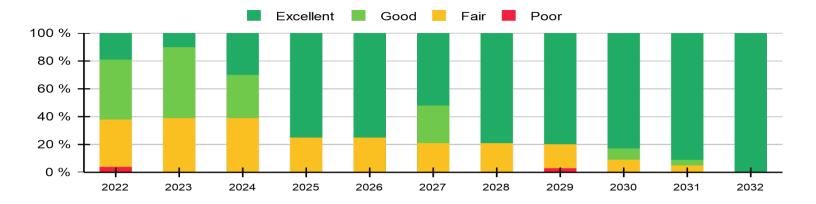
Year	Excellent	Good	Fair	Poor
2022	15%	67%	12%	6%
2023	13%	50%	31%	6%
2024	17%	24%	56%	3%
2025	23%	11%	67%	0%
2026	19%	6%	50%	25%
2027	34%	16%	22%	28%
2028	69%	9%	8%	13%
2029	81%	11%	0%	8%
2030	62%	38%	0%	0%
2031	37%	63%	0%	0%
2032	49%	51%	0%	0%

PC3-Minor Arterial Condition Distribution



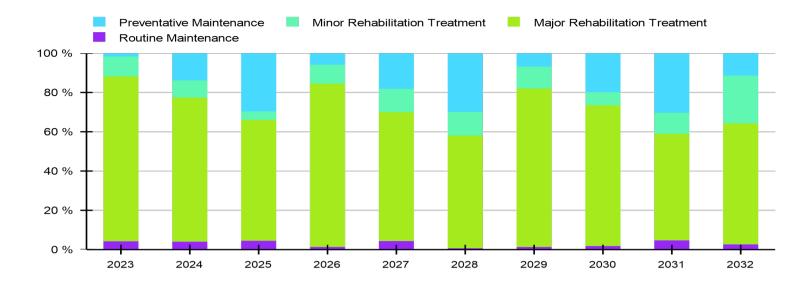
Year	Excellent	Good	Fair	Poor	Very Poor
2022	16%	38%	32%	8%	6%
2023	28%	34%	31%	8%	0%
2024	46%	25%	17%	12%	0%
2025	76%	13%	10%	2%	0%
2026	74%	17%	4%	5%	0%
2027	68%	30%	2%	0%	0%
2028	80%	18%	0%	2%	0%
2029	84%	16%	0%	0%	0%
2030	80%	20%	0%	0%	0%
2031	84%	16%	0%	0%	0%
2032	89%	11%	0%	0%	0%

PC4-Major Arterial Condition Distribution



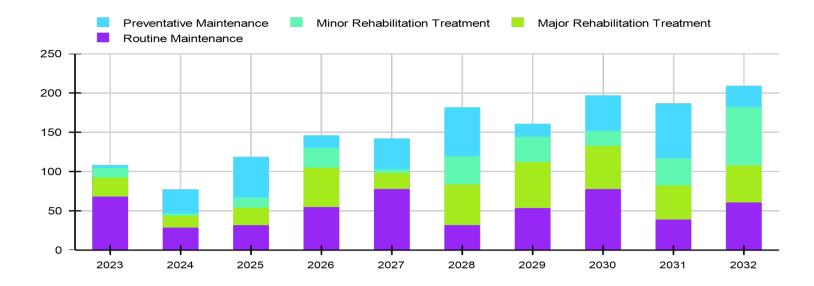
Year	Excellent	Good	Fair	Poor
2022	19%	43%	34%	4%
2023	10%	51%	39%	0%
2024	30%	31%	39%	0%
2025	75%	0%	25%	0%
2026	75%	0%	25%	0%
2027	52%	27%	21%	0%
2028	79%	0%	21%	0%
2029	79%	0%	17%	3%
2030	82%	8%	9%	0%
2031	91%	4%	5%	0%
2032	100%	0%	0%	0%

Capital Expenditure by Treatment Type



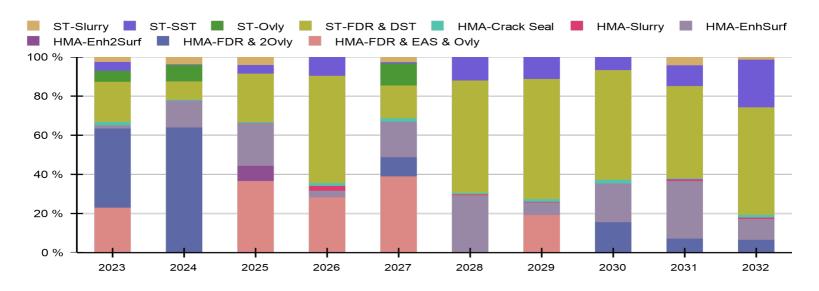
Total	Routine Maintenance	Major Rehabilitation	Minor Rehabilitation	Preventative Maintenance	Year
\$6,978,213	\$299,935	\$5,856,381	\$706,940	\$114,957	2023
\$7,684,675	\$314,992	\$5,637,697	\$670,856	\$1,061,130	2024
\$7,282,274	\$330,733	\$4,474,371	\$320,740	\$2,156,430	2025
\$7,408,956	\$105,454	\$6,158,292	\$709,707	\$435,503	2026
\$8,023,100	\$353,451	\$5,258,739	\$958,856	\$1,452,054	2027
\$8,111,330	\$58,337	\$4,656,569	\$971,653	\$2,424,771	2028
\$8,574,413	\$117,499	\$6,913,351	\$964,735	\$578,828	2029
\$9,046,689	\$167,757	\$6,480,841	\$606,638	\$1,791,453	2030
\$9,321,431	\$443,148	\$5,056,481	\$990,971	\$2,830,831	2031
\$9,127,144	\$247,648	\$5,615,327	\$2,224,470	\$1,039,699	2032
\$81,558,225	\$2,438,954	\$56,108,049	\$9,125,566	\$13,885,656	Total

Project Size by Treatment Type (Km)



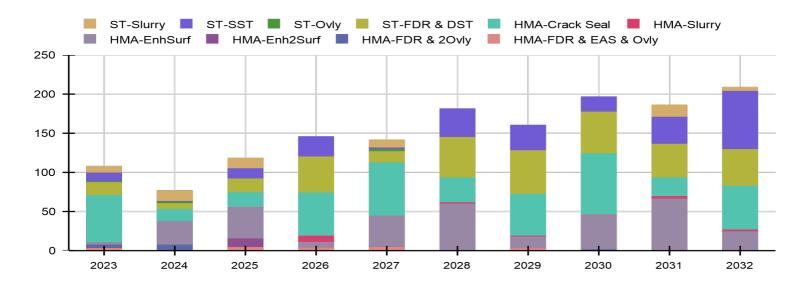
Year	Preventative Maintenance	Minor Rehabilitation	Major Rehabilitation	Routine Maintenance	Total
2023	3.15	12.50	24.00	68.32	107.97
2024	30.10	2.95	15.15	28.68	76.88
2025	51.25	12.90	22.45	31.75	118.35
2026	15.45	25.43	49.95	55.04	145.87
2027	38.80	4.80	20.24	77.90	141.74
2028	61.80	36.10	51.60	31.94	181.44
2029	16.13	32.13	58.65	53.59	160.50
2030	44.95	19.00	55.05	77.75	196.75
2031	69.30	34.70	43.38	39.02	186.40
2032	26.54	74.33	47.40	60.60	208.87
Total	357.47	254.84	387.87	524.59	1,524.77

Capital Expenditure by Treatment Method



Treatment	2023	2024	2025	2026	2027	2028	2029	2030	2031	2032	Total
ST-Slurry	\$177,730	\$287,889	\$296,264	\$0	\$210,262	\$0	\$0	\$0	\$391,955	\$121,915	\$1,486,015
ST-SST	\$311,712	\$19,643	\$320,740	\$709,707	\$53,879	\$971,653	\$964,735	\$606,638	\$990,971	\$2,224,470	\$7,174,148
ST-Ovly	\$395,228	\$651,213	\$0	\$0	\$904,976	\$0	\$0	\$0	\$0	\$0	\$1,951,417
ST-FDR & DST	\$1,428,000	\$719,541	\$1,803,183	\$4,061,058	\$1,339,747	\$4,656,569	\$5,262,221	\$5,068,188	\$4,386,193	\$5,013,285	\$33,737,985
HMA-Crack Seal	\$122,205	\$27,102	\$34,468	\$105,454	\$143,188	\$58,337	\$117,499	\$167,757	\$51,193	\$125,733	\$952,936
HMA-Slurry	\$1,125	\$0	\$8,357	\$188,668	\$0	\$40,657	\$29,510	\$9,227	\$87,421	\$65,149	\$430,114
HMA-EnhSurf	\$113,832	\$1,061,130	\$1,584,967	\$246,835	\$1,452,054	\$2,384,114	\$549,319	\$1,782,226	\$2,743,410	\$974,549	\$12,892,436
HMA-Enh2Surf	\$0	\$0	\$563,106	\$0	\$0	\$0	\$0	\$0	\$0	\$0	\$563,106
HMA-FDR & 20vly	\$2,820,338	\$4,918,156	\$0	\$0	\$788,844	\$0	\$0	\$1,412,652	\$670,288	\$602,042	\$11,212,320
HMA-FDR & EAS & Ovly	\$1,608,042	\$0	\$2,671,188	\$2,097,234	\$3,130,149	\$0	\$1,651,130	\$0	\$0	\$0	\$11,157,743
Total	\$6,978,212	\$7,684,674	\$7,282,273	\$7,408,956	\$8,023,099	\$8,111,330	\$8,574,414	\$9,046,688	\$9,321,431	\$9,127,143	\$81,558,220

Project Size by Treatment Method (Km)



Treatment	2023	2024	2025	2026	2027	2028	2029	2030	2031	2032	Total
ST-Slurry	7.97	13.25	13.05	0.00	9.80	0.00	0.00	0.00	15.20	4.75	64.02
ST-SST	11.20	0.85	12.90	25.43	2.05	36.10	32.13	19.00	34.70	74.33	248.69
ST-Ovly	1.30	2.10	0.00	0.00	2.75	0.00	0.00	0.00	0.00	0.00	6.15
ST-FDR & DST	16.30	7.25	17.70	46.05	14.25	51.60	55.55	53.35	42.72	46.70	351.47
HMA-Crack Seal	60.35	15.43	18.70	55.04	68.10	31.94	53.59	77.75	23.82	55.85	460.57
HMA-Slurry	0.05	0.00	0.30	8.10	0.00	1.65	1.28	0.30	3.50	2.50	17.68
HMA-EnhSurf	3.10	30.10	40.05	7.35	38.80	60.15	14.85	44.65	65.80	24.04	328.89
HMA-Enh2Surf	0.00	0.00	10.90	0.00	0.00	0.00	0.00	0.00	0.00	0.00	10.90
HMA-FDR & 20vly	4.30	7.90	0.00	0.00	0.64	0.00	0.00	1.70	0.66	0.70	15.90
HMA-FDR & EAS & Ovly	3.40	0.00	4.75	3.90	5.35	0.00	3.10	0.00	0.00	0.00	20.50
Total	107.97	76.88	118.35	145.87	141.74	181.44	160.50	196.75	186.40	208.87	1,524.77

Asset ID Name	Start Position	End Position	Surface Type	Length (m)	ntervention Year	Condition	Criticality Ri	sk TreatmentType	Applied Treatment	Budgeted Cost
40615 Bradshaw Road	Road 38	Bob's Lake Road	Hot Mix Asphalt	900	2023	77.69	29	5.3 Routine Maintenance	HMA-Crack Seal	\$1,575.00
45220 Railton Road	Murvale Road	Stage Coach Road	Surface Treated	1800	2023	83.21	39.4	5.5 Routine Maintenance	ST-Slurry	\$44,100.00
58820 Yarker Road 4	Camden Portland Boundary Road	Wilton Road 18	Hot Mix Asphalt	3750	2023	79.83	71	11.9 Routine Maintenance	HMA-Crack Seal	\$9,375.00
54335 Perth Road 10	3.90km North of Perth Road Crescent	4.10km North of Perth Road Crescent	Hot Mix Asphalt	200	2023	79.83	71	11.9 Routine Maintenance	HMA-Crack Seal	\$350.00
50625 Battersea Road 53185 Desert Lake Road	Burnt Hills Road 1.90km West of Bedford Road	1.70km North of Burnt Hills Road 1.70km West of Bedford Road	Surface Treated Surface Treated	1700 200	2023 2023	34.75 75.04	49 49	36.8 Major Rehabilitation Treatment 10.1 Minor Rehabilitation Treatment	ST-FDR & DST ST-SST	\$145,656.00 \$4,896.00
58750 Wilton Road 18	0.37km West of Road 38	0.12km West of Road 38	Hot Mix Asphalt	250	2023	87.57	87.5	9 Routine Maintenance	HMA-Crack Seal	\$531.25
51920 Bellrock Road	Bellrock Mill Street	Long Swamp Road	Hot Mix Asphalt	2100	2023	83.77	71	9.6 Routine Maintenance	HMA-Crack Seal	\$5,250.00
54795 Perth Road 10	0.85km North of McComish Lane	6.00km North of McComish Lane	Hot Mix Asphalt	5150	2023	79.83	71	11.9 Routine Maintenance	HMA-Crack Seal	\$9,012.50
58775 Wilton Road 18 52840 Desert Lake Road	0.12km West of Road 38 Bauder Drive	Road 38 Deyos Road	Hot Mix Asphalt Surface Treated	120 2200	2023 2023	82.6 80.03	87.5 49	12.6 Routine Maintenance 8.1 Minor Rehabilitation Treatment	HMA-Crack Seal ST-SST	\$330.00 \$62,832.00
54790 Perth Road 10	McComish Lane	0.85km North of McComish Lane	Hot Mix Asphalt	850	2023	83.77	71	9.6 Routine Maintenance	HMA-Crack Seal	\$1,445.00
53400 Harrowsmith Road	Road 38	0.45km East of Road 38	Hot Mix Asphalt	450	2023	78.32	87.5	15.8 Routine Maintenance	HMA-Crack Seal	\$753.75
56290 Rutledge Road	Wheatley Street	Storm Haven Lane	Hot Mix Asphalt	1100	2023	78.32	89.6	16.1 Routine Maintenance	HMA-Crack Seal	\$2,860.00
51230 Bedford Road 56060 Rutledge Road	1.2km North of Freeman Road Loughborough Portland Road	1.5km North of Freeman Road 0.13km West of Sydenham Church Street	Hot Mix Asphalt Hot Mix Asphalt	300 1400	2023 2023	79.83 87.76	60.4 76.2	10.1 Routine Maintenance 7.7 Routine Maintenance	HMA-Crack Seal HMA-Crack Seal	\$600.00 \$2,450.00
53300 Desert Lake Road	1.70km West of Bedford Road	Bedford Road	Surface Treated	1700	2023	70.1	45.8	11.4 Minor Rehabilitation Treatment	ST-SST	\$48,552.00
45265 Railton Road	Sydenham Road	0.05km East of Sydenham Road	Hot Mix Asphalt	50	2023	84.78	45.8	5.8 Preventative Maintenance	HMA-Slurry	\$1,124.55
53645 Perth Road 10	Spooner Road	Moreland Dixon Road	Hot Mix Asphalt	5400	2023	75.1	85	17.6 Routine Maintenance	HMA-Crack Seal	\$12,150.00
52610 Desert Lake Road 57325 Sydenham Road	0.15km West of High Falls Road Horning Road	0.15km East of High Falls Road 2.00km North of Horning Road	Surface Treated Hot Mix Asphalt	300 2000	2023 2023	85.04 82.88	52.1 85	6.4 Minor Rehabilitation Treatment 12.1 Routine Maintenance	ST-SST HMA-Crack Seal	\$8,568.00 \$4,500.00
43975 Loughborough Portland Road	Harrowsmith Road	Alton Road	Surface Treated	1400	2023	38.94	45.6	31.2 Major Rehabilitation Treatment	ST-FDR & DST	\$119,952.00
45100 Point Road	Wheatley Street	East End of Road	Hot Mix Asphalt	250	2023	77.03	21.7	4.1 Routine Maintenance	HMA-Crack Seal	\$650.00
43495 Kingston Road	Road 38	Harrowsmith Road	Hot Mix Asphalt	300	2023	78.41	27.9	5 Routine Maintenance	HMA-Crack Seal	\$525.00
42445 George Street 52495 Desert Lake Road	Sydenham Mill Street Road 38	Wheatley Street 0.15km West of High Falls Road	Hot Mix Asphalt Surface Treated	150 2950	2023 2023	87.76 34.75	76.9 52.1	7.8 Routine Maintenance 39.1 Major Rehabilitation Treatment	HMA-Crack Seal ST-FDR & DST	\$292.50 \$252,756.00
50750 Battersea Road	2.30km North of Burnt Hills Road	4.50km North of Burnt Hills Road	Surface Treated	2200	2023	24.36	49	40.4 Major Rehabilitation Treatment	ST-FDR & DST	\$219,912.00
50250 Battersea Road	Sunbury Road	Larry York Road	Hot Mix Asphalt	5200	2023	83.77	74.2	10 Routine Maintenance	HMA-Crack Seal	\$8,710.00
42685 Greenfield Road	Perth Road 10	0.77km East of Perth Road 10	Surface Treated	770	2023	77.08	28.8	5.4 Routine Maintenance	ST-Slurry	\$16,170.00
54460 Perth Road 10 40000 Abernathy Road	9.60km North of Perth Road Crescent Ida Hill Road	Roushorn Road 0.8km East of Ida Hill Road	Hot Mix Asphalt Surface Treated	1200 800	2023 2023	83.77 72.36	71 22.5	9.6 Routine Maintenance 5.1 Minor Rehabilitation Treatment	HMA-Crack Seal ST-SST	\$2,070.00 \$19,584.00
57440 Sydenham Road	Orser Road	1.45km North of Keeley Road	Hot Mix Asphalt	5250	2023	75.1	82.9	17.2 Routine Maintenance	HMA-Crack Seal	\$11,812.50
45280 Railton Road	0.05km East of Sydenham Road	Cliffside Drive	Surface Treated	2900	2023	77.74	45.6	8.4 Routine Maintenance	ST-Slurry	\$64,960.00
56405 Rutledge Road	Storm Haven Lane	2.20km East of Sydenham Road	Hot Mix Asphalt	2750	2023	82.88	74.2	10.5 Routine Maintenance	HMA-Crack Seal	\$6,256.25
55715 Road 38 54565 Perth Road 10	Desert Lake Road Roushorn Road	0.80km North of Snider Road Clear Lake Road	Hot Mix Asphalt Hot Mix Asphalt	3100 500	2023 2023	78.69 83.77	82.9 71	14.7 Preventative Maintenance 9.6 Routine Maintenance	HMA-EnhSurf HMA-Crack Seal	\$113,832.00 \$875.00
57555 Sydenham Road	1.45km North of Keeley Road	Rutledge Road	Hot Mix Asphalt	350	2023	78.69	82.9	14.7 Routine Maintenance	HMA-Crack Seal	\$787.50
42460 George Street	Wheatley Street	Portland Avenue	Hot Mix Asphalt	200	2023	82.88	76.9	10.9 Routine Maintenance	HMA-Crack Seal	\$445.00
51575 Bedford Road	Salmon Lake Road	1.00km North of Salmon Lake Road	Surface Treated	1000	2023	70.1	50.8	12.6 Minor Rehabilitation Treatment	ST-SST	\$24,480.00
51805 Bellrock Road 56175 Rutledge Road	West End of Road 0.13km West of Sydenham Church Street	Bellrock Mill Street Wheatley Street	Hot Mix Asphalt Hot Mix Asphalt	3350 550	2023 2023	78.69 82.6	81.2 89.6	14.4 Routine Maintenance 12.9 Routine Maintenance	HMA-Crack Seal HMA-Crack Seal	\$5,695.00 \$1,375.00
41110 Canoe Lake Road	3.0km South of Westport Road	3.4km South of Westport Road	Hot Mix Asphalt	350	2023	77.69	25.8	4.8 Routine Maintenance	HMA-Crack Seal	\$525.00
50125 Battersea Road	Moreland Dixon Road	Sunbury Road	Hot Mix Asphalt	500	2023	87.57	87.5	9 Routine Maintenance	HMA-Crack Seal	\$912.50
58725 Wilton Road 18	0.65km West of Road 38	0.37km West of Road 38	Hot Mix Asphalt	280	2023	78.32	87.5	15.8 Routine Maintenance	HMA-Crack Seal	\$840.00
50675 Battersea Road 40855 Burnt Hills Road	1.70km North of Burnt Hills Road 5.0km East of Battersea Road	2.30km North of Burnt Hills Road 0.61km West of Carrying Place Road	Surface Treated Surface Treated	600 1000	2023 2023	38.61 77.08	62.3 28.8	42.9 Major Rehabilitation Treatment 5.4 Routine Maintenance	ST-FDR & DST ST-Slurry	\$51,408.00 \$21,000.00
53070 Desert Lake Road	2.55km West of Bedford Road	1.90km West of Bedford Road	Surface Treated	650	2023	77.08	49	12.2 Minor Rehabilitation Treatment	ST-SST	\$18,564.00
51000 Bedford Road	Portland Avenue	Alton Road	Hot Mix Asphalt	1000	2023	82.88	76.9	10.9 Routine Maintenance	HMA-Crack Seal	\$2,000.00
51690 Bedford Road	1.00km North of Salmon Lake Road	Desert Lake Road	Surface Treated	3600	2023	42.66	50.8	31.6 Major Rehabilitation Treatment	ST-FDR & DST	\$308,448.00
45700 Verona Sand Road 43180 Holmes Road	McMahon Drive Lakefield Drive	Road 38 Davidson Road	Hot Mix Asphalt Surface Treated	250 1500	2023 2023	79.87 77.08	32.9 31.9	5.5 Routine Maintenance 6 Routine Maintenance	HMA-Crack Seal ST-Slurry	\$418.75 \$31,500.00
57210 Sydenham Mill Street	Rutledge Road	George Street	Hot Mix Asphalt	400	2023	78.69	70.6	12.5 Routine Maintenance	HMA-Crack Seal	\$890.00
46180 Sydenham William Street	Rutledge Road	Sydenham Mill Street	Hot Mix Asphalt	500	2023	86.05	44.8	5.2 Routine Maintenance	HMA-Crack Seal	\$975.00
52955 Desert Lake Road	Deyos Road	Holleford Road	Surface Treated	2800	2023	75.04	49	10.1 Minor Rehabilitation Treatment	ST-SST	\$79,968.00
52725 Desert Lake Road	0.15km East of High Falls Road	Bauder Drive	Surface Treated	1550	2023	75.04	49	10.1 Minor Rehabilitation Treatment	ST-SST	\$44,268.00
58590 Wilton Road 18 56635 Sunbury Road	3.6km West of Yarker Road 4 Battersea Road	Yarker Road 4 0.60km West of Factory Road	Hot Mix Asphalt Hot Mix Asphalt	3600 3400	2023 2023	76.48 43.32	71 71	13.9 Routine Maintenance 43.4 Major Rehabilitation Treatment	HMA-Crack Seal HMA-FDR & EAS & Ovl	\$6,030.00 tly \$1,608,042.24
53415 Harrowsmith Road	0.45km East of Road 38	Loughborough Portland Road	Hot Mix Asphalt	3200	2023	78.69	74.2	13.1 Routine Maintenance	HMA-Crack Seal	\$8,000.00
50000 Battersea Road	4.30km South of Moreland Dixon Road	Moreland Dixon Road	Hot Mix Asphalt	4300	2023	43.75	74.2	44.8 Major Rehabilitation Treatment	HMA-FDR & 20vly	\$2,820,338.35
51115 Bedford Road 54450 Perth Road 10	Alton Road 4.10km North of Perth Road Crescent	Freeman Road 9.60km North of Perth Road Crescent	Surface Treated	3850 5500	2023 2023	31.08 76.48	57.1 71	44.4 Major Rehabilitation Treatment 13.9 Routine Maintenance	ST-FDR & DST HMA-Crack Seal	\$329,868.00 \$9,625.00
55830 Road 38	0.80km North of Snider Road	Piccadilly Road	Hot Mix Asphalt Hot Mix Asphalt	750	2023	78.69	82.9	14.7 Routine Maintenance	HMA-Crack Seal	\$1,312.50
56980 Sunbury Road	Brewer Lake Road	1.30km East of Brewer Lake Road	Surface Treated	1300	2023	60.46	67.7	25 Minor Rehabilitation Treatment	ST-Ovly	\$395,227.56
40525 Boyce Road	0.7km West of Road 38	Road 38	Hot Mix Asphalt	680	2024	83.45	32.1	4.4 Routine Maintenance	HMA-Crack Seal	\$972.77
53990 Perth Road 10	North Shore Crescent	Perth Road Crescent	Hot Mix Asphalt	5300	2024	87.76	74.2	7.5 Routine Maintenance	HMA-Crack Seal	\$9,236.15
58935 Yarker Road 4 45505 Rosedale Road	Wilton Road 18 Alton Road	Road 38 Freeman Road	Hot Mix Asphalt Surface Treated	2050 1350	2024 2024	52.3 77.08	71 28.8	33.4 Major Rehabilitation Treatment 5.4 Routine Maintenance	HMA-FDR & 20vly ST-Slurry	\$1,276,230.43 \$29,495.34
40465 Bellrock Pepper Street	Bellrock Road	First Lake Road	Hot Mix Asphalt	100	2024	81.3	12.9	2 Routine Maintenance	HMA-Crack Seal	\$78.03
54335 Perth Road 10	3.90km North of Perth Road Crescent	4.10km North of Perth Road Crescent	Hot Mix Asphalt	200	2024	76.48	71	13.9 Preventative Maintenance	HMA-EnhSurf	\$6,554.52
57095 Sunbury Road	Hitchcock Drive	Brewer Lake Road	Surface Treated	1400	2024	60.46	67.7	25 Minor Rehabilitation Treatment	ST-Ovly	\$434,142.27
41950 Deyos Road 45010 Peters Road	Desert Lake Road Harrowsmith Road	Morey Lane East End of Road	Surface Treated Surface Treated	1100 300	2024 2024	77.08 67.66	22.5 11.7	4.2 Routine Maintenance 3.2 Minor Rehabilitation Treatment	ST-Slurry ST-SST	\$16,022.16 \$4,993.92
53400 Harrowsmith Road	Road 38	0.45km East of Road 38	Hot Mix Asphalt	450	2024	74.65	87.5	18.4 Preventative Maintenance	HMA-EnhSurf	\$14,115.63
42970 Holleford Road	Road 38	0.15km East of Road 38	Hot Mix Asphalt	150	2024	83.2	32.9	4.6 Routine Maintenance	HMA-Crack Seal	\$312.12
56520 Rutledge Road	2.20km East of Sydenham Road	Perth Road 10	Hot Mix Asphalt	5850	2024	52.3	71	33.4 Major Rehabilitation Treatment	HMA-FDR & 20vly	\$3,641,925.87
58015 Westport Road 53530 Moreland Dixon Road	0.20km East of Burridge Road Perth Road 10	1.10km East of Lee Road Battersea Road	Surface Treated Hot Mix Asphalt	2500 4150	2024 2024	46.88 67.27	54 71	29.7 Major Rehabilitation Treatment 20.1 Preventative Maintenance	ST-FDR & DST HMA-EnhSurf	\$254,898.00 \$130,177.45
53645 Perth Road 10	Spooner Road	Moreland Dixon Road	Hot Mix Asphalt	5400	2024	72.04	85	19.8 Preventative Maintenance	HMA-EnhSurf	\$227,535.48
54220 Perth Road 10	1.40km North of Perth Road Crescent	3.90km North of Perth Road Crescent	Hot Mix Asphalt	2500	2024	69.09	71	18.5 Preventative Maintenance	HMA-EnhSurf	\$81,931.50
46330 Verona Street	Verona Sand Road	North End of Road	Hot Mix Asphalt	900	2024	75.7	24.8	5 Routine Maintenance	HMA-Crack Seal	\$1,404.54
44065 Main Street	Bellrock Road	Bellrock Mill Street	Hot Mix Asphalt	450	2024	77.03	21.7	4.1 Routine Maintenance	HMA-Crack Seal	\$468.18
54680 Perth Road 10 45070 Piccadilly Road	Clear Lake Road Road 38	McComish Lane Arena Boundary Road	Hot Mix Asphalt Hot Mix Asphalt	2100 150	2024 2024	88.37 83.45	71 29	6.8 Routine Maintenance 3.9 Routine Maintenance	HMA-Crack Seal HMA-Crack Seal	\$5,462.10 \$234.09
40975 Campbell Road	Murvale Road	Stage Coach Road	Surface Treated	2000	2024	77.08	28.8	5.4 Routine Maintenance	ST-Slurry	\$46,609.92
57440 Sydenham Road	Orser Road	1.45km North of Keeley Road	Hot Mix Asphalt	5250	2024	72.04	82.9	19.3 Preventative Maintenance	HMA-EnhSurf	\$221,215.05
57900 Westport Road	New Road	0.20km East of Burridge Road	Surface Treated	3400	2024	46.88	54	29.7 Major Rehabilitation Treatment	ST-FDR & DST	\$346,661.28
40720 Buck Bay Road 51805 Bellrock Road	0.3km North of Westport Road West End of Road	White Lake Road Bellrock Mill Street	Surface Treated Hot Mix Asphalt	1700 3350	2024 2024	77.08 75.1	28.8 81.2	5.4 Routine Maintenance 16.8 Preventative Maintenance	ST-Slurry HMA-EnhSurf	\$37,142.28 \$106,651.40
46165 Sydenham Walker Road	Rock Quarry Lane	Sydenham Church Street	Hot Mix Asphalt	400	2024	83.45	29	3.9 Routine Maintenance	HMA-Crack Seal	\$624.24
40960 Campbell Road	0.5km West of Stage Coach Road	Stage Coach Road	Surface Treated	2000	2024	77.08	28.8	5.4 Routine Maintenance	ST-Slurry	\$46,609.92
	· ·		Hot Mix Asphalt	3300	2024	71.19	71	17 Preventative Maintenance	HMA-EnhSurf	\$92,699.64
55945 Road 38	Bradshaw Road	3.30km North of Bradshaw Road				47.50		22.0 Mailes Debebilitation Transferent		\$117,981.36
43990 Loughborough Portland Road	Bradshaw Road Alton Road	Jamieson Road	Surface Treated	1350 3050	2024	47.59 76.15	42.5 23.8	22.9 Major Rehabilitation Treatment 4.7 Routine Maintenance	ST-FDR & DST HMA-Crack Seal	
	Bradshaw Road		Surface Treated Hot Mix Asphalt Surface Treated	1350 3050 400	2024 2024 2024	76.15 77.08	42.5 23.8 25.6	4.7 Routine Maintenance 4.8 Routine Maintenance	ST-FDR & DST HMA-Crack Seal ST-Slurry	\$4,759.83 \$9,321.98
43990 Loughborough Portland Road 44755 Oak Bluffs Road	Bradshaw Road Alton Road South End of Road	Jamieson Road Alf Patterson Road	Hot Mix Asphalt	3050	2024	76.15	23.8	4.7 Routine Maintenance	HMA-Crack Seal	\$4,759.83
43990 Loughborough Portland Road 44755 Oak Bluffs Road 43135 Holmes Road 46480 Watson Road 52150 Bellrock Road	Bradshaw Road Alton Road South End of Road Latimer Road Petworth Road Cross Road	Jamieson Road Alf Patterson Road Old Boy Road Boyce Road Road 38	Hot Mix Asphalt Surface Treated Surface Treated Hot Mix Asphalt	3050 400 1400 1300	2024 2024 2024 2024	76.15 77.08 77.08 88.37	23.8 25.6 25.6 71	4.7 Routine Maintenance 4.8 Routine Maintenance 4.8 Routine Maintenance 6.8 Routine Maintenance	HMA-Crack Seal ST-Slurry ST-Slurry HMA-Crack Seal	\$4,759.83 \$9,321.98 \$30,587.76 \$2,366.91
43990 Loughborough Portland Road 44755 Oak Bluffs Road 43135 Holmes Road 46480 Watson Road 52150 Bellrock Road 43360 Keeley Road	Bradshaw Road Alton Road South End of Road Latimer Road Petworth Road Cross Road Sydenham Road	Jamieson Road Alf Patterson Road Old Boy Road Boyce Road Road 38 0.30km East of Sydenham Road	Hot Mix Asphalt Surface Treated Surface Treated Hot Mix Asphalt Hot Mix Asphalt	3050 400 1400 1300 300	2024 2024 2024 2024 2024	76.15 77.08 77.08 88.37 87.78	23.8 25.6 25.6 71 45.8	4.7 Routine Maintenance 4.8 Routine Maintenance 4.8 Routine Maintenance 6.8 Routine Maintenance 4.6 Routine Maintenance	HMA-Crack Seal ST-Slurry ST-Slurry HMA-Crack Seal HMA-Crack Seal	\$4,759.83 \$9,321.98 \$30,587.76 \$2,366.91 \$585.23
43990 Loughborough Portland Road 44755 Oak Bluffs Road 43135 Holmes Road 46480 Watson Road 52150 Bellrock Road	Bradshaw Road Alton Road South End of Road Latimer Road Petworth Road Cross Road	Jamieson Road Alf Patterson Road Old Boy Road Boyce Road Road 38	Hot Mix Asphalt Surface Treated Surface Treated Hot Mix Asphalt	3050 400 1400 1300	2024 2024 2024 2024	76.15 77.08 77.08 88.37	23.8 25.6 25.6 71	4.7 Routine Maintenance 4.8 Routine Maintenance 4.8 Routine Maintenance 6.8 Routine Maintenance	HMA-Crack Seal ST-Slurry ST-Slurry HMA-Crack Seal	\$4,759.83 \$9,321.98 \$30,587.76 \$2,366.91
43990 Loughborough Portland Road 44755 Oak Bluffs Road 43135 Holmes Road 46480 Watson Road 52150 Bellrock Road 43360 Keeley Road 40435 Bellrock Mill Street	Bradshaw Road Alton Road South End of Road Latimer Road Petworth Road Cross Road Sydenham Road Bellrock Road	Jamieson Road Alf Patterson Road Old Boy Road Boyce Road Road 38 0.30km East of Sydenham Road First Lake Road	Hot Mix Asphalt Surface Treated Surface Treated Hot Mix Asphalt Hot Mix Asphalt Hot Mix Asphalt	3050 400 1400 1300 300 250	2024 2024 2024 2024 2024 2024	76.15 77.08 77.08 88.37 87.78 78.41	23.8 25.6 25.6 71 45.8 21.7	4.7 Routine Maintenance 4.8 Routine Maintenance 4.8 Routine Maintenance 6.8 Routine Maintenance 4.6 Routine Maintenance 3.8 Routine Maintenance	HMA-Crack Seal ST-Slurry ST-Slurry HMA-Crack Seal HMA-Crack Seal	\$4,759.83 \$9,321.98 \$30,587.76 \$2,366.91 \$585.23 \$325.13
43990 Loughborough Portland Road 44755 Oak Bluffs Road 43135 Holmes Road 46480 Watson Road 52150 Bellrock Road 43360 Keeley Road 40435 Bellrock Mill Street 56865 Sunbury Road 42550 Gould Lake Road 40840 Burnt Hills Road	Bradshaw Road Alton Road South End of Road Latimer Road Petworth Road Cross Road Sydenham Road Bellrock Road 0.65km West of Hitchcock Drive Freeman Road 1.4km East of Battersea Road	Jamieson Road Alf Patterson Road Old Boy Road Boyce Road Road 38 0.30km East of Sydenham Road First Lake Road Hitchcock Drive 0.85km North of Freeman Road 1.8km East of Battersea Road	Hot Mix Asphalt Surface Treated Surface Treated Hot Mix Asphalt Hot Mix Asphalt Hot Mix Asphalt Surface Treated Surface Treated Surface Treated	3050 400 1400 1300 300 250 700 900 400	2024 2024 2024 2024 2024 2024 2024 2024	76.15 77.08 77.08 88.37 87.78 78.41 60.46 77.08	23.8 25.6 25.6 71 45.8 21.7 67.7 25.6	4.7 Routine Maintenance 4.8 Routine Maintenance 4.8 Routine Maintenance 6.8 Routine Maintenance 4.6 Routine Maintenance 3.8 Routine Maintenance 25 Minor Rehabilitation Treatment 4.8 Routine Maintenance 5.4 Routine Maintenance	HMA-Crack Seal ST-Slurry ST-Slurry HMA-Crack Seal HMA-Crack Seal ST-Ovly ST-Slurry ST-Slurry	\$4,759.83 \$9,321.98 \$30,587.76 \$2,366.91 \$585.23 \$325.13 \$217,071.14 \$19,663.56 \$8,739.36
43990 Loughborough Portland Road 44755 Oak Bluffs Road 43135 Holmes Road 46480 Watson Road 52150 Bellrock Road 43360 Keeley Road 40435 Bellrock Mill Street 56865 Sunbury Road 42550 Gould Lake Road	Bradshaw Road Alton Road South End of Road Latimer Road Petworth Road Cross Road Sydenham Road Bellrock Road 0.65km West of Hitchcock Drive	Jamieson Road Alf Patterson Road Old Boy Road Boyce Road Road 38 0.30km East of Sydenham Road First Lake Road Hitchcock Drive 0.85km North of Freeman Road	Hot Mix Asphalt Surface Treated Surface Treated Hot Mix Asphalt Hot Mix Asphalt Hot Mix Asphalt Surface Treated Surface Treated	3050 400 1400 1300 300 250 700	2024 2024 2024 2024 2024 2024 2024	76.15 77.08 77.08 88.37 87.78 78.41 60.46 77.08	23.8 25.6 25.6 71 45.8 21.7 67.7 25.6	4.7 Routine Maintenance 4.8 Routine Maintenance 4.8 Routine Maintenance 6.8 Routine Maintenance 4.6 Routine Maintenance 3.8 Routine Maintenance 25 Minor Rehabilitation Treatment 4.8 Routine Maintenance	HMA-Crack Seal ST-Slurry ST-Slurry HMA-Crack Seal HMA-Crack Seal ST-Ovly ST-Slurry	\$4,759.83 \$9,321.98 \$30,587.76 \$2,366.91 \$585.23 \$325.13 \$217,071.14 \$19,663.56

Mathematical	Asset ID Name	Start Position	End Position	Surface Type	Length (m)	Intervention Year Co	ondition	Criticality	Risk TreatmentType	Applied Treatment	Budgeted Cost
CommentCommentCommentCommentCommentCommentCommentCommentCommentCommentCommentCommentCommentCommentCommentCommentCommentCommentCommentCommentCommentCommentCommentCommentCommentCommentCommentCommentCommentCommentCommentCommentCommentCommentCommentCommentCommentCommentCommentCommentCommentCommentCommentCommentCommentCommentCommentCommentCommentCommentCommentCommentCommentCommentCommentCommentCommentCommentCommentCommentCommentCommentCommentCommentCommentCommentCommentCommentCommentCommentCommentCommentCommentCommentCommentCommentCommentCommentCommentCommentCommentCommentCommentCommentCommentCommentCommentCommentCommentCommentCommentCommentCommentCommentCommentCommentCommentCommentCommentCommentCommentCommentCommentCommentCommentCommentCommentCommentCommentCommentCommentCommentCommentCommentCommentCommentCommentCommentCommentCommentCommentCommentCommentCommentCommentCommentComment <t< td=""><td>44980 Percy Street</td><td>Bellrock Road</td><td>Bellrock Mill Street</td><td>Hot Mix Asphalt</td><td></td><td>2024</td><td>76.15</td><td>20.8</td><td>4.1 Routine Maintenance</td><td>HMA-Crack Seal</td><td>\$195.08</td></t<>	44980 Percy Street	Bellrock Road	Bellrock Mill Street	Hot Mix Asphalt		2024	76.15	20.8	4.1 Routine Maintenance	HMA-Crack Seal	\$195.08
CommentationMonth SalesMonth Sa	45235 Railton Road	-		Surface Treated							
March Marc											
Mathematical Math									•		
Perfect Pe											
Mathematical Methods											
1000 1000 1000 1000 1000 1000 1000 1000 1000 1000 1000 1000 1000 1000 1000 1000 1000 1000 1000 1000 1000 1000 1000 1000 1000 1000 1000 1000 1000 1000 1000 1000 1000 1000 1000 1000 1000 1000 1000 1000 1000 1000 1000 1000 1000 1000 1000 1000 1000 1000 1000 1000 1000 1000 1000 1000 1000 1000 1000 1000 1000 1000 1000 1000 1000 1000 1000 1000 1000 1000 1000 1000 1000 1000 1000 1000 1000 1000 1000 1000 1000 1000 1000 1000 1000 1000 1000 1000 1000 1000 1000 1000 1000 1000 1000 1000 1000 1000 1000 1000 1000 1000 1000 1000 1000 1000 1000 1000 1000 1000 1000 1000 1000 1000 1000 1000 1000 1000 1000 1000 1000 1000 1000 1000 1000 1000 1000 1000 1000 1000 1000 1000 1000 1000 1000 1000 1000 1000 1000 1000 1000 1000 1000 1000 1000 1000 1000 1000 1000 1000 1000 1000 1000 1000 1000 1000 1000 1000 1000 1000 1000 1000 1000 1000 1000 1000 1000 1000 1000 1000 1000 1000 1000 1000 1000 1000 1000 1000 1000 1000 1000 1000 1000 1000 1000 1000 1000 1000 1000 1000 1000 1000 1000 1000 1000 1000 1000 1000 1000 1000 1000 1000 1000 1000 1000 1000 1000 1000 1000 1000 1000 1000 1000 1000 1000 1000 1000 1000 1000 1000 1000 1000 1000 1000 1000 1000 1000 1000 1000 1000 1000 1000 1000 1000 1000 1000 1000 1000 1000 1000 1000 1000 1000 1000 1000 1000 1000 1000 1000 1000 1000 1000 1000 1000 1000 1000 1000 1000 1000 1000 1000 1000 1000 1000 1000 1000 1000 1000 1000 1000 1000 1000 1000 1000 1000 1000 1000 1000 1000 1000 1000 1000 1000 1000 1000 1000 1000 1000 1000 1000 1000 1000											
Commentation Amount of the commentation of the											
Marchander	58705 Wilton Road 18	Yarker Road 4	0.65km West of Road 38	Hot Mix Asphalt	2700	2025	60.17	71	26.4 Preventative Maintenance	HMA-Enh2Surf	\$139,180.08
Montanger Mont											
Meller Marker Meller Me	,								,		
Minimar	41950 Deyos Road	Desert Lake Road	Morey Lane	Surface Treated	1100	2025	72.36	22.5	5.1 Minor Rehabilitation Treatment	ST-SST	\$18,677.26
Marker Same and Marker Same shows a member of the member o											
Monte Mont											
2000 1969 1969 1969 1969 1969 1969 1969 1969 1969 1969 1969 1969 1969 1969 1969 1969 1969 1969 1969 1969 1969 1969 1969 1969 1969 1969 1969 1969 1969 1969 1969 1969 1969 1969 1969 1969 1969 1969 1969 1969 1969 1969 1969 1969 1969 1969 1969 1969 1969 1969 1969 1969 1969 1969 1969 1969 1969 1969 1969 1969 1969 1969 1969 1969 1969 1969 1969 1969 1969 1969 1969 1969 1969 1969 1969 1969 1969 1969 1969 1969 1969 1969 1969 1969 1969 1969 1969 1969 1969 1969 1969 1969 1969 1969 1969 1969 1969 1969 1969 1969 1969 1969 1969 1969 1969 1969 1969 1969 1969 1969 1969 1969 1969 1969 1969 1969 1969 1969 1969 1969 1969 1969 1969 1969 1969 1969 1969 1969 1969 1969 1969 1969 1969 1969 1969 1969 1969 1969 1969 1969 1969 1969 1969 1969 1969 1969 1969 1969 1969 1969 1969 1969 1969 1969 1969 1969 1969 1969 1969 1969 1969 1969 1969 1969 1969 1969 1969 1969 1969 1969 1969 1969 1969 1969 1969 1969 1969 1969 1969 1969 1969 1969 1969 1969 1969 1969 1969 1969 1969 1969 1969 1969 1969 1969 1969 1969 1969 1969 1969 1969 1969 1969 1969 1969 1969 1969 1969 1969 1969 1969 1969 1969 1969 1969 1969 1969 1969 1969 1969 1969 1969 1969 1969 1969 1969 1969 1969 1969 1969 1969 1969 1969 1969 1969 1969 1969 1969 1969 1969 1969 1969 1969 1969 1969 1969 1969 1969 1969 1969 1969 1969 1969 1969 1969 1969 1969 1969 1969 1969 1969 1969 1969 1969 1969 1969 1969 1969 1969 1969 1969 1969 1969 1969 1969 1969 1969 1969 1969 1969 1969 1969 1969 1969 1969 1969 1969 1969 1969 1969 1969 1969	45085 Pine Ridge Road	Road 38	East End of Road	Hot Mix Asphalt	450	2025	77.03	21.7	4.1 Routine Maintenance	HMA-Crack Seal	\$585.23
Mathematical Math											
March Marc				•							
Perfect Pe	46000 Stage Coach Road	Campbell Road	Rutledge Road	Hot Mix Asphalt	650	2025	57.95	49.8	19.9 Preventative Maintenance	HMA-Enh2Surf	\$35,006.60
Segregation of the segretary of the segr											
	51460 Bedford Road	Busch Lane	Salmon Lake Road	Surface Treated					11.2 Minor Rehabilitation Treatment	ST-SST	\$71,313.18
Marche Marche Marche Marche Marche Marche March Marche Ma									•		
	· ·			·							
	56060 Rutledge Road	Loughborough Portland Road		Hot Mix Asphalt	1400	2025	78.69	76.2	13.5 Preventative Maintenance	HMA-EnhSurf	\$46,799.27
Ministry											
March Marc											
	57325 Sydenham Road	Horning Road	2.00km North of Horning Road	Hot Mix Asphalt	2000	2025	75.1	85	17.6 Preventative Maintenance	HMA-EnhSurf	\$85,957.85
Common of the Common of Michael											
CSP 25 Stammar Law 1989 Mind Same March 1989 Mind S		· ·									
Membrase											
Martine Mart											
March Marc											
1908 1908 1908 1908 1908 1908 1908 1908 1908 1908 1908 1908 1908 1908 1908 1908 1908 1908 1908 1908 1908 1908 1908 1908 1908 1908 1908 1908 1908 1908 1908 1908 1908 1908 1908 1908 1908 1908 1908 1908 1908 1908 1908 1908 1908 1908 1908 1908 1908 1908 1908 1908 1908 1908 1908 1908 1908 1908 1908 1908 1908 1908 1908 1908 1908 1908 1908 1908 1908 1908 1908 1908 1908 1908 1908 1908 1908 1908 1908 1908 1908 1908 1908 1908 1908 1908 1908 1908 1908 1908 1908 1908 1908 1908 1908 1908 1908 1908 1908 1908 1908 1908 1908 1908 1908 1908 1908 1908 1908 1908 1908 1908 1908 1908 1908 1908 1908 1908 1908 1908 1908 1908 1908 1908 1908 1908 1908 1908 1908 1908 1908 1908 1908 1908 1908 1908 1908 1908 1908 1908 1908 1908 1908 1908 1908 1908 1908 1908 1908 1908 1908 1908 1908 1908 1908 1908 1908 1908 1908 1908 1908 1908 1908 1908 1908 1908 1908 1908 1908 1908 1908 1908 1908 1908 1908 1908 1908 1908 1908 1908 1908 1908 1908 1908 1908 1908 1908 1908 1908 1908 1908 1908 1908 1908 1908 1908 1908 1908 1908 1908 1908 1908 1908 1908 1908 1908 1908 1908 1908 1908 1908 1908 1908 1908 1908 1908 1908 1908 1908 1908 1908 1908 1908 1908 1908 1908 1908 1908 1908 1908 1908 1908 1908 1908 1908 1908 1908 1908 1908 1908 1908 1908 1908 1908 1908 1908 1908 1908 1908 1908 1908 1908 1908 1908 1908 1908 1908 1908 1908 1908 1908 1908 1908 1908 1908 1908 1908 1908 1908 1908 1908 1908 1908 1908 1908 1908 1908 1908 1908 1908 1908 1908 1908 1908 1908 1908 1908 1908 1908 1908 1908 1908											
Mathematical Math	56405 Rutledge Road	Storm Haven Lane	2.20km East of Sydenham Road	Hot Mix Asphalt	2750	2025	75.1	74.2	15.3 Preventative Maintenance	HMA-EnhSurf	\$119,505.29
Marchander Seminated Sem											
Performance Majorinary and Major											
Part	44710 Notre Dame Street	Colebrook Road	Church Street (Harrowsmith)	Hot Mix Asphalt	350	2025	83.2	27.9	3.9 Routine Maintenance	HMA-Crack Seal	\$637.25
Second											
March Marc			-								
Marie National Security Secu	56175 Rutledge Road	0.13km West of Sydenham Church Street	Wheatley Street	Hot Mix Asphalt	550	2025	74.65	89.6	18.9 Preventative Maintenance	HMA-EnhSurf	\$26,264.90
1982 1982 1982 1982 1982 1982 1982 1982 1982 1982 1982 1982 1982 1982 1982 1982 1982 1982 1982 1982 1982 1982 1982 1982 1982 1982 1982 1982 1982 1982 1982 1982 1982 1982 1982 1982 1982 1982 1982 1982 1982 1982 1982 1982 1982 1982 1982 1982 1982 1982 1982 1982 1982 1982 1982 1982 1982 1982 1982 1982 1982 1982 1982 1982 1982 1982 1982 1982 1982 1982 1982 1982 1982 1982 1982 1982 1982 1982 1982 1982 1982 1982 1982 1982 1982 1982 1982 1982 1982 1982 1982 1982 1982 1982 1982 1982 1982 1982 1982 1982 1982 1982 1982 1982 1982 1982 1982 1982 1982 1982 1982 1982 1982 1982 1982 1982 1982 1982 1982 1982 1982 1982 1982 1982 1982 1982 1982 1982 1982 1982 1982 1982 1982 1982 1982 1982 1982 1982 1982 1982 1982 1982 1982 1982 1982 1982 1982 1982 1982 1982 1982 1982 1982 1982 1982 1982 1982 1982 1982 1982 1982 1982 1982 1982 1982 1982 1982 1982 1982 1982 1982 1982 1982 1982 1982 1982 1982 1982 1982 1982 1982 1982 1982 1982 1982 1982 1982 1982 1982 1982 1982 1982 1982 1982 1982 1982 1982 1982 1982 1982 1982 1982 1982 1982 1982 1982 1982 1982 1982 1982 1982 1982 1982 1982 1982 1982 1982 1982 1982 1982 1982 1982 1982 1982 1982 1982 1982 1982 1982 1982 1982 1982 1982 1982 1982 1982 1982 1982 1982 1982 1982 1982 1982 1982 1982 1982 1982 1982 1982 1982 1982 1982 1982 1982 1982 1982 1982 1982 1982 1982 1982 1982 1982 1982 1982 1982 1982 1982 1982 1982 1982 1982 1982 1982 1982 1982 1982 1982 1982 1982 1982 1982 1982 1982 1982 1982 1982 1982 1982 1982 1982 1982											
March Marc				·							
March Cream Date South Read	58725 Wilton Road 18	0.65km West of Road 38	0.37km West of Road 38	Hot Mix Asphalt	280	2025	71.5	87.5	20.7 Preventative Maintenance	HMA-EnhSurf	\$16,045.46
Method M											
Part											
Mode March Mode	42105 Fawn Brook Drive	Spooner Road	0.40km North of Spooner Road	Hot Mix Asphalt	400	2025	79.39	20.8	3.5 Routine Maintenance	HMA-Crack Seal	\$624.24
Section Sect											
Part									•		
5712 5712 5712 5712 5712 5712 5712 5713 5713 5713 5713 5713 5713 5713 5713 5713 5713 5713 5713 5713 5713 5713 5713 5713 5713 5713 5713 5713 5713 5713 5713 5713 5713 5713 5713 5713 5713 5713 5713 5713 5713 5713 5713 5713 5713 5713 5713 5713 5713 5713 5713 5713 5713 5713 5713 5713 5713 5713 5713 5713 5713 5713 5713 5713 5713 5713 5713 5713 5713 5713 5713 5713 5713 5713 5713 5713 5713 5713 5713 5713 5713 5713 5713 5713 5713 5713 5713 5713 5713 5713 5713 5713 5713 5713 5713 5713 5713 5713 5713 5713 5713 5713 5713 5713 5713 5713 5713 5713 5713 5713 5713 5713 5713 5713 5713 5713 5713 5713 5713 5713 5713 5713 5713 5713 5713 5713 5713 5713 5713 5713 5713 5713 5713 5713 5713 5713 5713 5713 5713 5713 5713 5713 5713 5713 5713 5713 5713 5713 5713 5713 5713 5713 5713 5713 5713 5713 5713 5713 5713 5713 5713 5713 5713 5713 5713 5713 5713 5713 5713 5713 5713 5713 5713 5713 5713 5713 5713 5713 5713 5713 5713 5713 5713 5713 5713 5713 5713 5713 5713 5713 5713 5713 5713 5713 5713 5713 5713 5713 5713 5713 5713 5713 5713 5713 5713 5713 5713 5713 5713 5713 5713 5713 5713 5713 5713 5713 5713 5713 5713 5713 5713 5713 5713 5713 5713 5713 5713 5713 5713 5713 5713 5713 5713 5713 5713 5713 5713 5713 5713 5713 5713 5713 5713 5713 5713 5713 5713 5713 5713 5713 5713 5713 5713 5713 5713 5713 5713 5713 5713 5713 5713 5713 5713 5713 5713 5713 5713 5713 5713 5713 5713 5713 5713 5713 5713 5713 5713 5713 5713 5713 5713 5713 5713 5713 5713 5713 5713 5713 5713 5713 5713 5713	51000 Bedford Road	Portland Avenue	Alton Road	Hot Mix Asphalt	1000	2025	75.1	76.9	15.9 Preventative Maintenance	HMA-EnhSurf	\$38,203.49
Author Convey Price Road Lillins Special Author Special Read											
Multicle Mode Multicle Mod			-								
Seption Sept	· -										
\$4.635 Daley Road Railton Road \$6.06 m North of Railton Road \$6.07 m North of Road Road Road \$6.07 m North of Road Road Road \$6.07 m North of Road Road Road Road Road Road Road Road	· -										
S2005 Belirock Road				·							
Solito Nurveyorit Road D. Glim East of Road 38 Loughborough Portland Road Hort Mix Asphalt 300 205 72.0 74.2 72.2 Preventative Maintenance HMA-Enfourf \$53,272,80 \$63,30 \$63,00 \$72.0 \$73.3 \$62.2 Preventative Maintenance HMA-Enfourf \$53,572,80 \$67,70 \$73.3 \$62.2 Preventative Maintenance HMA-Enfourf \$53,572,80 \$67,70 \$73.3 \$62.2 Preventative Maintenance HMA-Enfourf \$53,572,80 \$67,70 \$73.3 \$62.2 Preventative Maintenance HMA-Cack Seal \$50,000 \$67,70 \$67,70 \$73.3 \$67,70 \$73.3 \$67,70 \$73.3 \$67,70 \$73.3 \$67,70 \$73.3 \$67,70 \$73.3 \$67,70 \$73.3 \$67,70 \$73.3 \$67,70 \$73.3 \$67,70 \$73.3 \$67,70 \$73.3 \$67,70 \$73.3 \$67,70 \$73.3 \$67,70 \$73.3 \$67,70 \$73.3 \$73.3 \$73.3 \$73.3 \$73.3 \$73.3 \$73.3 \$73.3 \$73.3 \$73.3 \$73.3 \$73.3 \$73.3 \$73.3 \$73.3 \$73.3 \$73.3 \$73.3 \$73.3 \$73.3 \$73.3 \$73.3 \$73.3 \$73.3 \$73.3 \$73.3 \$73.3 \$73.3 \$73.3 \$73.3 \$73.3 \$73.3 \$73.3 \$73.3 \$73.3 \$73.3 \$73.3 \$73.3 \$73.3 \$73.3 \$73.3 \$73.3 \$73.3 \$73.3 \$73.3 \$73.3 \$73.3 \$73.3 \$73.3 \$73.3 \$73.3 \$73.3 \$73.3 \$73.3 \$73.3 \$73.3 \$73.3 \$73.3 \$73.3 \$73.3 \$73.3 \$73.3 \$73.3 \$73.3 \$73.3 \$73.3 \$73.3 \$73.3 \$73.3 \$73.3 \$73.3 \$73.3 \$73.3 \$73.3 \$73.3 \$73.3 \$73.3 \$73.3 \$73.3 \$73.3 \$73.3 \$73.3 \$73.3 \$73.3 \$73.3 \$73.3 \$73.3 \$73.3 \$73.3 \$73.3 \$73.3 \$73.3 \$73.3 \$73.3 \$73.3 \$73.3 \$73.3 \$73.3 \$73.3 \$73.3 \$73.3 \$73.3 \$73.3 \$73.3 \$73.3 \$73.3 \$73.3 \$73.3 \$73.3 \$73.3 \$73.3 \$73.3 \$73.		Battersea Road	0.60km West of Factory Road	Hot Mix Asphalt			88.37				
Still 3 Westport Road 1.0km East of Lee Road Port Nixod 10 Port Nixod		- '									
Ferth Road Perth Road Per											
S0000 Battersea Road 4.30km South of Moreland Dixon Road Hot Mix Agphalt 4300 2025 87.76 74.2 7.5 Routine Maintenance HMA-Crack Seal \$8,052.70 45955 Round Lake Road 2.20km East of Latimer Road 3.50km East of Latimer Road Surface Treated 1300 2025 80.03 32.7 3.4 Minor Rehabilitation Treatment 57.575 333,109.69 45965 Round Lake Road 0.50km East of Latimer Road United Street Hot Mix Agphalt 250 2025 87.08 8.516 29.8 3.6 Routine Maintenance HMA-Crack Seal 545.518 5880 Road 38 0.80km North of Sinder Road 1.30km East of Rewer Lake Road Surface Treated 1300 2025 77.24 82.9 13.3 Preventative Maintenance HMA-Crack Seal 52.30f.014 40020 Alton Road Road 38 Looghborough Portland Road Surface Treated 2700 2026 17.64 20.6 11.8 Routine Maintenance HMA-Crack Seal 5.236,69.51 40020 Alton Road Road 38 8051 Stake Road Hot Mix Agphalt 900 2026 17.64 20.6 11.8 Major Rehabilitation Treatment 57.10 R.00T 5.245,695.61 40025 Royce Road 0.7km West of Road 38 Road 38 Road 38 Hot Mix Agphalt 5300 2026 77.69 3.2 1 5.5 Routine Maintenance HMA-Crack Seal 59.92.23 40025 Royce Road Wilton Road Surface Treated 1500 2026 77.69 72.2 1.3 Routine Maintenance HMA-Crack Seal 59.42.05.71 43655 Natural Road Wilton Road Surface Treated 1500 2026 77.69 72.2 2.4 Routine Maintenance HMA-Crack Seal 59.42.05.71 43655 Leveque Road Bellrock Road Murton Road Surface Treated 1500 2026 77.69 12.9 2.4 Routine Maintenance HMA-Crack Seal 57.54.22 43855 Leveque Road Bellrock Road Surface Treated 1500 2026 77.69 12.9 2.4 Routine Maintenance HMA-Crack Seal 57.55 436,622 Leveque Road Bellrock Road Surface Treated 200 2026 77.69 12.9 2.4 Routine Maintenance HMA-Crack Seal 57.55 5315 Desert Lake Road 1.90km Neth of Feeth Road Crescent 4.00km Agphalt 100 2026 77.69 12.9 2.4 Routine Maintenance HMA-Crac											
45565 Round Lake Road 2,20km East of Latimer Road 3,50km East of Latimer Road Surface Treated 1300 2025 80.03 3.27 5.4 Minor Rehabilitation Treatment 5T SST \$33,109,69 46496 Wellington Street Batteries Road United Street Hot Mix Asphalt 750 2025 85.16 29.8 3.6 Rouline Maintenance HMA-Crack Seal \$455,13 6,100 Minor Road Brewer Lake Road 1,30km East of Brewer Lake Road Hot Mix Asphalt 750 2025 72,04 8.2 19.3 Preventative Maintenance HMA-Crack Seal 5,270,104 5,000 Minor Road Brewer Lake Road 1,30km East of Brewer Lake Road Mort Mix Asphalt 7,00 2026 78,35 20 6.4 Preventative Maintenance HMA-Crack Seal 5,245,895.61 400.51 Road-Maintenance Mix Maintenance HMA-Crack Seal 5,245,895.61 400.51 Road-Maintenance Mix Maintenance HMA-Crack Seal 5,942,38 5,700 Minor Road Sea	45730 Sarah Street	Water Street	Battersea Road	Hot Mix Asphalt	200	2025	79.39	20.8	3.5 Routine Maintenance	HMA-Crack Seal	\$364.14
A6495 Wellington Street Battersea Road United Street Hot Mix Asphalt 250 2025 85.16 29.8 3.6 Routine Maintenance HMA-Crack Seal 5455.31 55830 Road 38 0.80 Mm North of Sinder Road 1.30 km East of Reveer Lake Road Surface Treated 1300 2025 72.04 82.9 19.3 Preventative Maintenance HMA-Crack Seal 52.50 F.10 A											
56980 Sunbury Road Brewer Lake Road 1.30km East of Brewer Lake Road Surface Treated 1300 2025 79.83 67.7 11.3 Routine Maintenance HMA-Crack Seal 52,366.91											
40030 Alton Road Road 38 Loughborough Portland Road Surface Treated 2700 2026 17.64 20.6 18 Major Rehabilitation Treatment ST-FDR & DST \$245,495.61 40615 Bradshaw Road Road 38 Bob's Lake Road Hot Mix Asphalt 90 2026 73.35 29 6.4 Preventative Maintenance HMA-Crack Seal 5992.23 53990 Perth Road 40 O.7km West of Road 38 Road 38 Hot Mix Asphalt 5300 2026 79.39 32.1 5.5 Routine Maintenance HMA-Crack Seal 5992.23 58935 Yarer Road 4 Wilton Road 18 Road 38 Hot Mix Asphalt 2000 2026 78.69 74.2 13.1 Routine Maintenance HMA-Crack Seal 5992.23 58935 Yarer Road 4 Wilton Road 18 Road 38 Hot Mix Asphalt 2050 2026 78.69 72.2 13.1 Routine Maintenance HMA-Crack Seal 59,622.20 44565 Murvale Road Murton Road Scanlan Road Surface Treated 1550 2026 72.36 28.8 6.6 Minor Rehabilitation Treatment 57-ST 543,622.02	55830 Road 38	0.80km North of Snider Road	Piccadilly Road	Hot Mix Asphalt	750	2025	72.04	82.9	19.3 Preventative Maintenance	HMA-EnhSurf	\$25,071.04
40615 Bradshaw Road Road 38 Bob's Lake Road Hot Mix Asphalt 900 2026 73.35 29 6.4 Preventative Maintenance HMA-Slurry \$23,867.63 40525 Boyce Road 0.7km West of Road 38 Road 38 Hot Mix Asphalt 680 2026 79.39 32.1 5.5 Routine Maintenance HMA-Crack Seal 3992.23 53990 Perth Road 10 North Shore Crescent Perth Road Crescent Hot Mix Asphalt 2050 2026 78.69 74.2 13.1 Routine Maintenance HMA-Crack Seal \$9,420.87 58935 Yarker Road 4 Wilton Road 18 Road 38 Hot Mix Asphalt 2050 2026 88.37 71 6.8 Routine Maintenance HMA-Crack Seal \$3,643.92 44545 Murvale Road Murton Road Scalan Road Scalan Road Surface Treated 1550 2026 72.36 28.8 6.6 Minr Rehabilitation Treatment 57.57 \$43,622.02 43855 Leveque Road Belirock Mill Street 0.10km North of Belirock Mill Street Hot Mix Asphalt 100 2026 77.69 12.9 2.4 Routine Maintenance HMA-Crack Seal \$79.59 54335 Perth Road 10 3.90km North of Perth Road Crescent 4.10km North of Perth Road Crescent Hot Mix Asphalt 100 2026 77.69 12.9 2.4 Routine Maintenance HMA-Crack Seal \$79.59 54335 Perth Road 10 3.90km North of Perth Road Crescent 4.10km North of Perth Road Crescent Hot Mix Asphalt 100 2026 77.69 12.9 2.4 Routine Maintenance HMA-Crack Seal \$79.59 54335 Perth Road 10 3.90km North of Perth Road Crescent 4.10km North of Perth Road Crescent Hot Mix Asphalt 100 2026 77.69 12.9 2.4 Routine Maintenance HMA-Crack Seal \$79.59 54335 Perth Road 1 3.90km North of Perth Road Crescent 4.10km North of Perth Road Crescent Hot Mix Asphalt 100 2026 87.50 48.37 71 6.8 Routine Maintenance HMA-Crack Seal \$79.59 54335 Perth Road 1 3.90km North of Perth Road Crescent 4.10km North of Perth Road Crescent Hot Mix Asphalt 100 2026 87.50 48.37 71 6.8 Routine Maintenance HMA-Crack Seal \$79.59 54335 Perth Road 1 3.90km North of Perth Road Crescent 4.10km North of Perth Road 5.10km North of Perth Road											
40525 Boyce Road 0.7km West of Road 38 Road 38 Hot Mix Asphalt 680 2026 79.39 32.1 5.5 Routine Maintenance HMA-Crack Seal 5992.23 53990 Perth Road 10 North Shore Crescent Perth Road Crescent Hot Mix Asphalt 5300 2026 78.69 74.2 13.1 Routine Maintenance HMA-Crack Seal 59.420.87 58935 Yarker Road 4 Wilton Road 18 Road 38 Hot Mix Asphalt 2050 2026 88.37 71 6.8 Routine Maintenance HMA-Crack Seal 35,643.92 44545 Murvale Road Murton Road Scanlan Road Surface Freeted 1550 2026 72.36 28.8 6.6 Minor Rehabilitation Treatment 5T-SST \$43,622.02 43855 Leveque Road Bellrock Mill Street 0.10km North of Bellrock Mill Street Hot Mix Asphalt 100 2026 77.69 12.9 2.4 Routine Maintenance HMA-Crack Seal 57.95 54355 Perth Road 10 3.90km North of Perth Road Crescent 4.10km North of Perth Road Crescent Hot Mix Asphalt 100 2026 77.69 12.9 2.4 Routine Maintenance HMA-Crack Seal 57.95 54335 Perth Road 10 3.90km North of Perth Road Crescent Hot Mix Asphalt 100 2026 88.37 71 6.8 Routine Maintenance HMA-Crack Seal 57.95 54335 Perth Road 10 3.90km North of Perth Road Crescent Hot Mix Asphalt 100 2026 88.37 71 6.8 Routine Maintenance HMA-Crack Seal 57.95 54335 Perth Road 10 1.90km West of Bedford Road 1.70km West of Bedford Road 5.00km Road 5.									•		
58935 Yarker Road 4 Wilton Road 18 Road 38 Hot Mix Asphalt 2050 2026 88.37 71 6.8 Routine Maintenance HMA-Crack Seal \$3,643.92 44545 Murvale Road Murton Road Scanlan Road Surface Treated 1550 2026 72.36 28.8 6.6 Minor Rehabilitation Treatment 57-SST \$43,622.02 43855 Leveque Road Bellrock Road First Lake Road Hot Mix Asphalt 100 2026 77.69 12.9 2.4 Routine Maintenance HMA-Crack Seal \$106.12 40465 Bellrock Pepper Street Bellrock Road First Lake Road Hot Mix Asphalt 100 2026 77.69 12.9 2.4 Routine Maintenance HMA-Crack Seal \$106.12 54335 Perth Road 10 3.90km North of Perth Road Crescent 4.10km North of Perth Road Crescent Hot Mix Asphalt 200 2026 88.37 71 6.8 Routine Maintenance HMA-Crack Seal \$371.42 41290 Church Street (Harrowsmith) Notre Dame Street Road 38 Hot Mix Asphalt 100 2026 81.45 21.7 3.3 Routine Maintenance HMA-Crack Se											
44545 Murvale Road Murton Road Scanlan Road Surface Treated 1550 2026 72.36 28.8 6.6 Minor Rehabilitation Treatment ST-SST \$43,622.02 43855 Leveque Road Bellrock Mill Street 0.10km North of Bellrock Mill Street Hot Mix Asphalt 100 2026 77.69 12.9 2.4 Routine Maintenance HMA-Crack Seal \$106.12 40465 Bellrock Pepper Street Bellrock Road First Lake Road Hot Mix Asphalt 100 2026 77.69 12.9 2.4 Routine Maintenance HMA-Crack Seal \$79.59 54335 Perth Road 10 3.90km North of Perth Road Crescent 4.10km North of Perth Road Crescent Hot Mix Asphalt 200 2026 88.37 71 6.8 Routine Maintenance HMA-Crack Seal \$371.42 41290 Church Street (Harrowsmith) Notre Dame Street Road 38 Hot Mix Asphalt 100 2026 81.45 21.7 3.3 Routine Maintenance HMA-Crack Seal \$265.30 53185 Desert Lake Road 1.90km West of Bedford Road 1.70km West of Bedford Road Surface Treated 200 2026 75.04 49 10.1 Minor Rehabilitation Treatment ST-SST \$5,195.67 44925 Orser Road 1.20km East of Stage Coach Road Sydenham Road Hot Mix Asphalt 100 2026 69.34 32.1 8.2 Preventative Maintenance HMA-Slurry \$2,273.11 43735 Latimer Road Davidson Road 1.70km West of Perth Road 10 Surface Treated 2900 2026 29.94 25.6 20.1 Major Rehabilitation Treatment ST-FDR & DST \$263,680.47 45625 Salmon Drive Lakeview Drive East End of Road Hot Mix Asphalt 100 2026 77.69 12.9 2.4 Routine Maintenance HMA-Crack Seal \$132.65 57095 Sunbury Road Hitchcock Drive Brewer Lake Road Surface Treated 1400 2026 79.83 67.7 11.3 Routine Maintenance HMA-Crack Seal \$2,599.96 41140 Carlton Drive Road 38 Cemetery Road Hot Mix Asphalt 450 2026 75.7 13.8 2.7 Routine Maintenance HMA-Crack Seal \$716.32 45085 Pine Ridge Road Road 38 East End of Road Hot Mix Asphalt 450 2026 75.7 13.8 2.7 Routine Maintenance HMA-Crack Seal \$716.99 51.0 \$10.995.67 11.0 \$10.995.67 11.0 \$10.995.67 11.0 \$10.995.67 11.0 \$10.995.67 11.0 \$10.995.67 11.0 \$10.995.67 11.0 \$10.995.67 11.0 \$10.995.67 11.0 \$10.995.67 11.0 \$10.995.67 11.0 \$10.995.67 11.0 \$10.995.67 11.0 \$10.995.67 11.0 \$10.995.67 11.0 \$10.995.67 11.0 \$10.995.67 11.0 \$10.995.67 11.0 \$											
43855 Leveque Road Bellrock Mill Street 0.10km North of Bellrock Mill Street Hot Mix Asphalt 100 2026 77.69 12.9 2.4 Routine Maintenance HMA-Crack Seal \$106.12 40465 Bellrock Pepper Street Bellrock Road First Lake Road Hot Mix Asphalt 100 2026 77.69 12.9 2.4 Routine Maintenance HMA-Crack Seal \$79.59 54335 Perth Road 10 3.90km North of Perth Road Crescent 4.10km North of Perth Road Crescent Hot Mix Asphalt 200 2026 88.37 71 6.8 Routine Maintenance HMA-Crack Seal \$371.42 41290 Church Street (Harrowsmith) Notre Dame Street Road 38 Hot Mix Asphalt 100 2026 81.45 21.7 3.3 Routine Maintenance HMA-Crack Seal \$265.30 53185 Desert Lake Road 1.90km West of Bedford Road 1.70km West of Bedford Road Surface Treated 200 2026 75.04 49 10.1 Minor Rehabilitation Treatment 5T-SST \$5,195.67 44925 Orser Road 1.20km East of Stage Coach Road Sydenham Road Hot Mix Asphalt 100 2026 69.34 32.1 8.2 Preventative Maintenance HMA-Slurry \$2,273.11 43735 Latimer Road Davidson Road 1.70km West of Perth Road 10 Surface Treated 2900 2026 69.34 32.1 8.2 Preventative Maintenance HMA-Crack Seal \$132.65 57095 Sunbury Road Hitchcock Drive East End of Road Hot Mix Asphalt 100 2026 77.69 12.9 2.4 Routine Maintenance HMA-Crack Seal \$132.65 57095 Sunbury Road Hitchcock Drive Brewer Lake Road Surface Treated 1400 2026 77.69 12.9 2.4 Routine Maintenance HMA-Crack Seal \$132.65 57095 Sunbury Road Hitchcock Drive Brewer Lake Road Surface Treated 1400 2026 77.69 12.9 2.4 Routine Maintenance HMA-Crack Seal \$2,599.96 41140 Carlton Drive Road 38 Cemetry Road Hot Mix Asphalt 450 2026 75.7 13.8 2.7 Routine Maintenance HMA-Crack Seal \$716.39 570.99 57.00 57.00 57.00 57.00 57.00 57.00 57.00 57.00 57.00 57.00 57.00 57.00 57.00 57.00 57.00 57.00 57.00 57.00 57.00 57.00 57.00 57.00 57.00 57.00 57.00 57.00 57.00 57.00 57.00 57.00 57.00 57.00 57.00 57.00 57.00 57.00 57.00 57.00 57.00 57.00 57.00 57.00 57.00 57.00 57.00 57.00 57.00 57.00 57.00 57.00 57.00 57.00 57.00 57.00 57.00 57.00 57.00 57.00 57.00 57.00 57.00 57.00 57.00 57.00 57.00 57.00 57.00 57.00 57.00 57.00 57.0				·							
54335 Perth Road 10 3.90km North of Perth Road Crescent 4.10km North of Perth Road Crescent Hot Mix Asphalt 200 2026 88.37 71 6.8 Routine Maintenance HMA-Crack Seal \$371.42 41290 Church Street (Harrowsmith) Notre Dame Street Road 38 Hot Mix Asphalt 100 2026 81.45 21.7 3.3 Routine Maintenance HMA-Crack Seal \$265.30 53185 Desert Lake Road 1.90km West of Bedford Road 1.70km West of Bedford Road Surface Treated 200 2026 75.04 49 10.1 Minor Rehabilitation Treatment 5T-SST \$5,195.67 44925 Orser Road 1.20km East of Stage Coach Road Sydenham Road Hot Mix Asphalt 100 2026 69.34 32.1 8.2 Preventative Maintenance HMA-Slurry \$2,273.11 43735 Latimer Road Davidson Road 1.70km West of Perth Road 10 Surface Treated 2900 2026 29.94 25.6 20.1 Major Rehabilitation Treatment ST-FDR & DST \$263,680.47 45625 Salmon Drive Lakeview Drive East End of Road Hot Mix Asphalt 100 2026 77.69 1											
41290 Church Street (Harrowsmith) Notre Dame Street Road 38 Hot Mix Asphalt 100 2026 81.45 21.7 3.3 Routine Maintenance HMA-Crack Seal \$265.30 53185 Desert Lake Road 1.90km West of Bedford Road 1.70km West of Bedford Road Surface Treated 200 2026 75.04 49 10.1 Minor Rehabilitation Treatment ST-SST \$5,195.67 44925 Orser Road 1.20km East of Stage Coach Road Sydenham Road Hot Mix Asphalt 100 2026 69.34 32.1 8.2 Preventative Maintenance HMA-Slurry \$2,273.11 43735 Latimer Road Davidson Road 1.70km West of Perth Road 10 Surface Treated 2900 2026 29.94 25.6 20.1 Major Rehabilitation Treatment ST-FDR & DST \$263,680.47 45625 Salmon Drive Lakeview Drive East End of Road Hot Mix Asphalt 100 2026 77.69 12.9 2.4 Routine Maintenance HMA-Crack Seal \$132.65 57095 Sunbury Road Hitchcock Drive Brewer Lake Road Surface Treated 1400 2026 79.83 67.7 11.3 Routine Mai											
S3185 Desert Lake Road 1.90km West of Bedford Road 1.70km West of Bedford Road Surface Treated 200 2026 75.04 49 10.1 Minor Rehabilitation Treatment ST-SST \$5,195.67 44925 Orser Road 1.20km East of Stage Coach Road Sydenham Road Hot Mix Asphalt 100 2026 69.34 32.1 8.2 Preventative Maintenance HMA-Slurry \$2,273.11 43735 Latimer Road Davidson Road 1.70km West of Perth Road 10 Surface Treated 2900 2026 29.94 25.6 20.1 Major Rehabilitation Treatment ST-FDR & DST \$263,680.47 45625 Salmon Drive Lakeview Drive East End of Road Hot Mix Asphalt 100 2026 77.69 12.9 2.4 Routine Maintenance HMA-Crack Seal \$132.65 57095 Sunbury Road Hitchcock Drive Brewer Lake Road Surface Treated 1400 2026 79.83 67.7 11.3 Routine Maintenance HMA-Crack Seal \$2,599.96 41140 Carlton Drive Road 38 Cemetery Road Hot Mix Asphalt 450 2026 75.7 13.8 2.7 Routine Maintenance HMA-EnhSurf \$10,059.63											
44925 Orser Road 1.20km East of Stage Coach Road Sydenham Road Hot Mix Asphalt 100 2026 69.34 32.1 8.2 Preventative Maintenance HMA-Slurry \$2,273.11 43735 Latimer Road Davidson Road 1.70km West of Perth Road 10 Surface Treated 2900 2026 29.94 25.6 20.1 Major Rehabilitation Treatment ST-FDR & DST \$263,680.47 45625 Salmon Drive Lakeview Drive East End of Road Hot Mix Asphalt 100 2026 77.69 12.9 2.4 Routine Maintenance HMA-Crack Seal \$132.65 57095 Sunbury Road Hitchcock Drive Brewer Lake Road Surface Treated 1400 2026 79.83 67.7 11.3 Routine Maintenance HMA-Crack Seal \$2,599.96 41140 Carlton Drive Road 38 Cemetery Road Hot Mix Asphalt 450 2026 75.7 13.8 2.7 Routine Maintenance HMA-Crack Seal \$716.32 45085 Pine Ridge Road Road 38 East End of Road Hot Mix Asphalt 450 2026 75.7 21.7 4.3 Preventative Maintenance HMA-EnhSurf \$10,959.63	, ,										
45625 Salmon Drive Lakeview Drive East End of Road Hot Mix Asphalt 100 2026 77.69 12.9 2.4 Routine Maintenance HMA-Crack Seal \$132.65 57095 Sunbury Road Hitchcock Drive Brewer Lake Road Surface Treated 1400 2026 79.83 67.7 11.3 Routine Maintenance HMA-Crack Seal \$2,599.96 41140 Carlton Drive Road 38 Cemetery Road Hot Mix Asphalt 450 2026 75.7 13.8 2.7 Routine Maintenance HMA-Crack Seal \$716.32 45085 Pine Ridge Road Road 38 East End of Road Hot Mix Asphalt 450 2026 75.7 21.7 4.3 Preventative Maintenance HMA-EnhSurf \$10,959.63											
57095 Sunbury Road Hitchcock Drive Brewer Lake Road Surface Treated 1400 2026 79.83 67.7 11.3 Routine Maintenance HMA-Crack Seal \$2,599.96 41140 Carlton Drive Road 38 Cemetery Road Hot Mix Asphalt 450 2026 75.7 13.8 2.7 Routine Maintenance HMA-Crack Seal \$716.32 45085 Pine Ridge Road Road 38 East End of Road Hot Mix Asphalt 450 2026 75.7 21.7 4.3 Preventative Maintenance HMA-EnhSurf \$10,959.63									•		
41140 Carlton Drive Road 38 Cemetery Road Hot Mix Asphalt 450 2026 75.7 13.8 2.7 Routine Maintenance HMA-Crack Seal \$716.32 45085 Pine Ridge Road Road 38 East End of Road Hot Mix Asphalt 450 2026 75.7 21.7 4.3 Preventative Maintenance HMA-EnhSurf \$10,959.63											
			Cemetery Road								
44-эры мигуане коад Surface Treated 1400 2026 72.36 28.8 6.6 Minor Rehabilitation Treatment ST-SST \$39,400.53	· ·										
	44סטU Murvale Road	эсапіан коад	атеу коай	Surrace Treated	1400	2026	72.36	28.8	b.b Minor Rehabilitation Treatment	31-351	\$39,400.53

Asset ID	Name	Start Position	End Position	Surface Type	Length (m)	Intervention Year	Condition	Criticality	Risk	TreatmentType	Applied Treatment	Budgeted Cost
42235	Florida Road	1.30km South of Henderson Road	Henderson Road	Surface Treated	1300	2026	20.4	22.5	19.2	2 Major Rehabilitation Treatment	ST-FDR & DST	\$124,111.67
	Milburn Road	2.9km East of Battersea Road	0.45km East of Ormsbee Road	Surface Treated	1450	2026	72.36	28.8		Minor Rehabilitation Treatment	ST-SST	\$37,668.64
	Desert Lake Road Harrowsmith Road	Bauder Drive Road 38	Deyos Road 0.45km East of Road 38	Surface Treated Hot Mix Asphalt	2200 450	2026 2026	80.03 87.57	49 87.5		Minor Rehabilitation Treatment Routine Maintenance	ST-SST HMA-Crack Seal	\$66,677.82 \$799.89
	Holleford Road	Road 38	0.15km East of Road 38	Hot Mix Asphalt	150	2026	79.87	32.9		5 Routine Maintenance	HMA-Crack Seal	\$318.36
41575	Craig Road	Road 38	3.75km North of Road 38	Surface Treated	3750	2026	12.78	25.6	23.2	2 Major Rehabilitation Treatment	ST-FDR & DST	\$284,138.44
	North Shore Road	Hewlett Packard Road	Convery Lane	Surface Treated	4000	2026	26.55	22.5		2 Major Rehabilitation Treatment	ST-FDR & DST	\$363,697.21
	Rutledge Road Bedford Road	2.20km East of Sydenham Road 1.2km North of Freeman Road	Perth Road 10 1.5km North of Freeman Road	Hot Mix Asphalt Hot Mix Asphalt	5850 300	2026 2026	88.37 71.19	71 60.4		Routine Maintenance Preventative Maintenance	HMA-Crack Seal HMA-EnhSurf	\$10,398.51 \$11,690.27
	Moreland Dixon Road	Perth Road 10	Battersea Road	Hot Mix Asphalt	4150	2026	83.77	71		5 Routine Maintenance	HMA-Crack Seal	\$7,376.72
53300 1	Desert Lake Road	1.70km West of Bedford Road	Bedford Road	Surface Treated	1700	2026	70.1	45.8	11.4	1 Minor Rehabilitation Treatment	ST-SST	\$51,523.77
	Latimer Road	Holmes Road	Davidson Road	Surface Treated	1400	2026	41.22	28.8		Major Rehabilitation Treatment	ST-FDR & DST	\$127,294.02
	Davey Drive Spooner Road	South End of Road 0.45km West of Perth Road 10	Maple Drive Perth Road 10	Hot Mix Asphalt Surface Treated	450 450	2026 2026	79.39 38.61	20.8		5 Routine Maintenance 4 Major Rehabilitation Treatment	HMA-Crack Seal ST-FDR & DST	\$835.70 \$40,915.94
	Cemetery Road	Water Street	North End of Road	Hot Mix Asphalt	50	2026		12.9		2 Routine Maintenance	HMA-Crack Seal	\$66.33
53645	Perth Road 10	Spooner Road	Moreland Dixon Road	Hot Mix Asphalt	5400	2026	87.76	85	8.6	5 Routine Maintenance	HMA-Crack Seal	\$12,893.68
	Wurzl Crescent	Vienna Crescent	0.05km North of Vienna Crescent	Surface Treated	50	2026	72.36	7.5		7 Minor Rehabilitation Treatment	ST-SST	\$1,515.41
	Boyce Road Perth Road 10	Watson Road 1.40km North of Perth Road Crescent	0.7km West of Road 38 3.90km North of Perth Road Crescent	Surface Treated Hot Mix Asphalt	1780 2500	2026 2026	72.36 83.77	28.8 71		5 Minor Rehabilitation Treatment 5 Routine Maintenance	ST-SST HMA-Crack Seal	\$46,241.50 \$4,642.79
	Verona Street	Verona Sand Road	North End of Road	Hot Mix Asphalt	900	2026	73.05	24.8		5 Preventative Maintenance	HMA-EnhSurf	\$26,303.10
42430	Genge Street	Road 38	East End of Road	Hot Mix Asphalt	100	2026	76.15	12.9	2.5	5 Routine Maintenance	HMA-Crack Seal	\$185.71
	Desert Lake Road	0.15km West of High Falls Road	0.15km East of High Falls Road	Surface Treated	300	2026	85.04	52.1		Minor Rehabilitation Treatment	ST-SST	\$9,092.43
	Bradshaw Road Bank Street	Bob's Lake Road Road 38	Steele Road Revell Road	Hot Mix Asphalt Hot Mix Asphalt	1250 400	2026 2026	67.92 68.66	29 21.7		Preventative Maintenance Preventative Maintenance	HMA-Slurry HMA-EnhSurf	\$33,149.48 \$11,690.27
	Main Street	Bellrock Road	Bellrock Mill Street	Hot Mix Asphalt	450	2026	74.39	21.7		5 Preventative Maintenance	HMA-EnhSurf	\$8,767.70
40690 1	Brewery Street	William Street	Sydenham Mill Street	Hot Mix Asphalt	200	2026	85.16	24.8	3	Routine Maintenance	HMA-Crack Seal	\$371.42
	Road 38	0.70km North of Hinchinbrooke Road	Verona Sand Road	Hot Mix Asphalt	3900	2026	54.89	85		Major Rehabilitation Treatment	HMA-FDR & EAS & Ovly	
	Perth Road 10 Sydenham Cross Street	Clear Lake Road Sydenham Mill Street	McComish Lane Wheatley Street	Hot Mix Asphalt Hot Mix Asphalt	2100 150	2026 2026	79.83 81.45	71 21.7		Routine Maintenance Routine Maintenance	HMA-Crack Seal HMA-Crack Seal	\$5,571.34 \$242.75
	Milburn Road	1.80km South of Wellington Street	Wellington Street	Surface Treated	1800	2026	72.36	22.5		L Minor Rehabilitation Treatment	ST-SST	\$46,761.07
41725	Davidson Road	Mowoods Lane	Latimer Road	Surface Treated	1300	2026	72.36	22.5	5.1	L Minor Rehabilitation Treatment	ST-SST	\$33,771.88
	Kingston Road	Road 38	Harrowsmith Road	Hot Mix Asphalt	300	2026	74.39	27.9		Preventative Maintenance	HMA-EnhSurf	\$10,228.98
	Spooner Road Church Street (Harrowsmith)	West End of Road Road 38	0.45km West of Perth Road 10 Fast End of Road	Surface Treated Hot Mix Asphalt	250 200	2026 2026	38.61 85.16	29.6 21.7		Major Rehabilitation Treatment Routine Maintenance	ST-FDR & DST HMA-Crack Seal	\$22,731.08 \$371.42
	Crow Lake Road	0.45km West of Badour Road	0.10km East of Badour Road	Surface Treated	550	2026	41.22	28.8		Major Rehabilitation Treatment	ST-FDR & DST	\$53,342.26
45070	Piccadilly Road	Road 38	Arena Boundary Road	Hot Mix Asphalt	150	2026	79.39	29	4.9	Routine Maintenance	HMA-Crack Seal	\$238.77
	Campbell Road	Murvale Road	Stage Coach Road	Surface Treated	2000	2026	67.66	28.8		3 Minor Rehabilitation Treatment	ST-SST	\$55,420.53
	Round Lake Road Lakeview Drive	4.10km East of Latimer Road Salmon Drive	Battersea Road Pine Ridge Road	Surface Treated Hot Mix Asphalt	2200 150	2026 2026	26.55 79.39	28.8 12.9		Major Rehabilitation Treatment Routine Maintenance	ST-FDR & DST HMA-Crack Seal	\$200,033.46 \$238.77
	Abernathy Road	Ida Hill Road	0.8km East of Ida Hill Road	Surface Treated	800	2026	72.36	22.5		L Minor Rehabilitation Treatment	ST-SST	\$20,782.70
44515	Murton Road	Road 38	1.35km East of Road 38	Surface Treated	1850	2026	37.28	28.8	20.4	1 Major Rehabilitation Treatment	ST-FDR & DST	\$165,406.46
	Sydenham Road	Orser Road	1.45km North of Keeley Road	Hot Mix Asphalt	5250	2026	87.76	82.9		1 Routine Maintenance	HMA-Crack Seal	\$12,535.52
	Battersea Mill Street Battersea Water Street	Battersea Road North End of Road	South End of Road Battersea Road	Surface Treated Hot Mix Asphalt	150 100	2026 2026	23.37 83.2	15.4 21.7		Major Rehabilitation Treatment Routine Maintenance	ST-FDR & DST HMA-Crack Seal	\$6,819.32 \$185.71
	Gorr Road	Road 38	East End of Road	Surface Treated	900	2026	29.94	20.4		Major Rehabilitation Treatment	ST-FDR & DST	\$65,465.50
41788	Deer Creek Drive	0.4km North of Spooner Road	Whitetail Court	Hot Mix Asphalt	560	2026	81.3	20.8	3.2	2 Routine Maintenance	HMA-Crack Seal	\$891.41
	Whitetail Court	Fawn Brook Drive	North End of Road	Hot Mix Asphalt	240	2026	83.45	16.7		2 Routine Maintenance	HMA-Crack Seal	\$382.03
	Road 38 Bank Street	Desert Lake Road Revell Road	0.80km North of Snider Road Revell Road	Hot Mix Asphalt Surface Treated	3100 500	2026 2026	82.88 67.66	82.9 17.5		3 Preventative Maintenance 3 Minor Rehabilitation Treatment	HMA-EnhSurf ST-SST	\$120,799.43 \$12,989.19
	German Road	Long Swamp Road	0.20km South of Long Swamp Road	Surface Treated	200	2026	72.36	25.6		Minor Rehabilitation Treatment	ST-SST	\$4,589.51
42280	Four Seasons Drive	Holmes Road	North End of Road	Hot Mix Asphalt	1350	2026	67.92	24	6.6	5 Preventative Maintenance	HMA-Slurry	\$30,686.95
	Bedford Road	Salmon Lake Road	1.00km North of Salmon Lake Road	Surface Treated	1000	2026	70.1	50.8		Minor Rehabilitation Treatment	ST-SST	\$25,978.37
	Goodrich Street Jamieson Road	Percy Street 1.30km East of Road 38	Main Street Loughborough Portland Road	Hot Mix Asphalt Surface Treated	100 2300	2026 2026	76.15 33.52	12.9 22.5		5 Preventative Maintenance L Major Rehabilitation Treatment	HMA-Slurry ST-FDR & DST	\$1,515.41 \$195,184.17
	Maple Drive	Road 38	East End of Road	Hot Mix Asphalt	550	2026	69.34	22.5		Preventative Maintenance	HMA-Slurry	\$195,184.17
40705	Buck Bay Road	Westport Road	0.3km North of Westport Road	Hot Mix Asphalt	200	2026	67.92	32.1	8.8	3 Preventative Maintenance	HMA-Slurry	\$4,546.22
	Bellrock Road	West End of Road	Bellrock Mill Street	Hot Mix Asphalt	3350	2026	87.76	81.2		2 Routine Maintenance	HMA-Crack Seal	\$6,043.58
	Ormsbee Road Greenfield Road	Milburn Road West End of Road	East End of Road 0.70km West of Perth Road 10	Surface Treated Surface Treated	2650 150	2026 2026	17.64 26.55	28.8 22.5		L Major Rehabilitation Treatment Major Rehabilitation Treatment	ST-FDR & DST ST-FDR & DST	\$240,949.40 \$13,638.65
	Daley Road	0.60km North of Railton Road	North End of Road	Surface Treated	500	2026	72.36	25.6		Minor Rehabilitation Treatment	ST-SST	\$12,989.19
43435	Kerr Road	Petworth Road	North End of Road	Surface Treated	600	2026	33.52	20.4	15.5	Major Rehabilitation Treatment	ST-FDR & DST	\$39,097.45
42108	Fawn Brook Drive	0.40km North of Spooner Road	Whitetail Court	Hot Mix Asphalt	260	2026	83.45	20.8	2.8	Routine Maintenance	HMA-Crack Seal	\$413.87
	Sydenham Walker Road Battersea Cross Street	Rock Quarry Lane Wellington Street	Sydenham Church Street Battersea Road	Hot Mix Asphalt Hot Mix Asphalt	400 100	2026 2026	79.39 83.2	29 21.7		Routine Maintenance Routine Maintenance	HMA-Crack Seal HMA-Crack Seal	\$636.72 \$159.18
	Canoe Lake Road	3.0km South of Westport Road	3.4km South of Westport Road	Hot Mix Asphalt	350	2026		25.8		7 Preventative Maintenance	HMA-Slurry	\$7,955.88
55945 1	Road 38	Bradshaw Road	3.30km North of Bradshaw Road	Hot Mix Asphalt	3300	2026	83.77	71	9.6	Routine Maintenance	HMA-Crack Seal	\$5,252.98
57670	Westport Road	2.70km West of Buck Bay Road	Buck Bay Road	Surface Treated	2700	2026	46.88	57.1		Major Rehabilitation Treatment	ST-FDR & DST	\$245,495.61
	Maria Street	Notre Dame Street	Road 38	Hot Mix Asphalt	100	2026	81.45	21.7		Routine Maintenance	HMA-Crack Seal	\$212.24
	Short Street Walsh Road	Bank Street Perth Road 10	North End of Road 0.15km East of Perth Road 10	Surface Treated Hot Mix Asphalt	50 650	2026 2026	72.36 81.3	17.5 12.9		Minor Rehabilitation Treatment Routine Maintenance	ST-SST HMA-Crack Seal	\$1,082.43 \$689.79
	Oak Bluffs Road	South End of Road	Alf Patterson Road	Hot Mix Asphalt	3050	2026	73.35	23.8		2 Preventative Maintenance	HMA-Slurry	\$69,329.78
52150 I	Bellrock Road	Cross Road	Road 38	Hot Mix Asphalt	1300	2026	79.83	71	11.9	Routine Maintenance	HMA-Crack Seal	\$2,414.25
	Bracken Road	Yarker Road 4	Mclean Road	Surface Treated	1550	2026	33.52	28.8		Major Rehabilitation Treatment	ST-FDR & DST	\$138,583.79
	Mclean Road Desert Lake Road	Wallace Road 2.55km West of Bedford Road	Colebrook Road 1.90km West of Bedford Road	Surface Treated Surface Treated	1350 650	2026 2026	37.28 70.1	25.6 49		2 Major Rehabilitation Treatment 2 Minor Rehabilitation Treatment	ST-FDR & DST ST-SST	\$122,747.81 \$19,700.27
	Holleford Road	New Morin Road	Johnny Martin Road	Surface Treated	2900	2026	29.94	28.8		Major Rehabilitation Treatment	ST-FDR & DST	\$307,627.22
40060	Amelia Street	Brewery Street	William Street	Hot Mix Asphalt	200	2026	81.45	21.7	3.3	Routine Maintenance	HMA-Crack Seal	\$445.71
	Bellrock Mill Street	Bellrock Road	First Lake Road	Hot Mix Asphalt	250	2026	75.7	21.7		3 Preventative Maintenance	HMA-EnhSurf	\$6,088.68
	Deer Run Way Holleford Road	Fox Ridge Trail Johnny Martin Road	Bedford Road Deer Park Lane	Hot Mix Asphalt Surface Treated	450 1600	2026 2026	79.39 33.52	20.8		5 Routine Maintenance 3 Major Rehabilitation Treatment	HMA-Crack Seal ST-FDR & DST	\$716.32 \$169,725.36
	Vanluven Road	Holleford Road	Loughborough Portland Road	Surface Treated	2400	2026	37.28	28.8		1 Major Rehabilitation Treatment	ST-FDR & DST	\$221,855.30
45700	Verona Sand Road	McMahon Drive	Road 38	Hot Mix Asphalt	250	2026	75.7	32.9	6.6	5 Preventative Maintenance	HMA-EnhSurf	\$8,158.83
	Sunbury Road	0.65km West of Hitchcock Drive	Hitchcock Drive	Surface Treated	700	2026		67.7		Routine Maintenance	HMA-Crack Seal	\$1,299.98
	Sydenham William Street Desert Lake Road	Rutledge Road Deyos Road	Sydenham Mill Street Holleford Road	Hot Mix Asphalt Surface Treated	500 2800	2026 2026	77.56 75.04	44.8 49		Preventative Maintenance Minor Rehabilitation Treatment	HMA-EnhSurf ST-SST	\$18,996.68 \$84,862.68
	Desert Lake Road Desert Lake Road	0.15km East of High Falls Road	Bauder Drive	Surface Treated	1550	2026	75.04 75.04	49		L Minor Rehabilitation Treatment	ST-SST	\$46,977.56
	Carrying Place Road	1.0km South of Burnt Hills Road	Burnt Hills Road	Surface Treated	1050	2026	72.36	22.5		L Minor Rehabilitation Treatment	ST-SST	\$27,277.29
	Latimer Road	Perth Road 10	Round Lake Road	Hot Mix Asphalt	450	2026	68.66	31		Preventative Maintenance	HMA-EnhSurf	\$13,151.55
	Daley Road Graham Road	Railton Road Park Street	0.60km North of Railton Road West End of Road	Surface Treated Surface Treated	600 500	2026 2026	72.36 29.94	25.6 17.5		Minor Rehabilitation Treatment Major Rehabilitation Treatment	ST-SST ST-FDR & DST	\$15,587.02 \$35,612.02
	Granam Koad Wilmer Road	0.05km West of Perth Road 10	Perth Road 10	Hot Mix Asphalt	500	2026		29.8		Major Renabilitation Treatment Routine Maintenance	HMA-Crack Seal	\$35,612.02
	Percy Street	Bellrock Road	Bellrock Mill Street	Hot Mix Asphalt	250	2026		20.8		5 Preventative Maintenance	HMA-Slurry	\$2,841.38
	Quinn Road West	Wilton Road 18	Road 38	Surface Treated	1550	2026	37.28	22.5		Major Rehabilitation Treatment	ST-FDR & DST	\$91,606.23
	Verona Sand Road	West End of Road	Cross Road	Surface Treated	2200	2026	37.28	20.4		Major Rehabilitation Treatment	ST-FDR & DST	\$166,694.55
	Orser Road Perth Road 10	West End of Road 4.10km North of Perth Road Crescent	Stage Coach Road 9.60km North of Perth Road Crescent	Surface Treated Hot Mix Asphalt	1200 5500	2026 2026	37.28 88.37	28.8 71		Major Rehabilitation Treatment Routine Maintenance	ST-FDR & DST HMA-Crack Seal	\$109,109.16 \$10,214.13
	Kingsmere Drive	Railton Road	North End of Road	Surface Treated	700	2027	63.01	15.4		2 Minor Rehabilitation Treatment	ST-SST	\$18,548.56
	Battersea Road	Larry York Road	Sarah Street	Hot Mix Asphalt	2050	2027	82.88	81.2		5 Routine Maintenance	HMA-Crack Seal	\$3,883.23
	Hinchinbrooke Road	Moore Farm Lane	Desert Lake Road	Surface Treated	4400	2027	77.08	17.5		Routine Maintenance	ST-Slurry	\$100,016.73
	Verona Sand Road Perth Road 10	Cross Road North Shore Crescent	0.70km East of Cross Road Perth Road Crescent	Surface Treated Hot Mix Asphalt	700 5300	2027 2027	33.52 75.1	25.6 74.2		Major Rehabilitation Treatment Preventative Maintenance	ST-FDR & DST HMA-EnhSurf	\$54,099.96 \$176,426.59
	McMahon Drive	Verona Sand Road	Bank Street	Hot Mix Asphalt	250	2027	76.15	20.8		L Routine Maintenance	HMA-Crack Seal	\$405.91

Asset ID Name	Start Position	End Position	Surface Type	Length	Intervention Year	Condition	Criticality Ri	sk TreatmentType	Applied Treatment	Budgeted Cost
58820 Yarker Road 4	Camden Portland Boundary Road	Wilton Road 18	Hot Mix Asphalt	(m) 3750	2027	88.37	71	6.8 Routine Maintenance	HMA-Crack Seal	\$10,147.80
40945 Camden Portland Boundary Road	Colebrook Road	Petworth Road	Surface Treated	2100	2027	77.08	28.8	5.4 Routine Maintenance	ST-Slurry	\$47,735.26
54335 Perth Road 10	3.90km North of Perth Road Crescent	4.10km North of Perth Road Crescent	Hot Mix Asphalt	200	2027	83.77	71	9.6 Preventative Maintenance	HMA-EnhSurf	\$6,955.71
41590 Cross Road 44725 Notre Dame Street	Bellrock Road Church Street (Harrowsmith)	Verona Sand Road 0.35km South of Centennial Park Road	Surface Treated Hot Mix Asphalt	550 350	2027 2027	33.52 77.03	22.5 21.7	17.1 Major Rehabilitation Treatment 4.1 Routine Maintenance	ST-FDR & DST HMA-Crack Seal	\$38,256.40 \$757.70
50500 Battersea Road	0.10km North of Sarah Street	Burnt Hills Road	Hot Mix Asphalt	2300	2027	83.77	67.9	9.1 Routine Maintenance	HMA-Crack Seal	\$3,734.39
58705 Wilton Road 18	Yarker Road 4	0.65km West of Road 38	Hot Mix Asphalt	2700	2027	83.77	71	9.6 Routine Maintenance	HMA-Crack Seal	\$4,895.30
58750 Wilton Road 18 51920 Bellrock Road	0.37km West of Road 38 Bellrock Mill Street	0.12km West of Road 38 Long Swamp Road	Hot Mix Asphalt Hot Mix Asphalt	250 2100	2027 2027	87.57 88.37	87.5 71	9 Routine Maintenance 6.8 Routine Maintenance	HMA-Crack Seal HMA-Crack Seal	\$575.04 \$5,682.77
54795 Perth Road 10	0.85km North of McComish Lane	6.00km North of McComish Lane	Hot Mix Asphalt	5150	2027	88.37	71	6.8 Routine Maintenance	HMA-Crack Seal	\$9,755.42
58775 Wilton Road 18 40780 Burnett Road	0.12km West of Road 38 South End of Road	Road 38 Road 38	Hot Mix Asphalt Surface Treated	120 300	2027 2027	87.57 45.32	87.5 20.4	Routine Maintenance Major Rehabilitation Treatment	HMA-Crack Seal ST-FDR & DST	\$357.20 \$27,822.84
44995 Perth Road Crescent	Perth Road 10	Perth Road 10	Hot Mix Asphalt	600	2027	79.87	26.7	4.4 Routine Maintenance	HMA-Crack Seal	\$1,136.55
46000 Stage Coach Road	Campbell Road	Rutledge Road	Hot Mix Asphalt	650	2027	82.73	49.8	7.1 Routine Maintenance	HMA-Crack Seal	\$1,231.27
58360 Westport Road 54790 Perth Road 10	Bresee Road McComish Lane	Concession 12 0.85km North of McComish Lane	Surface Treated Hot Mix Asphalt	1400 850	2027 2027	60.46 88.37	57.1 71	21 Minor Rehabilitation Treatment 6.8 Routine Maintenance	ST-Ovly HMA-Crack Seal	\$460,715.25 \$1,564.11
53400 Harrowsmith Road	Road 38	0.45km East of Road 38	Hot Mix Asphalt	450	2027	82.6	87.5	12.6 Preventative Maintenance	HMA-EnhSurf	\$14,979.62
56290 Rutledge Road	Wheatley Street	Storm Haven Lane	Hot Mix Asphalt	1100	2027	82.6	89.6	12.9 Routine Maintenance	HMA-Crack Seal	\$3,095.76
42295 Fox Ridge Trail 46645 William Street	West End of Road Rutledge Road	East End of Road Church Street (Harrowsmith)	Hot Mix Asphalt Hot Mix Asphalt	600 200	2027 2027	76.15 81.45	20.8 26.7	4.1 Routine Maintenance 4.1 Routine Maintenance	HMA-Crack Seal HMA-Crack Seal	\$1,006.66 \$378.85
53530 Moreland Dixon Road	Perth Road 10	Battersea Road	Hot Mix Asphalt	4150	2027	79.83	71	11.9 Preventative Maintenance	HMA-EnhSurf	\$138,145.35
56060 Rutledge Road	Loughborough Portland Road	0.13km West of Sydenham Church Street	Hot Mix Asphalt	1400	2027	87.76	76.2	7.7 Routine Maintenance	HMA-Crack Seal	\$2,651.96
43375 Keeley Road 45265 Railton Road	0.30km East of Sydenham Road Sydenham Road	Park Valley Road 0.05km East of Sydenham Road	Surface Treated Hot Mix Asphalt	2200 50	2027 2027	37.28 84.78	28.8 45.8	20.4 Major Rehabilitation Treatment 5.8 Routine Maintenance	ST-FDR & DST HMA-Crack Seal	\$221,036.98 \$85.24
54105 Perth Road 10	Perth Road Crescent	1.40km North of Perth Road Crescent	Hot Mix Asphalt	1400	2027	83.77	74.2	10 Routine Maintenance	HMA-Crack Seal	\$3,788.51
53645 Perth Road 10	Spooner Road	Moreland Dixon Road	Hot Mix Asphalt	5400	2027	82.88	85	12.1 Preventative Maintenance	HMA-EnhSurf	\$241,462.47
54220 Perth Road 10 55150 Road 38	1.40km North of Perth Road Crescent Wilton Road 18	3.90km North of Perth Road Crescent Harrowsmith Road	Hot Mix Asphalt Hot Mix Asphalt	2500 80	2027 2027	79.83 59.54	71 98.3	11.9 Preventative Maintenance 37.4 Major Rehabilitation Treatment	HMA-EnhSurf HMA-FDR & 20vly	\$86,946.36 \$98,605.46
54680 Perth Road 10	Clear Lake Road	McComish Lane	Hot Mix Asphalt	2100	2027	76.48	71	13.9 Preventative Maintenance	HMA-EnhSurf	\$104,335.64
57325 Sydenham Road	Horning Road	2.00km North of Horning Road	Hot Mix Asphalt	2000	2027	87.76	85	8.6 Routine Maintenance	HMA-Crack Seal	\$4,870.94
40210 Ashwood Drive 42445 George Street	Rutledge Road Sydenham Mill Street	North End of Road Wheatley Street	Surface Treated Hot Mix Asphalt	800 150	2027 2027	63.01 87.76	13.3 76.9	4.4 Minor Rehabilitation Treatment 7.8 Routine Maintenance	ST-SST HMA-Crack Seal	\$19,785.13 \$316.61
58475 Westport Road	Concession 12	Devil Lake Road	Surface Treated	1350	2027	60.46	57.1	21 Minor Rehabilitation Treatment	ST-Ovly	\$444,261.14
50250 Battersea Road	Sunbury Road	Larry York Road	Hot Mix Asphalt	5200	2027	88.37	74.2	7.1 Routine Maintenance	HMA-Crack Seal	\$9,427.98
54460 Perth Road 10 45145 Princess Road	9.60km North of Perth Road Crescent 0.15km West of Battersea Road	Roushorn Road Battersea Road	Hot Mix Asphalt Hot Mix Asphalt	1200 150	2027 2027	88.37 76.15	71 24	6.8 Routine Maintenance 4.7 Routine Maintenance	HMA-Crack Seal HMA-Crack Seal	\$2,240.63 \$284.14
43705 Latimer Road	Davidson Road	Holmes Road	Surface Treated	2300	2027	47.59	39.4	21.2 Major Rehabilitation Treatment	ST-FDR & DST	\$213,308.41
57440 Sydenham Road 54910 Road 38	Orser Road Murton Road	1.45km North of Keeley Road 0.50km South of Kingston Road	Hot Mix Asphalt Hot Mix Asphalt	5250 5350	2027 2027	82.88 53.36	82.9 85	11.8 Preventative Maintenance 38.9 Major Rehabilitation Treatment	HMA-EnhSurf HMA-FDR & EAS & Ovly	\$234,755.18 \$3,130,148.57
41410 Colebrook Road		2.70km East of Camden Portland Boundary Road	·	1000	2027	37.28	28.8	20.4 Major Rehabilitation Treatment	ST-FDR & DST	\$100,471.35
56405 Rutledge Road	Storm Haven Lane	2.20km East of Sydenham Road	Hot Mix Asphalt	2750	2027	87.76	74.2	7.5 Routine Maintenance	HMA-Crack Seal	\$6,771.97
44935 Ottawa Street 45985 Stage Coach Road	Railway Street Railton Road	North End of Road Campbell Road	Hot Mix Asphalt Surface Treated	100 2200	2027 2027	79.87 47.59	21.7 45.6	3.6 Routine Maintenance 24.6 Major Rehabilitation Treatment	HMA-Crack Seal ST-FDR & DST	\$162.36 \$221,036.98
40765 Bunker Hill Road	Westport Road	James Wilson Road	Surface Treated	2600	2027	77.08	22.5	4.2 Routine Maintenance	ST-Slurry	\$49,250.66
54565 Perth Road 10	Roushorn Road	Clear Lake Road	Hot Mix Asphalt	500	2027	88.37	71	6.8 Routine Maintenance	HMA-Crack Seal	\$947.13
44710 Notre Dame Street 57555 Sydenham Road	Colebrook Road 1.45km North of Keeley Road	Church Street (Harrowsmith) Rutledge Road	Hot Mix Asphalt Hot Mix Asphalt	350 350	2027 2027	79.87 87.76	27.9 82.9	4.6 Routine Maintenance 8.4 Routine Maintenance	HMA-Crack Seal HMA-Crack Seal	\$662.99 \$852.42
42460 George Street	Wheatley Street	Portland Avenue	Hot Mix Asphalt	200	2027	87.76	76.9	7.8 Routine Maintenance	HMA-Crack Seal	\$481.68
55175 Road 38	Harrowsmith Road	0.56km North of Harrowsmith Road	Hot Mix Asphalt	560	2027	53.87	98.3	44.4 Major Rehabilitation Treatment	HMA-FDR & 20vly	\$690,238.20
51805 Bellrock Road 56175 Rutledge Road	West End of Road 0.13km West of Sydenham Church Street	Bellrock Mill Street Wheatley Street	Hot Mix Asphalt Hot Mix Asphalt	3350 550	2027 2027	82.88 87.57	81.2 89.6	11.5 Preventative Maintenance 9.2 Routine Maintenance	HMA-EnhSurf HMA-Crack Seal	\$113,179.32 \$1,488.34
55945 Road 38	Bradshaw Road	3.30km North of Bradshaw Road	Hot Mix Asphalt	3300	2027	79.83	71	11.9 Preventative Maintenance	HMA-EnhSurf	\$98,373.60
50125 Battersea Road	Moreland Dixon Road	Sunbury Road	Hot Mix Asphalt	500	2027	87.57	87.5	9 Routine Maintenance	HMA-Crack Seal	\$987.72
40180 Arena Boundary Road 58725 Wilton Road 18	2.15km East of Davey Road 0.65km West of Road 38	Piccadilly Road 0.37km West of Road 38	Hot Mix Asphalt Hot Mix Asphalt	450 280	2027 2027	77.69 82.6	25.8 87.5	4.8 Routine Maintenance 12.6 Routine Maintenance	HMA-Crack Seal HMA-Crack Seal	\$730.64 \$909.24
43690 Latimer Road	Dover Road	Davidson Road	Surface Treated	950	2027	47.59	45.6	24.6 Major Rehabilitation Treatment	ST-FDR & DST	\$88,105.65
52150 Bellrock Road	Cross Road	Road 38	Hot Mix Asphalt	1300	2027	76.48	71	13.9 Preventative Maintenance	HMA-EnhSurf	\$45,212.11
43360 Keeley Road 42105 Fawn Brook Drive	Sydenham Road Spooner Road	0.30km East of Sydenham Road 0.40km North of Spooner Road	Hot Mix Asphalt Hot Mix Asphalt	300 400	2027 2027	91.26 76.15	45.8 20.8	3.3 Routine Maintenance 4.1 Routine Maintenance	HMA-Crack Seal HMA-Crack Seal	\$608.87 \$649.46
46120 Sydenham Church Street	William Street	Portland Avenue	Hot Mix Asphalt	400	2027	77.69	24	4.4 Routine Maintenance	HMA-Crack Seal	\$649.46
55255 Road 38 51000 Bedford Road	0.56km North of Harrowsmith Road Portland Avenue	0.70km North of Hinchinbrooke Road Alton Road	Hot Mix Asphalt Hot Mix Asphalt	4750 1000	2027 2027	87.76 87.76	85 76.9	8.6 Routine Maintenance 7.8 Routine Maintenance	HMA-Crack Seal HMA-Crack Seal	\$10,283.11 \$2,164.86
57210 Sydenham Mill Street	Rutledge Road	George Street	Hot Mix Asphalt	400	2027	87.76	70.6	7.2 Routine Maintenance	HMA-Crack Seal	\$963.36
58590 Wilton Road 18	3.6km West of Yarker Road 4	Yarker Road 4	Hot Mix Asphalt	3600	2027	83.77	71	9.6 Routine Maintenance	HMA-Crack Seal	\$6,527.07
56635 Sunbury Road 52035 Bellrock Road	Battersea Road Long Swamp Road	0.60km West of Factory Road Cross Road	Hot Mix Asphalt Hot Mix Asphalt	3400 3200	2027 2027	79.83 83.77	71 71	11.9 Routine Maintenance 9.6 Routine Maintenance	HMA-Crack Seal HMA-Crack Seal	\$6,440.47 \$6,061.62
53415 Harrowsmith Road	0.45km East of Road 38	Loughborough Portland Road	Hot Mix Asphalt	3200	2027	87.76	74.2	7.5 Routine Maintenance	HMA-Crack Seal	\$8,659.46
58130 Westport Road	1.10km East of Lee Road	0.76km West of Bresee Road	Hot Mix Asphalt	1300	2027	83.77	57.3	7.7 Routine Maintenance	HMA-Crack Seal	\$3,166.11
46712 Wilmer Road 51345 Bedford Road	Perth Road 10 1.5km North of Freeman Road	Perth Road Crescent Busch Lane	Hot Mix Asphalt Surface Treated	50 4050	2027 2027	83.2 46.88	29.8 57.1	4.1 Routine Maintenance 31.5 Major Rehabilitation Treatment	HMA-Crack Seal ST-FDR & DST	\$94.71 \$375,608.29
45730 Sarah Street	Water Street	Battersea Road	Hot Mix Asphalt	200	2027	76.15	20.8	4.1 Routine Maintenance	HMA-Crack Seal	\$373,008.25
50000 Battersea Road	4.30km South of Moreland Dixon Road	Moreland Dixon Road	Hot Mix Asphalt	4300	2027	78.69	74.2	13.1 Routine Maintenance	HMA-Crack Seal	\$8,378.02
42145 First Lake Road 45235 Railton Road	Bellrock Mill Street Stage Coach Road	0.70km North of Bellrock Mill Street 0.55km East of Stage Coach Road	Surface Treated Surface Treated	700 550	2027 2027	77.08 83.21	25.6 42.5	4.8 Routine Maintenance 5.9 Minor Rehabilitation Treatment	ST-Slurry ST-SST	\$13,259.79 \$15,545.46
54450 Perth Road 10	4.10km North of Perth Road Crescent	9.60km North of Perth Road Crescent	Hot Mix Asphalt	5500	2027	83.77	71	9.6 Preventative Maintenance	HMA-EnhSurf	\$191,282.00
46495 Wellington Street	Battersea Road	United Street	Hot Mix Asphalt	250	2027	81.45	29.8	4.6 Routine Maintenance	HMA-Crack Seal	\$473.56
55830 Road 38 41935 Deyos Road	0.80km North of Snider Road Morey Lane	Piccadilly Road James Wilson Road	Hot Mix Asphalt Surface Treated	750 2500	2027 2028	87.76 45.32	82.9 22.5	8.4 Routine Maintenance 13 Major Rehabilitation Treatment	HMA-Crack Seal ST-FDR & DST	\$1,420.69 \$177,370.58
43615 Lakefield Drive	1.30km South of Holmes Road	Holmes Road	Surface Treated	1300	2028	45.32	28.8	16.6 Major Rehabilitation Treatment	ST-FDR & DST	\$102,480.78
50375 Battersea Road	Larry York Road	Sarah Street	Hot Mix Asphalt	2050	2028	78.69	81.2	14.4 Preventative Maintenance	HMA-EnhSurf	\$72,721.94
42910 Hinchinbrooke Road 40615 Bradshaw Road	Moore Farm Lane Road 38	Desert Lake Road Bob's Lake Road	Surface Treated Hot Mix Asphalt	4400 900	2028 2028	72.36 83.45	17.5 29	4 Minor Rehabilitation Treatment 3.9 Routine Maintenance	ST-SST HMA-Crack Seal	\$118,922.75 \$1,738.93
40525 Boyce Road	0.7km West of Road 38	Road 38	Hot Mix Asphalt	680	2028	76.15	32.1	6.3 Routine Maintenance	HMA-Crack Seal	\$1,738.93
46750 Wolfe Swamp Road	Colebrook Road	Petworth Road	Surface Treated	2900	2028	33.52	25.6	19.4 Major Rehabilitation Treatment	ST-FDR & DST	\$274,333.17
58935 Yarker Road 4 42340 Freeman Road	Wilton Road 18 Gould Lake Road	Road 38 Bedford Road	Hot Mix Asphalt Surface Treated	2050 1950	2028 2028	79.83 33.52	71 22.5	11.9 Routine Maintenance 17.1 Major Rehabilitation Treatment	HMA-Crack Seal ST-FDR & DST	\$3,791.14 \$184,465.40
46405 Washburn Road	Battersea Road	Ida Hill Road	Surface Treated	2000	2028	38.61	29.6	20.4 Major Rehabilitation Treatment	ST-FDR & DST	\$184,465.40
58820 Yarker Road 4	Camden Portland Boundary Road	Wilton Road 18	Hot Mix Asphalt	3750	2028	83.77	71	9.6 Preventative Maintenance	HMA-EnhSurf	\$190,039.91
43870 Leveque Road 40945 Camden Portland Boundary Road	0.10km North of Bellrock Mill Street Colebrook Road	Bellrock Pero Road Petworth Road	Surface Treated Surface Treated	1000 2100	2028 2028	41.22 72.36	9.6 28.8	6.1 Major Rehabilitation Treatment 6.6 Minor Rehabilitation Treatment	ST-FDR & DST ST-SST	\$94,597.64 \$56,758.59
40945 Camden Portland Boundary Road 40465 Bellrock Pepper Street	Bellrock Road	First Lake Road	Hot Mix Asphalt	100	2028	74.72	12.9	2.7 Preventative Maintenance	HMA-Slurry	\$1,182.47
44440 Morrison Road	West End of Road	Wilmer Road	Surface Treated	1200	2028	33.52	22.5	17.1 Major Rehabilitation Treatment	ST-FDR & DST	\$104,057.41
50625 Battersea Road 41290 Church Street (Harrowsmith)	Burnt Hills Road Notre Dame Street	1.70km North of Burnt Hills Road Road 38	Surface Treated Hot Mix Asphalt	1700 100	2028 2028	75.04 78.41	49 21.7	10.1 Minor Rehabilitation Treatment 3.8 Routine Maintenance	ST-SST HMA-Crack Seal	\$45,947.43 \$276.02
50500 Battersea Road	0.10km North of Sarah Street	Burnt Hills Road	Hot Mix Asphalt	2300	2028	79.83	67.9	11.4 Preventative Maintenance	HMA-Crack Seal	\$69,934.69
58705 Wilton Road 18	Yarker Road 4	0.65km West of Road 38	Hot Mix Asphalt	2700	2028	79.83	71	11.9 Preventative Maintenance	HMA-EnhSurf	\$91,675.25
44925 Orser Road 58750 Wilton Road 18	1.20km East of Stage Coach Road 0.37km West of Road 38	Sydenham Road 0.12km West of Road 38	Hot Mix Asphalt Hot Mix Asphalt	100 250	2028 2028	81.3 82.6	32.1 87.5	5 Routine Maintenance 12.6 Preventative Maintenance	HMA-Crack Seal HMA-EnhSurf	\$165.61 \$10,768.93
42955 Hogan Road	West End of Road	U.12km West of Road 38 Wilmer Road	Surface Treated	1900	2028	41.22	22.5	12.6 Preventative Maintenance 14.5 Major Rehabilitation Treatment	ST-FDR & DST	\$10,768.93
51920 Bellrock Road	Bellrock Mill Street	Long Swamp Road	Hot Mix Asphalt	2100	2028	83.77	71	9.6 Preventative Maintenance	HMA-EnhSurf	\$106,422.35
41950 Deyos Road 45115 Portland Avenue	Desert Lake Road Sydenham Church Street	Morey Lane George Street	Surface Treated Hot Mix Asphalt	1100 700	2028 2028	72.36 72.03	22.5 20.8	5.1 Minor Rehabilitation Treatment 4.8 Preventative Maintenance	ST-SST HMA-Slurry	\$19,820.46 \$19,313.69
	y	. g 	, spriait	,00	2028	, 2.03	20.0	2. 22c maintenance	,	-10,010,00

Asset I	Name	Start Position	End Position	Surface Type	Length (m)	Intervention Year C	Condition	Criticality	Risk TreatmentType	Applied Treatment	Budgeted Cost
547	95 Perth Road 10	0.85km North of McComish Lane	6.00km North of McComish Lane	Hot Mix Asphalt	5150	2028	83.77	71	9.6 Preventative Maintenance	HMA-EnhSurf	\$182,691.70
	75 Wilton Road 18	0.12km West of Road 38	Road 38	Hot Mix Asphalt	120	2028	82.6	87.5	12.6 Preventative Maintenance	HMA-EnhSurf	\$6,689.40
450	85 Pine Ridge Road	Road 38	East End of Road	Hot Mix Asphalt	450	2028	89.93	21.7	1.8 Routine Maintenance	HMA-Crack Seal	\$621.05
	00 Stage Coach Road	Campbell Road	Rutledge Road	Hot Mix Asphalt	650	2028	79.93	49.8	8.3 Preventative Maintenance	HMA-EnhSurf	\$23,058.18
	90 Perth Road 10 90 New Morin Road	McComish Lane Vanluven Road	0.85km North of McComish Lane Holleford Road	Hot Mix Asphalt Surface Treated	850 1700	2028 2028	83.77 37.28	71 28.8	9.6 Preventative Maintenance 20.4 Major Rehabilitation Treatment	HMA-EnhSurf ST-FDR & DST	\$29,291.48 \$160,815.99
562	90 Rutledge Road	Wheatley Street	Storm Haven Lane	Hot Mix Asphalt	1100	2028	78.32	89.6	16.1 Preventative Maintenance	HMA-EnhSurf	\$57,974.84
	70 Holleford Road	Road 38	0.15km East of Road 38	Hot Mix Asphalt	150	2028	77.03		6.2 Preventative Maintenance	HMA-EnhSurf	\$6,081.28
	40 Colebrook Road		5.30km East of Camden Portland Boundary Road Salmon Lake Road	Surface Treated Surface Treated	1500 2400	2028 2028	41.22 75.04	31.9 54	20.5 Major Rehabilitation Treatment	ST-FDR & DST ST-SST	\$153,721.17 \$75,678.11
	60 Bedford Road 75 River Road	Busch Lane West End of Road	Petworth Road	Surface Treated	250	2028	41.22	20.4	11.2 Minor Rehabilitation Treatment 13.1 Major Rehabilitation Treatment	ST-FDR & DST	\$15,766.27
565	20 Rutledge Road	2.20km East of Sydenham Road	Perth Road 10	Hot Mix Asphalt	5850	2028	79.83	71	11.9 Routine Maintenance	HMA-Crack Seal	\$10,818.61
512	30 Bedford Road	1.2km North of Freeman Road	1.5km North of Freeman Road	Hot Mix Asphalt	300	2028	83.77	60.4	8.1 Routine Maintenance	HMA-Crack Seal	\$662.45
	50 Rutledge Road 70 Burnt Hills Road	Loughborough Portland Road	0.13km West of Sydenham Church Street 0.49km East of Rideau Road	Hot Mix Asphalt Surface Treated	1400 1700	2028 2028	82.88 45.32	76.2 28.8	10.8 Preventative Maintenance 16.6 Major Rehabilitation Treatment	HMA-EnhSurf ST-FDR & DST	\$49,663.76 \$134,013.33
	80 Davey Drive	0.61km West of Carrying Place Road South End of Road	Maple Drive	Hot Mix Asphalt	450	2028	76.15	20.8	4.1 Routine Maintenance	HMA-Crack Seal	\$134,013.33
414	25 Colebrook Road	2.70km East of Camden Portland Boundary Ro	3.80km East of Camden Portland Boundary Road	Surface Treated	1100	2028	37.28	28.8	20.4 Major Rehabilitation Treatment	ST-FDR & DST	\$112,728.86
452	65 Railton Road	Sydenham Road	0.05km East of Sydenham Road	Hot Mix Asphalt	50	2028	82.2	45.8	6.8 Preventative Maintenance	HMA-Slurry	\$1,241.59
	01 Burnt Hills Road	1.8km East of Battersea Road	5.0km East of Battersea Road	Surface Treated	3250 1400	2028 2028	41.22 79.83	28.8 74.2	18.5 Major Rehabilitation Treatment	ST-FDR & DST	\$307,442.34 \$70,948.23
	05 Perth Road 10 00 Cemetery Road	Perth Road Crescent Water Street	1.40km North of Perth Road Crescent North End of Road	Hot Mix Asphalt Hot Mix Asphalt	50	2028	76.15		12.4 Preventative Maintenance 2.5 Routine Maintenance	HMA-EnhSurf HMA-Crack Seal	\$69.01
	30 Verona Street	Verona Sand Road	North End of Road	Hot Mix Asphalt	900	2028	89.93	24.8	2 Routine Maintenance	HMA-Crack Seal	\$1,490.51
441	70 Mary Moore Road	Church Road (Bellrock)	2.07km North of Church Road (Bellrock)	Surface Treated	2200	2028	37.28	25.6	18.2 Major Rehabilitation Treatment	ST-FDR & DST	\$190,771.91
	30 Bradshaw Road	Bob's Lake Road	Steele Road	Hot Mix Asphalt	1250	2028	79.39	29	4.9 Routine Maintenance	HMA-Crack Seal	\$2,415.18
	85 Bank Street 65 Main Street	Road 38 Bellrock Road	Revell Road Bellrock Mill Street	Hot Mix Asphalt Hot Mix Asphalt	400 450	2028 2028	89.93 89.93	21.7 21.7	1.8 Routine Maintenance 1.8 Routine Maintenance	HMA-Crack Seal HMA-Crack Seal	\$662.45 \$496.84
406	90 Brewery Street	William Street	Sydenham Mill Street	Hot Mix Asphalt	200	2028	81.45	24.8	3.8 Routine Maintenance	HMA-Crack Seal	\$386.43
553	70 Road 38	0.70km North of Hinchinbrooke Road	Verona Sand Road	Hot Mix Asphalt	3900	2028	87.76	85	8.6 Routine Maintenance	HMA-Crack Seal	\$8,073.59
	25 Sydenham Road	Horning Road	2.00km North of Horning Road	Hot Mix Asphalt	2000	2028	82.88	85	12.1 Preventative Maintenance	HMA-EnhSurf	\$91,219.16
	75 Loughborough Portland Road 35 Sydenham Cross Street	Harrowsmith Road Sydenham Mill Street	Alton Road Wheatley Street	Surface Treated Hot Mix Asphalt	1400 150	2028 2028	72.36 78.41	45.6 21.7	10.5 Minor Rehabilitation Treatment 3.8 Routine Maintenance	ST-SST HMA-Crack Seal	\$37,839.06 \$252.56
	90 Wilmer Road	Ritchie Road	Norway Road	Surface Treated	1750	2028	45.32	25.6	14.8 Major Rehabilitation Treatment	ST-FDR & DST	\$137,954.90
434	95 Kingston Road	Road 38	Harrowsmith Road	Hot Mix Asphalt	300	2028	89.93	27.9	2.3 Routine Maintenance	HMA-Crack Seal	\$579.64
	05 Church Street (Harrowsmith)	Road 38	East End of Road	Hot Mix Asphalt	200	2028	81.45	21.7	3.3 Routine Maintenance	HMA-Crack Seal	\$386.43
	70 Piccadilly Road 45 George Street	Road 38 Sydenham Mill Street	Arena Boundary Road Wheatley Street	Hot Mix Asphalt Hot Mix Asphalt	150 150	2028 2028	76.15 82.88	29 76.9	5.7 Routine Maintenance 10.9 Preventative Maintenance	HMA-Crack Seal HMA-EnhSurf	\$248.42 \$5,929.25
	95 Desert Lake Road	Road 38	0.15km West of High Falls Road	Surface Treated	2950	2028	75.04	52.1	10.8 Minor Rehabilitation Treatment	ST-SST	\$79,732.30
507	50 Battersea Road	2.30km North of Burnt Hills Road	4.50km North of Burnt Hills Road	Surface Treated	2200	2028	75.04	49	10.1 Minor Rehabilitation Treatment	ST-SST	\$69,371.61
	50 Battersea Road	Sunbury Road	Larry York Road	Hot Mix Asphalt	5200	2028	83.77	74.2	10 Preventative Maintenance	HMA-EnhSurf	\$176,559.74
	50 Perth Road 10 45 Lakeview Drive	9.60km North of Perth Road Crescent Salmon Drive	Roushorn Road Pine Ridge Road	Hot Mix Asphalt Hot Mix Asphalt	1200 150	2028 2028	83.77 76.15	71 12.9	9.6 Preventative Maintenance 2.5 Routine Maintenance	HMA-EnhSurf HMA-Crack Seal	\$41,960.81 \$248.42
	50 Washburn Road	1.00km East of Factory Road	East End of Road	Surface Treated	3150	2028	42.66	29.6	18.4 Major Rehabilitation Treatment	ST-FDR & DST	\$297,982.58
403	45 Battersea Water Street	North End of Road	Battersea Road	Hot Mix Asphalt	100	2028	79.87	21.7	3.6 Routine Maintenance	HMA-Crack Seal	\$193.21
	66 Milburn Road	Battersea Road	Ida Hill Road	Surface Treated	850	2028	45.32	31.9	18.4 Major Rehabilitation Treatment	ST-FDR & DST	\$80,408.00
	88 Deer Creek Drive 45 Whitetail Court	0.4km North of Spooner Road Fawn Brook Drive	Whitetail Court North End of Road	Hot Mix Asphalt Hot Mix Asphalt	560 240	2028 2028	77.69 79.39	20.8 16.7	3.8 Routine Maintenance 2.8 Routine Maintenance	HMA-Crack Seal HMA-Crack Seal	\$927.43 \$397.47
	05 Rutledge Road	Storm Haven Lane	2.20km East of Sydenham Road	Hot Mix Asphalt	2750	2028	82.88	74.2	10.5 Preventative Maintenance	HMA-EnhSurf	\$126,819.97
557	15 Road 38	Desert Lake Road	0.80km North of Snider Road	Hot Mix Asphalt	3100	2028	87.76	82.9	8.4 Routine Maintenance	HMA-Crack Seal	\$6,845.30
	55 Bunker Hill Road	Westport Road	James Wilson Road	Surface Treated	2600	2028	72.36	22.5	5.1 Minor Rehabilitation Treatment	ST-SST	\$58,560.45
	55 Perth Road 10 55 Sydenham Road	Roushorn Road 1.45km North of Keeley Road	Clear Lake Road Rutledge Road	Hot Mix Asphalt Hot Mix Asphalt	500 350	2028 2028	83.77 82.88	71 82.9	9.6 Preventative Maintenance 11.8 Preventative Maintenance	HMA-EnhSurf HMA-EnhSurf	\$17,737.06 \$15,963.35
	60 George Street	Wheatley Street	Portland Avenue	Hot Mix Asphalt	200	2028	82.88	76.9	10.9 Preventative Maintenance	HMA-EnhSurf	\$9,020.56
422	80 Four Seasons Drive	Holmes Road	North End of Road	Hot Mix Asphalt	1350	2028	79.39	24	4.1 Routine Maintenance	HMA-Crack Seal	\$2,235.76
	60 Henderson Road	Wilton Road 18	Yarker Road 4	Surface Treated	1600	2028	29.94	23.8	18.6 Major Rehabilitation Treatment	ST-FDR & DST	\$148,833.63
	95 Maple Drive 05 Buck Bay Road	Road 38 Westport Road	East End of Road 0.3km North of Westport Road	Hot Mix Asphalt Hot Mix Asphalt	550 200	2028 2028	81.3 79.39	24 32.1	3.7 Routine Maintenance 5.5 Routine Maintenance	HMA-Crack Seal HMA-Crack Seal	\$910.87 \$331.22
	75 Rutledge Road	0.13km West of Sydenham Church Street	Wheatley Street	Hot Mix Asphalt	550	2028	82.6	89.6	12.9 Preventative Maintenance	HMA-EnhSurf	\$27,872.52
451	90 Quinn Road East	Road 38	East End of Road	Surface Treated	1600	2028	41.22	22.5	14.5 Major Rehabilitation Treatment	ST-FDR & DST	\$131,175.40
	85 Holleford Road	0.15km East of Road 38	Vanluven Road	Surface Treated	1600	2028	41.22	28.8	18.5 Major Rehabilitation Treatment	ST-FDR & DST	\$151,356.23
	08 Fawn Brook Drive 65 Sydenham Walker Road	0.40km North of Spooner Road Rock Quarry Lane	Whitetail Court Sydenham Church Street	Hot Mix Asphalt Hot Mix Asphalt	260 400	2028 2028	79.39 76.15	20.8	3.5 Routine Maintenance 5.7 Preventative Maintenance	HMA-Crack Seal HMA-Slurry	\$430.59 \$9,459.76
	15 Battersea Cross Street	Wellington Street	Battersea Road	Hot Mix Asphalt	100	2028	79.87	21.7	3.6 Routine Maintenance	HMA-Crack Seal	\$165.61
411	10 Canoe Lake Road	3.0km South of Westport Road	3.4km South of Westport Road	Hot Mix Asphalt	350	2028	83.45	25.8	3.5 Routine Maintenance	HMA-Crack Seal	\$579.64
	40 Maria Street	Notre Dame Street	Road 38	Hot Mix Asphalt	100	2028	78.41	21.7	3.8 Routine Maintenance	HMA-Crack Seal	\$220.82
	90 Walsh Road 25 Battersea Road	Perth Road 10 Moreland Dixon Road	0.15km East of Perth Road 10 Sunbury Road	Hot Mix Asphalt Hot Mix Asphalt	650 500	2028 2028	77.69 82.6	12.9 87.5	Routine Maintenance Preventative Maintenance	HMA-Crack Seal HMA-EnhSurf	\$717.65 \$18,497.22
	85 Factory Road	Washburn Road	Sunbury Road	Surface Treated	1400	2028	29.94	20.4	16 Major Rehabilitation Treatment	ST-FDR & DST	\$121,400.31
447	55 Oak Bluffs Road	South End of Road	Alf Patterson Road	Hot Mix Asphalt	3050	2028	83.45	23.8	3.2 Routine Maintenance	HMA-Crack Seal	\$5,051.17
	85 Bradford Road	2.00km East of Camden Portland Boundary Roa		Surface Treated	2500	2028	47.59	39.4	21.2 Major Rehabilitation Treatment	ST-FDR & DST	\$236,494.11
	25 Wilton Road 18 75 Battersea Road	0.65km West of Road 38 1.70km North of Burnt Hills Road	0.37km West of Road 38 2.30km North of Burnt Hills Road	Hot Mix Asphalt Surface Treated	280 600	2028 2028	78.32 75.04	87.5 62.3	15.8 Preventative Maintenance 12.9 Minor Rehabilitation Treatment	HMA-EnhSurf ST-SST	\$17,027.58 \$16,216.74
	85 Deer Creek Drive	Spooner Road	0.4km North of Spooner Road	Surface Treated	400	2028	63.01	17.5	5.9 Minor Rehabilitation Treatment	ST-SST	\$10,811.16
440	35 Lower Round Lake Road	Ernie Road	East End of Road	Surface Treated	1450	2028	37.28	25.6	18.2 Major Rehabilitation Treatment	ST-FDR & DST	\$141,738.80
	20 Sydenham Church Street	William Street	Portland Avenue	Hot Mix Asphalt	400	2028	76.15	24	4.7 Preventative Maintenance	HMA-Slurry	\$9,459.76
	50 Amelia Street 35 Bellrock Mill Street	Brewery Street Bellrock Road	William Street First Lake Road	Hot Mix Asphalt Hot Mix Asphalt	200 250	2028 2028	78.41 89.93	21.7 21.7	3.8 Routine Maintenance 1.8 Routine Maintenance	HMA-Crack Seal HMA-Crack Seal	\$463.71 \$345.03
	95 Colebrook Road	Camden Portland Boundary Road	1.70km East of Camden Portland Boundary Road	Surface Treated	1700	2028	37.28	28.8	20.4 Major Rehabilitation Treatment	ST-FDR & DST	\$174,217.33
	70 Trousdale Road	Hinchinbrooke Road	Holleford Road	Surface Treated	1700	2028	31.08		18.1 Major Rehabilitation Treatment	ST-FDR & DST	\$166,176.53
418	00 Deer Run Way	Fox Ridge Trail	Bedford Road	Hot Mix Asphalt	450	2028	76.15	20.8	4.1 Routine Maintenance	HMA-Crack Seal	\$745.25
	00 Bedford Road	Portland Avenue	Alton Road	Hot Mix Asphalt	1000	2028	82.88	76.9	10.9 Preventative Maintenance	HMA-EnhSurf	\$40,541.85
	90 Bedford Road 00 Verona Sand Road	1.00km North of Salmon Lake Road McMahon Drive	Desert Lake Road Road 38	Surface Treated Hot Mix Asphalt	3600 250	2028 2028	75.04 89.93	50.8 32.9	10.5 Minor Rehabilitation Treatment 2.7 Routine Maintenance	ST-SST HMA-Crack Seal	\$97,300.43 \$462.33
	10 Sydenham Mill Street	Rutledge Road	George Street	Hot Mix Asphalt	400	2028	82.88	70.6	10 Preventative Maintenance	HMA-EnhSurf	\$18,041.12
400	45 Alton Road	Loughborough Portland Road	Bedford Road	Surface Treated	3700	2028	47.59	42.5	22.9 Major Rehabilitation Treatment	ST-FDR & DST	\$350,011.28
	55 Carrying Place Road	South End of Road	1.0km South of Burnt Hills Road	Surface Treated	4800	2028	72.36		5.9 Minor Rehabilitation Treatment	ST-SST	\$129,733.91
	80 Sydenham William Street 65 Latimer Road	Rutledge Road Perth Road 10	Sydenham Mill Street Round Lake Road	Hot Mix Asphalt Hot Mix Asphalt	500 450	2028 2028	89.97 89.93	44.8 31	3.7 Routine Maintenance 2.6 Routine Maintenance	HMA-Crack Seal HMA-Crack Seal	\$1,076.48 \$745.25
	90 Wilton Road 18	3.6km West of Yarker Road 4	Yarker Road 4	Hot Mix Asphalt	3600	2028	79.83	71	11.9 Preventative Maintenance	HMA-EnhSurf	\$122,233.67
446	95 Norway Road	McFadden Road	Wilmer Road	Surface Treated	1900	2028	41.22	25.6	16.5 Major Rehabilitation Treatment	ST-FDR & DST	\$149,779.60
	35 Sunbury Road	Battersea Road	0.60km West of Factory Road	Hot Mix Asphalt	3400	2028	76.48		13.9 Preventative Maintenance	HMA-EnhSurf	\$120,612.00
	35 Bellrock Road 15 Harrowsmith Road	Long Swamp Road 0.45km East of Road 38	Cross Road Loughborough Portland Road	Hot Mix Asphalt Hot Mix Asphalt	3200 3200	2028 2028	79.83 82.88	71 74.2	11.9 Preventative Maintenance 10.5 Preventative Maintenance	HMA-EnhSurf HMA-EnhSurf	\$113,517.17 \$162,167.39
	30 Westport Road	1.10km East of Lee Road	0.76km West of Bresee Road	Hot Mix Asphalt	1300	2028	79.83	57.3	9.6 Preventative Maintenance	HMA-EnhSurf	\$59,292.45
581		4.30km South of Moreland Dixon Road	Moreland Dixon Road	Hot Mix Asphalt	4300	2028	75.1	74.2	15.3 Preventative Maintenance	HMA-EnhSurf	\$156,896.95
	00 Battersea Road		Perth Road 10	Hot Mix Asphalt	50	2028	79.87	29.8	4.9 Preventative Maintenance	HMA-EnhSurf	\$1,520.32
500 467	10 Wilmer Road	0.05km West of Perth Road 10	2 Folias Face (1) 11 E. 1	c =			80.03	32.7	5.4 Minor Rehabilitation Treatment	ST-SST	\$35,136.27
500 467 455		0.05km West of Perth Road 10 2.20km East of Latimer Road Bellrock Road	3.50km East of Latimer Road Bellrock Mill Street	Surface Treated Hot Mix Asphalt	1300 250	2028 2028	83.45	20.8	2.8 Routine Maintenance	HMA-Crack Seal	\$207.02
500 467 455 449	10 Wilmer Road 55 Round Lake Road	2.20km East of Latimer Road									
500 467 455 449 421	10 Wilmer Road 55 Round Lake Road 80 Percy Street 45 First Lake Road 75 McGarvey Road	2.20km East of Latimer Road Bellrock Road Bellrock Mill Street Battersea Road	Bellrock Mill Street 0.70km North of Bellrock Mill Street 0.15km North of Battersea Road	Hot Mix Asphalt Surface Treated Surface Treated	250 700 150	2028 2028 2028	83.45 72.36 33.52	20.8 25.6 25.6	2.8 Routine Maintenance 5.9 Minor Rehabilitation Treatment 19.4 Major Rehabilitation Treatment	HMA-Crack Seal ST-SST ST-FDR & DST	\$207.02 \$15,766.27 \$14,189.65
500 467 455 449 421 442 511	10 Wilmer Road 65 Round Lake Road 80 Percy Street 45 First Lake Road 75 McGarvey Road 15 Bedford Road	2.20km East of Latimer Road Bellrock Road Bellrock Mill Street Battersea Road Alton Road	Bellrock Mill Street 0.70km North of Bellrock Mill Street 0.15km North of Battersea Road Freeman Road	Hot Mix Asphalt Surface Treated Surface Treated Surface Treated	250 700 150 3850	2028 2028 2028 2028	83.45 72.36 33.52 75.04	20.8 25.6 25.6 57.1	2.8 Routine Maintenance 5.9 Minor Rehabilitation Treatment 19.4 Major Rehabilitation Treatment 11.8 Minor Rehabilitation Treatment	HMA-Crack Seal ST-SST ST-FDR & DST ST-SST	\$207.02 \$15,766.27 \$14,189.65 \$104,057.41
500 467 455 449 421 447 511	10 Wilmer Road 55 Round Lake Road 80 Percy Street 45 First Lake Road 75 McGarvey Road	2.20km East of Latimer Road Bellrock Road Bellrock Mill Street Battersea Road	Bellrock Mill Street 0.70km North of Bellrock Mill Street 0.15km North of Battersea Road	Hot Mix Asphalt Surface Treated Surface Treated	250 700 150	2028 2028 2028	83.45 72.36 33.52	20.8 25.6 25.6 57.1 7.5	2.8 Routine Maintenance 5.9 Minor Rehabilitation Treatment 19.4 Major Rehabilitation Treatment	HMA-Crack Seal ST-SST ST-FDR & DST	\$207.02 \$15,766.27 \$14,189.65

Asset ID	Name	Start Position	End Position	Surface Type	Length (m)	Intervention Year	Condition	Criticality	Risk	TreatmentType	Applied Treatment	Budgeted Cost
56980	Sunbury Road	Brewer Lake Road	1.30km East of Brewer Lake Road	Surface Treated	1300	2028	71.19	67.7	16.2	2 Preventative Maintenance	HMA-EnhSurf	\$46,116.35
	Church Road (Bellrock)	Bellrock Road	Mary Moore Road	Surface Treated	1500	2029		22.5		Major Rehabilitation Treatment	ST-FDR & DST	\$120,612.00
	Boyce Road Frontenac Road	0.7km West of Road 38 Mount Chesney Road	Road 38 Battersea Road	Hot Mix Asphalt Surface Treated	680 500	2029 2029		32.1 22.5		7 Preventative Maintenance 5 Major Rehabilitation Treatment	HMA-Slurry ST-FDR & DST	\$15,036.30 \$44,224.40
	Perth Road 10	North Shore Crescent	Perth Road Crescent	Hot Mix Asphalt	5300	2029		74.2		Routine Maintenance	HMA-Crack Seal	\$10,197.46
	Yarker Road 4	Wilton Road 18	Road 38	Hot Mix Asphalt	2050	2029		71		Preventative Maintenance	HMA-EnhSurf	\$70,997.39
	Murvale Road Mary Moore Road	Murton Road 2.07km North of Church Road (Bellrock)	Scanlan Road 3.17km North of Church Road (Bellrock)	Surface Treated Surface Treated	1550 1100	2029 2029		28.8 25.6		5 Minor Rehabilitation Treatment 2 Major Rehabilitation Treatment	ST-SST ST-FDR & DST	\$46,292.03 \$106,138.56
	Wellington Street	United Street	Milburn Road	Surface Treated	550	2029		25.6		Major Rehabilitation Treatment	ST-FDR & DST	\$53,069.28
	McConnell Road	South End of Road	Clark Road	Surface Treated	1600	2029		20.6		Major Rehabilitation Treatment	ST-FDR & DST	\$102,922.24
	Perth Road 10 Desert Lake Road	3.90km North of Perth Road Crescent 1.90km West of Bedford Road	4.10km North of Perth Road Crescent 1.70km West of Bedford Road	Hot Mix Asphalt Surface Treated	200 200	2029 2029		71 49		Routine Maintenance Minor Rehabilitation Treatment	HMA-Crack Seal ST-SST	\$402.04 \$5,513.69
	Rideau Road	Burnt Hills Road	0.75km North of Burnt Hills Road	Surface Treated	950	2029		22.5		Major Rehabilitation Treatment	ST-FDR & DST	\$76,387.60
	North Shore Road	North Shore Crescent	Hewlett Packard Road	Surface Treated	5800	2029		25.6		2 Major Rehabilitation Treatment	ST-FDR & DST	\$559,639.66
	Sunbury Road Murvale Road	Hitchcock Drive Scanlan Road	Brewer Lake Road Amey Road	Surface Treated Surface Treated	1400 1400	2029 2029		67.7 28.8		2 Preventative Maintenance 5 Minor Rehabilitation Treatment	HMA-EnhSurf ST-SST	\$50,657.04 \$41,812.16
44995	Perth Road Crescent	Perth Road 10	Perth Road 10	Hot Mix Asphalt	600	2029	77.03	26.7	5.:	L Preventative Maintenance	HMA-EnhSurf	\$21,710.16
	Burnt Hills Road	1.2km East of Battersea Road	1.4km East of Battersea Road	Surface Treated	200	2029		28.8		Major Rehabilitation Treatment	ST-FDR & DST	\$19,297.92
	Milburn Road Desert Lake Road	2.9km East of Battersea Road Bauder Drive	0.45km East of Ormsbee Road Deyos Road	Surface Treated Surface Treated	1450 2200	2029 2029		28.8 49		5 Minor Rehabilitation Treatment L Minor Rehabilitation Treatment	ST-SST ST-SST	\$39,974.26 \$70,759.04
	Westport Road	Bresee Road	Concession 12	Surface Treated	1400	2029		57.1	9.5	Routine Maintenance	HMA-Crack Seal	\$2,814.28
	Wilmer Road	Norway Road	0.05km West of Perth Road 10	Surface Treated	700	2029		25.6		Major Rehabilitation Treatment	ST-FDR & DST	\$56,285.60
	Harrowsmith Road Rutledge Road	Road 38 2.20km East of Sydenham Road	0.45km East of Road 38 Perth Road 10	Hot Mix Asphalt Hot Mix Asphalt	450 5850	2029 2029		87.5 71		Routine Maintenance Preventative Maintenance	HMA-Crack Seal HMA-EnhSurf	\$865.82 \$202,602.31
	Westport Road	0.20km East of Burridge Road	1.10km East of Lee Road	Surface Treated	2500	2029		54		2 Minor Rehabilitation Treatment	ST-SST	\$80,408.00
	Burnt Hills Road	Battersea Road	1.2km East of Battersea Road	Surface Treated	1200	2029		28.8		Major Rehabilitation Treatment	ST-FDR & DST	\$115,787.52
	William Street Holmes Road	Rutledge Road Davidson Road	Church Street (Harrowsmith) Latimer Road	Hot Mix Asphalt Surface Treated	200 1400	2029 2029		26.7 28.8		7 Routine Maintenance 1 Major Rehabilitation Treatment	HMA-Crack Seal ST-FDR & DST	\$402.04 \$157,599.67
	Bedford Road	1.2km North of Freeman Road	1.5km North of Freeman Road	Hot Mix Asphalt	300	2029		60.4		Preventative Maintenance	HMA-EnhSurf	\$12,405.81
53530	Moreland Dixon Road	Perth Road 10	Battersea Road	Hot Mix Asphalt	4150	2029	88.37	71	6.8	Routine Maintenance	HMA-Crack Seal	\$7,984.80
	Desert Lake Road Wheatley Street	1.70km West of Bedford Road Rutledge Road	Bedford Road George Street	Surface Treated Hot Mix Asphalt	1700 550	2029 2029		45.8 24.8		Minor Rehabilitation Treatment Preventative Maintenance	ST-SST HMA-EnhSurf	\$54,677.44 \$22,175.38
	Murton Road	1.35km East of Road 38	Murvale Road	Surface Treated	900	2029		28.8		Major Rehabilitation Treatment	ST-FDR & DST	\$94,077.36
43600	Lakefield Drive	2.00km South of Holmes Road	1.30km South of Holmes Road	Surface Treated	700	2029	45.32	28.8	16.6	Major Rehabilitation Treatment	ST-FDR & DST	\$67,542.72
	Perth Road 10	Spooner Road Watson Road	Moreland Dixon Road	Hot Mix Asphalt	5400	2029		85		Routine Maintenance	HMA-Crack Seal	\$13,956.53
	Boyce Road Perth Road 10	1.40km North of Perth Road Crescent	0.7km West of Road 38 3.90km North of Perth Road Crescent	Surface Treated Hot Mix Asphalt	1780 2500	2029 2029		28.8 71		5 Minor Rehabilitation Treatment 3 Routine Maintenance	ST-SST HMA-Crack Seal	\$49,071.85 \$5,025.50
52610	Desert Lake Road	0.15km West of High Falls Road	0.15km East of High Falls Road	Surface Treated	300	2029	85.04	52.1	6.4	1 Minor Rehabilitation Treatment	ST-SST	\$9,648.96
	Road 38	Wilton Road 18	Harrowsmith Road	Hot Mix Asphalt	80	2029		98.3		Routine Maintenance	HMA-Crack Seal	\$287.17
	Collins Drive Perth Road 10	Autumn Ridge Drive Clear Lake Road	West End of Road McComish Lane	Surface Treated Hot Mix Asphalt	150 2100	2029 2029		9.6 71		Major Rehabilitation Treatment Routine Maintenance	ST-FDR & DST HMA-Crack Seal	\$16,885.68 \$6,030.60
42115	Fellows Road	West End of Road	Murvale Road	Surface Treated	800	2029	29.94	9.6	7.5	Major Rehabilitation Treatment	ST-FDR & DST	\$51,461.12
	Lower Round Lake Road	Round Lake Road	Ernie Road	Surface Treated	2100	2029		28.8		5 Major Rehabilitation Treatment	ST-FDR & DST	\$222,890.97
	Washburn Road Milburn Road	Factory Road 1.80km South of Wellington Street	1.00km East of Factory Road Wellington Street	Surface Treated Surface Treated	1000 1800	2029 2029		28.8 22.5		5 Major Rehabilitation Treatment L Minor Rehabilitation Treatment	ST-FDR & DST ST-SST	\$96,489.60 \$49,623.22
	Holmes Road	Silverwood Drive	Davidson Road	Surface Treated	900	2029		31.9		Major Rehabilitation Treatment	ST-FDR & DST	\$86,840.64
	Point Road	Wheatley Street	East End of Road	Hot Mix Asphalt	250	2029		21.7		7 Preventative Maintenance	HMA-EnhSurf	\$13,439.62
	Davidson Road Green Bay Road	Mowoods Lane Burns Road	Latimer Road Burridge Road	Surface Treated Surface Treated	1300 2900	2029 2029		22.5 22.5		L Minor Rehabilitation Treatment L Major Rehabilitation Treatment	ST-SST ST-FDR & DST	\$35,838.99 \$279,819.83
	Wilmer Road	McFadden Road	Ritchie Road	Surface Treated	800	2029		25.6		3 Major Rehabilitation Treatment	ST-FDR & DST	\$64,326.40
	Piccadilly Road	Road 38	Arena Boundary Road	Hot Mix Asphalt	150	2029		29		Preventative Maintenance	HMA-Slurry	\$3,618.36
	Campbell Road Westport Road	Murvale Road Concession 12	Stage Coach Road Devil Lake Road	Surface Treated Surface Treated	2000 1350	2029 2029		28.8 57.1		Minor Rehabilitation Treatment Routine Maintenance	ST-SST HMA-Crack Seal	\$58,812.71 \$2,713.77
	Stage Coach Road	Orser Road	Railton Road	Surface Treated	2900	2029		28.8		5 Major Rehabilitation Treatment	ST-FDR & DST	\$261,165.17
	Holleford Road	Deer Park Lane	Desert Lake Road	Surface Treated	2700	2029		25.6		L Major Rehabilitation Treatment	ST-FDR & DST	\$303,942.23
	Abernathy Road Sydenham Road	Ida Hill Road Orser Road	0.8km East of Ida Hill Road 1.45km North of Keeley Road	Surface Treated Hot Mix Asphalt	800 5250	2029 2029		22.5 82.9		Minor Rehabilitation Treatment Routine Maintenance	ST-SST HMA-Crack Seal	\$22,054.76 \$13,568.85
	Westport Road	New Road	0.20km East of Burridge Road	Surface Treated	3400	2029		54		2 Minor Rehabilitation Treatment	ST-SST	\$109,354.88
	Perth Road 10	0.70km North of Moreland Dixon Road	North Shore Crescent	Hot Mix Asphalt	3100	2029		85		Major Rehabilitation Treatment	HMA-FDR & EAS & Ovi	
	Amey Road Railton Road	West End of Road 0.05km East of Sydenham Road	Murvale Road Cliffside Drive	Surface Treated Surface Treated	950 2900	2029 2029		22.5 45.6		Major Rehabilitation Treatment Major Rehabilitation Treatment	ST-FDR & DST ST-FDR & DST	\$61,110.08 \$298,474.48
	Road 38	Murton Road	0.50km South of Kingston Road	Hot Mix Asphalt	5350	2029		85		Routine Maintenance	HMA-Crack Seal	\$12,290.94
	Arena Boundary Road	Snider Road	Davey Road	Surface Treated	2150	2029		22.5		3 Major Rehabilitation Treatment	ST-FDR & DST	\$172,877.19
	Ottawa Street Road 38	Railway Street Desert Lake Road	North End of Road 0.80km North of Snider Road	Hot Mix Asphalt Hot Mix Asphalt	100 3100	2029 2029		21.7 82.9		Routine Maintenance Preventative Maintenance	HMA-Crack Seal HMA-EnhSurf	\$172.30 \$128,193.32
	Bauder Road	Desert Lake Road	East End of Road	Surface Treated	1200	2029		22.5		1 Major Rehabilitation Treatment	ST-FDR & DST	\$77,191.68
	Notre Dame Street	Colebrook Road	Church Street (Harrowsmith)	Hot Mix Asphalt	350	2029		27.9		Routine Maintenance	HMA-Crack Seal	\$703.57
	German Road Davidson Road	Long Swamp Road Perth Road 10	0.20km South of Long Swamp Road Holmes Road	Surface Treated Surface Treated	200 500	2029 2029		25.6 28.8		Minor Rehabilitation Treatment Major Rehabilitation Treatment	ST-SST ST-FDR & DST	\$4,870.43 \$48,244.80
	North Shore Crescent	Perth Road 10	Perth Road 10	Surface Treated	1100	2029		25.6		2 Major Rehabilitation Treatment	ST-FDR & DST	\$106,138.56
	Bedford Road	Salmon Lake Road	1.00km North of Salmon Lake Road	Surface Treated	1000	2029		50.8		Minor Rehabilitation Treatment	ST-SST	\$27,568.46
	Goodrich Street Road 38	Percy Street Harrowsmith Road	Main Street 0.56km North of Harrowsmith Road	Hot Mix Asphalt Hot Mix Asphalt	100 560	2029 2029		12.9 98.3		7 Routine Maintenance L Routine Maintenance	HMA-Crack Seal HMA-Crack Seal	\$114.87 \$2,010.20
	Bellrock Road	West End of Road	Bellrock Mill Street	Hot Mix Asphalt	3350	2029		81.2		2 Routine Maintenance	HMA-Crack Seal	\$6,541.76
	Daley Road	0.60km North of Railton Road	North End of Road	Surface Treated	500	2029		25.6		9 Minor Rehabilitation Treatment	ST-SST	\$13,784.23
	Road 38 Loughborough Portland Road	Bradshaw Road Alton Road	3.30km North of Bradshaw Road Jamieson Road	Hot Mix Asphalt Surface Treated	3300 1350	2029 2029		71 42.5		Routine Maintenance Minor Rehabilitation Treatment	HMA-Crack Seal ST-SST	\$5,685.99 \$37,217.42
	Easy Street	West End of Road	Road 38	Surface Treated	100	2029		9.6		Major Rehabilitation Treatment	ST-FDR & DST	\$8,040.80
	Short Street	Bank Street	North End of Road	Surface Treated	50	2029		17.5		Minor Rehabilitation Treatment	ST-SST	\$1,148.69
	Autumn Ridge Drive Arena Boundary Road	Middle Woodland Drive 2.15km East of Davey Road	South End of Road Piccadilly Road	Surface Treated Hot Mix Asphalt	300 450	2029 2029		9.6 25.8		5 Major Rehabilitation Treatment 4 Preventative Maintenance	ST-FDR & DST HMA-Slurry	\$34,736.25 \$10,855.08
	Bellrock Road	Cross Road	Road 38	Hot Mix Asphalt	1300	2029		71		Routine Maintenance	HMA-Crack Seal	\$2,613.26
	Jamieson Road	Road 38	1.30km East of Road 38	Surface Treated	1300	2029		25.6		2 Major Rehabilitation Treatment	ST-FDR & DST	\$125,436.47
	Holmes Road Keeley Road	Perth Road 10 Sydenham Road	Lakefield Drive 0.30km East of Sydenham Road	Surface Treated Hot Mix Asphalt	1400 300	2029 2029		28.8 45.8		5 Major Rehabilitation Treatment 3 Routine Maintenance	ST-FDR & DST HMA-Crack Seal	\$141,839.71 \$646.14
	Desert Lake Road	2.55km West of Bedford Road	1.90km West of Bedford Road	Surface Treated	650	2029		45.8		2 Minor Rehabilitation Treatment	ST-SST	\$20,906.08
	Road 38	0.56km North of Harrowsmith Road	0.70km North of Hinchinbrooke Road	Hot Mix Asphalt	4750	2029		85		5 Routine Maintenance	HMA-Crack Seal	\$10,912.51
	Lakefield Drive Holmes Road	South End of Road Davidson Road	Holmes Road Moreland Dixon Road	Surface Treated Surface Treated	600 600	2029 2029		28.8 25.6		6 Major Rehabilitation Treatment 6 Major Rehabilitation Treatment	ST-FDR & DST ST-FDR & DST	\$57,893.76 \$57,893.76
	Holmes Road	Lakefield Drive	Davidson Road	Surface Treated	1500	2029		31.9		L Major Rehabilitation Treatment	ST-FDR & DST	\$144,734.39
	Middle Woodlands Drive	Autumn Ridge Drive	South End of Road	Surface Treated	500	2029		9.6		Major Rehabilitation Treatment	ST-FDR & DST	\$56,285.60
	Sunbury Road Desert Lake Road	0.65km West of Hitchcock Drive Deyos Road	Hitchcock Drive Holleford Road	Surface Treated Surface Treated	700 2800	2029 2029		67.7 49		Preventative Maintenance Minor Rehabilitation Treatment	HMA-EnhSurf ST-SST	\$25,328.52 \$90,056.96
	Desert Lake Road Desert Lake Road	0.15km East of High Falls Road	Bauder Drive	Surface Treated	2800 1550	2029		49		Minor Rehabilitation Treatment Minor Rehabilitation Treatment	ST-SST	\$49,852.96
	Carrying Place Road	1.0km South of Burnt Hills Road	Burnt Hills Road	Surface Treated	1050	2029		22.5		L Minor Rehabilitation Treatment	ST-SST	\$28,946.88
	Daley Road	Railton Road	0.60km North of Railton Road	Surface Treated	600	2029		25.6		Minor Rehabilitation Treatment	ST-SST	\$16,541.07
	Forest Road Wallace Road	Murvale Road Camden Portland Boundary Road	Stage Coach Road Mclean Road	Surface Treated Surface Treated	1900 3300	2029 2029		20.6		7 Major Rehabilitation Treatment 5 Major Rehabilitation Treatment	ST-FDR & DST ST-FDR & DST	\$186,385.74 \$318,415.67
	Old Boy Road	Perth Road 10	Holmes Road	Surface Treated	1600	2029		28.8		5 Major Rehabilitation Treatment	ST-FDR & DST	\$164,675.58
	Wilmer Road	Perth Road 10	Perth Road Crescent	Hot Mix Asphalt	50	2029		29.8		Preventative Maintenance	HMA-EnhSurf	\$1,809.18
	Westport Road Rideau Road	0.76km West of Bresee Road 0.75km North of Burnt Hills Road	Bresee Road North End of Road	Surface Treated Surface Treated	1200 100	2029 2029		57.1 22.5		5 Major Rehabilitation Treatment 1 Major Rehabilitation Treatment	ST-FDR & DST ST-FDR & DST	\$135,085.43 \$6,432.64
										,		- 1

Asset ID Name	Start Position	End Position	Surface Type	Length (m)	Intervention Year Co	ondition	Criticality	Risk TreatmentType	Applied Treatment	Budgeted Cost
54450 Perth Road 10	4.10km North of Perth Road Crescent	9.60km North of Perth Road Crescent	Hot Mix Asphalt	5500	2029	88.37	71	6.8 Routine Maintenance	HMA-Crack Seal	\$11,056.10
41695 Davidson Road	Latimer Road	Holmes Road	Surface Treated	1000	2029	41.22	28.8	18.5 Major Rehabilitation Treatment	ST-FDR & DST	\$102,922.24
46495 Wellington Street 45955 Spooner Road	Battersea Road Perth Road 10	United Street East End of Road	Hot Mix Asphalt Surface Treated	250 550	2029 2030	78.41 33.52	29.8 22.5	5.3 Routine Maintenance 17.1 Major Rehabilitation Treatment	HMA-Crack Seal ST-FDR & DST	\$502.55 \$54,130.66
44920 Orser Road	Stage Coach Road	1.20km East of Stage Coach Road	Surface Treated	1200	2030	41.22	28.8	18.5 Major Rehabilitation Treatment	ST-FDR & DST	\$127,945.20
43480 Kingsmere Drive	Railton Road	North End of Road	Surface Treated	700	2030	63.01	15.4	5.2 Minor Rehabilitation Treatment	ST-SST	\$19,683.88
50375 Battersea Road 40615 Bradshaw Road	Larry York Road Road 38	Sarah Street Bob's Lake Road	Hot Mix Asphalt Hot Mix Asphalt	2050 900	2030 2030	87.76 79.39		8.2 Routine Maintenance 4.9 Routine Maintenance	HMA-Crack Seal HMA-Crack Seal	\$4,120.91 \$1,809.18
44005 Loughborough Portland Road	Jamieson Road	Vanluven Road	Surface Treated	700	2030	72.36	42.5	9.7 Minor Rehabilitation Treatment	ST-SST	\$19,683.88
53990 Perth Road 10	North Shore Crescent	Perth Road Crescent	Hot Mix Asphalt	5300	2030	82.88	74.2	10.5 Preventative Maintenance	HMA-EnhSurf	\$187,225.31
41230 Centreville Road 45505 Rosedale Road	Devil Lake Road Alton Road	0.40km East of Devil Lake Road Freeman Road	Surface Treated Surface Treated	400 1350	2030 2030	33.52 49.57	22.5 28.8	17.1 Major Rehabilitation Treatment 14.5 Major Rehabilitation Treatment	ST-FDR & DST ST-FDR & DST	\$39,367.76 \$132,866.17
45580 Round Lake Road	3.50km East of Latimer Road	4.10km East of Latimer Road	Surface Treated	600	2030	45.32	28.8	16.6 Major Rehabilitation Treatment	ST-FDR & DST	\$59,051.63
45220 Railton Road	Murvale Road	Stage Coach Road	Surface Treated	1800	2030	47.59	39.4	21.2 Major Rehabilitation Treatment	ST-FDR & DST	\$206,680.71
58820 Yarker Road 4 43095 Holmes Road	Camden Portland Boundary Road Heska Crescent	Wilton Road 18 Silverwood Drive	Hot Mix Asphalt Surface Treated	3750 600	2030 2030	88.37 37.28	71 28.8	6.8 Routine Maintenance 20.4 Major Rehabilitation Treatment	HMA-Crack Seal ST-FDR & DST	\$10,768.93 \$59,051.63
40465 Bellrock Pepper Street	Bellrock Road	First Lake Road	Hot Mix Asphalt	100	2030	83.45	12.9	1.7 Routine Maintenance	HMA-Crack Seal	\$86.15
55485 Road 38	Verona Sand Road	Pine Ridge Road	Hot Mix Asphalt	1200	2030	55.32	98.3	42.6 Major Rehabilitation Treatment	HMA-FDR & 20vly	\$1,004,552.63
54335 Perth Road 10 41290 Church Street (Harrowsmith)	3.90km North of Perth Road Crescent Notre Dame Street	4.10km North of Perth Road Crescent Road 38	Hot Mix Asphalt Hot Mix Asphalt	200 100	2030 2030	83.77 75.7	71 21.7	9.6 Preventative Maintenance 4.3 Routine Maintenance	HMA-EnhSurf HMA-Crack Seal	\$7,381.45 \$287.17
50500 Battersea Road	0.10km North of Sarah Street	Burnt Hills Road	Hot Mix Asphalt	2300	2030	88.37	67.9	6.5 Routine Maintenance	HMA-Crack Seal	\$3,962.97
58705 Wilton Road 18 44925 Orser Road	Yarker Road 4 1.20km East of Stage Coach Road	0.65km West of Road 38 Sydenham Road	Hot Mix Asphalt Hot Mix Asphalt	2700 100	2030 2030	88.37 77.69	71 32.1	6.8 Routine Maintenance 5.9 Routine Maintenance	HMA-Crack Seal HMA-Crack Seal	\$5,194.93 \$172.30
58750 Wilton Road 18	0.37km West of Road 38	0.12km West of Road 38	Hot Mix Asphalt	250	2030	87.57	87.5	9 Routine Maintenance	HMA-Crack Seal	\$610.24
43075 Holmes Road	Heska Crescent	Heska Crescent	Surface Treated	1350	2030	45.32	28.8	16.6 Major Rehabilitation Treatment	ST-FDR & DST	\$155,010.54
57785 Westport Road 42490 German Road	Buck Bay Road Petworth Road	New Road 1.65km North of Petworth Road	Surface Treated Surface Treated	7700 1650	2030 2030	75.04 37.28	57.1 22.5	11.8 Minor Rehabilitation Treatment 16 Major Rehabilitation Treatment	ST-SST ST-FDR & DST	\$252,609.76 \$162,391.99
51920 Bellrock Road	Bellrock Mill Street	Long Swamp Road	Hot Mix Asphalt	2100	2030	88.37	71	6.8 Routine Maintenance	HMA-Crack Seal	\$6,030.60
45115 Portland Avenue	Sydenham Church Street	George Street	Hot Mix Asphalt	700	2030	83.45	20.8	2.8 Routine Maintenance	HMA-Crack Seal	\$1,407.14
43015 Holleford Road 46105 Switzer Road	Trousdale Road Portland Avenue	New Morin Road North End of Road	Surface Treated Surface Treated	1800 200	2030 2030	37.28 45.32	22.5 13.8	16 Major Rehabilitation Treatment 7.9 Major Rehabilitation Treatment	ST-FDR & DST ST-FDR & DST	\$177,154.90 \$9,841.94
54795 Perth Road 10	0.85km North of McComish Lane	6.00km North of McComish Lane	Hot Mix Asphalt	5150	2030	88.37	71	6.8 Routine Maintenance	HMA-Crack Seal	\$10,352.53
58775 Wilton Road 18	0.12km West of Road 38	Road 38	Hot Mix Asphalt	120	2030	87.57	87.5	9 Routine Maintenance	HMA-Crack Seal	\$379.07
45085 Pine Ridge Road 41065 Canoe Lake Road	Road 38 Holsgrove Lane	East End of Road James Wilson Road	Hot Mix Asphalt Surface Treated	450 2300	2030 2030	85.16 41.22		Routine Maintenance Major Rehabilitation Treatment	HMA-Crack Seal ST-FDR & DST	\$646.14 \$226,364.59
46000 Stage Coach Road	Campbell Road	Rutledge Road	Hot Mix Asphalt	650	2030	89.97	49.8	4.1 Routine Maintenance	HMA-Crack Seal	\$1,306.63
54790 Perth Road 10 53400 Harrowsmith Road	McComish Lane	0.85km North of McComish Lane	Hot Mix Asphalt	850 450	2030 2030	88.37 82.6	71	6.8 Routine Maintenance	HMA-Crack Seal HMA-EnhSurf	\$1,659.85
56290 Rutledge Road	Road 38 Wheatley Street	0.45km East of Road 38 Storm Haven Lane	Hot Mix Asphalt Hot Mix Asphalt	1100	2030	87.57	87.5 89.6	12.6 Preventative Maintenance 9.2 Routine Maintenance	HMA-Crack Seal	\$15,896.49 \$3,285.24
42970 Holleford Road	Road 38	0.15km East of Road 38	Hot Mix Asphalt	150	2030	89.93	32.9	2.7 Routine Maintenance	HMA-Crack Seal	\$344.61
45535 Round Lake Road 50875 Battersea Road	Latimer Road 4.50km North of Burnt Hills Road	1.20km East of Latimer Road East End of Road	Surface Treated Surface Treated	1200 6100	2030 2030	41.22 75.04	25.6 45.8	16.5 Major Rehabilitation Treatment 9.5 Minor Rehabilitation Treatment	ST-FDR & DST ST-SST	\$118,103.27 \$191,542.88
53530 Moreland Dixon Road	Perth Road 10	Battersea Road	Hot Mix Asphalt	4150	2030	83.77	71	9.6 Preventative Maintenance	HMA-EnhSurf	\$146,600.95
56060 Rutledge Road	Loughborough Portland Road	0.13km West of Sydenham Church Street	Hot Mix Asphalt	1400	2030	87.76		7.7 Routine Maintenance	HMA-Crack Seal	\$2,814.28
45265 Railton Road 54105 Perth Road 10	Sydenham Road Perth Road Crescent	0.05km East of Sydenham Road 1.40km North of Perth Road Crescent	Hot Mix Asphalt Hot Mix Asphalt	50 1400	2030 2030	87.78 88.37	45.8 74.2	4.6 Routine Maintenance 7.1 Routine Maintenance	HMA-Crack Seal HMA-Crack Seal	\$90.46 \$4,020.40
53645 Perth Road 10	Spooner Road	Moreland Dixon Road	Hot Mix Asphalt	5400	2030	82.88	85	12.1 Preventative Maintenance	HMA-EnhSurf	\$256,241.91
46765 Wurzl Crescent	Vienna Crescent	0.05km North of Vienna Crescent	Surface Treated	50	2030	67.66	7.5	2 Minor Rehabilitation Treatment	ST-SST	\$1,640.32
54220 Perth Road 10 46330 Verona Street	1.40km North of Perth Road Crescent Verona Sand Road	3.90km North of Perth Road Crescent North End of Road	Hot Mix Asphalt Hot Mix Asphalt	2500 900	2030 2030	83.77 85.16	71 24.8	9.6 Preventative Maintenance 3 Routine Maintenance	HMA-EnhSurf HMA-Crack Seal	\$92,268.18 \$1,550.73
42700 Greenfield Road	0.77km East of Perth Road 10	Duff Road	Surface Treated	830	2030	45.32	28.8	16.6 Major Rehabilitation Treatment	ST-FDR & DST	\$81,688.09
40630 Bradshaw Road	Bob's Lake Road	Steele Road	Hot Mix Asphalt	1250	2030	76.15	29	5.7 Routine Maintenance	HMA-Crack Seal	\$2,512.75
40285 Bank Street 44065 Main Street	Road 38 Bellrock Road	Revell Road Bellrock Mill Street	Hot Mix Asphalt Hot Mix Asphalt	400 450	2030 2030	85.16 85.16	21.7 21.7	Routine Maintenance Routine Maintenance	HMA-Crack Seal HMA-Crack Seal	\$689.21 \$516.91
40690 Brewery Street	William Street	Sydenham Mill Street	Hot Mix Asphalt	200	2030	78.41	24.8	4.4 Routine Maintenance	HMA-Crack Seal	\$402.04
55370 Road 38	0.70km North of Hinchinbrooke Road	Verona Sand Road	Hot Mix Asphalt	3900	2030	78.69	85	15 Routine Maintenance	HMA-Crack Seal	\$8,399.76
41335 Clark Road 54680 Perth Road 10	McConnell Road Clear Lake Road	East End of Road McComish Lane	Surface Treated Hot Mix Asphalt	900 2100	2030 2030	45.32 83.77	17.5 71	10.1 Major Rehabilitation Treatment 9.6 Preventative Maintenance	ST-FDR & DST HMA-EnhSurf	\$56,099.05 \$110,721.81
57325 Sydenham Road	Horning Road	2.00km North of Horning Road	Hot Mix Asphalt	2000	2030	87.76		8.6 Routine Maintenance	HMA-Crack Seal	\$5,169.09
45835 Silverwood Drive	Holmes Road	North End of Road	Surface Treated	950	2030	45.32	28.8	16.6 Major Rehabilitation Treatment	ST-FDR & DST	\$93,498.42
46135 Sydenham Cross Street 43495 Kingston Road	Sydenham Mill Street Road 38	Wheatley Street Harrowsmith Road	Hot Mix Asphalt Hot Mix Asphalt	150 300	2030 2030	75.7 85.16	21.7 27.9	4.3 Preventative Maintenance 3.4 Routine Maintenance	HMA-EnhSurf HMA-Crack Seal	\$4,824.31 \$603.06
41305 Church Street (Harrowsmith)	Road 38	East End of Road	Hot Mix Asphalt	200	2030	78.41	21.7	3.8 Routine Maintenance	HMA-Crack Seal	\$402.04
46030 Steele Road 42445 George Street	South End of Road Sydenham Mill Street	Bradshaw Road	Surface Treated Hot Mix Asphalt	2200 150	2030 2030	45.32 87.76	22.5 76.9	13 Major Rehabilitation Treatment 7.8 Routine Maintenance	ST-FDR & DST HMA-Crack Seal	\$180,435.54 \$335.99
50250 Battersea Road	Sunbury Road	Wheatley Street Larry York Road	Hot Mix Asphalt	5200	2030	88.37	74.2	7.1 Routine Maintenance	HMA-Crack Seal	\$10,005.05
54460 Perth Road 10	9.60km North of Perth Road Crescent	Roushorn Road	Hot Mix Asphalt	1200	2030	88.37	71	6.8 Routine Maintenance	HMA-Crack Seal	\$2,377.78
41380 Cliffside Drive 55600 Road 38	Railton Road	North End of Road	Surface Treated	800 500	2030 2030	45.32 52.34	17.5 98.3	10.1 Major Rehabilitation Treatment	ST-FDR & DST	\$83,984.54 \$408,099.51
41005 Canoe Lake Road	Pine Ridge Road Desert Lake Road	Desert Lake Road 0.8km North of Desert Lake Road	Hot Mix Asphalt Surface Treated	850	2030	41.22	25.6	46.2 Major Rehabilitation Treatment 16.5 Major Rehabilitation Treatment	HMA-FDR & 20vly ST-FDR & DST	\$83,656.48
57440 Sydenham Road	Orser Road	1.45km North of Keeley Road	Hot Mix Asphalt	5250	2030	82.88	82.9	11.8 Preventative Maintenance	HMA-EnhSurf	\$249,124.08
40345 Battersea Water Street 40489 Bob's Lake Road	North End of Road Green Bay Road	Battersea Road Bradshaw Road	Hot Mix Asphalt Surface Treated	100 4200	2030 2030	77.03 45.32	21.7 22.5	4.1 Routine Maintenance 13 Major Rehabilitation Treatment	HMA-Crack Seal ST-FDR & DST	\$201.02 \$344,467.86
40720 Buck Bay Road	0.3km North of Westport Road	White Lake Road	Surface Treated	1700	2030	49.57	28.8	14.5 Major Rehabilitation Treatment	ST-FDR & DST	\$167,312.96
46545 Whitetail Court	Fawn Brook Drive	North End of Road	Hot Mix Asphalt	240	2030	76.15	16.7	3.3 Routine Maintenance	HMA-Crack Seal	\$413.53
56405 Rutledge Road 44935 Ottawa Street	Storm Haven Lane Railway Street	2.20km East of Sydenham Road North End of Road	Hot Mix Asphalt Hot Mix Asphalt	2750 100	2030 2030	87.76 75.7	74.2 21.7	7.5 Routine Maintenance 4.3 Preventative Maintenance	HMA-Crack Seal HMA-EnhSurf	\$7,186.46 \$3,163.48
54565 Perth Road 10	Roushorn Road	Clear Lake Road	Hot Mix Asphalt	500	2030	88.37	71	6.8 Routine Maintenance	HMA-Crack Seal	\$1,005.10
57555 Sydenham Road	1.45km North of Keeley Road	Rutledge Road	Hot Mix Asphalt	350	2030	87.76	82.9	8.4 Routine Maintenance	HMA-Crack Seal	\$904.59
42460 George Street 42280 Four Seasons Drive	Wheatley Street Holmes Road	Portland Avenue North End of Road	Hot Mix Asphalt Hot Mix Asphalt	200 1350	2030 2030	87.76 76.15	76.9 24	7.8 Routine Maintenance 4.7 Routine Maintenance	HMA-Crack Seal HMA-Crack Seal	\$511.17 \$2,326.09
44800 Opinicon Road	Perth Road 10	4.40km East of Perth Road 10	Surface Treated	4400	2030	37.28	23.8	16.9 Major Rehabilitation Treatment	ST-FDR & DST	\$433,045.31
44095 Maple Drive	Road 38	East End of Road	Hot Mix Asphalt	550	2030	77.69		4.4 Routine Maintenance	HMA-Crack Seal	\$947.67
40705 Buck Bay Road	Westport Road	0.3km North of Westport Road	Hot Mix Asphalt	200	2030	76.15		6.3 Routine Maintenance 11.5 Preventative Maintenance	HMA-Crack Seal	\$344.61
51805 Bellrock Road 44575 Mustard Road	West End of Road East End of Road	Bellrock Mill Street Craig Road	Hot Mix Asphalt Surface Treated	3350 250	2030 2030	82.88 33.52	81.2 9.6	7.2 Major Rehabilitation Treatment	HMA-EnhSurf ST-FDR & DST	\$120,106.80 \$16,403.23
56175 Rutledge Road	0.13km West of Sydenham Church Street	Wheatley Street	Hot Mix Asphalt	550	2030	87.57	89.6	9.2 Routine Maintenance	HMA-Crack Seal	\$1,579.44
42108 Fawn Brook Drive 40315 Battersea Cross Street	0.40km North of Spooner Road Wellington Street	Whitetail Court Battersea Road	Hot Mix Asphalt Hot Mix Asphalt	260 100	2030 2030	76.15 77.03	20.8 21.7	4.1 Routine Maintenance 4.1 Preventative Maintenance	HMA-Crack Seal HMA-EnhSurf	\$447.99 \$3,163.48
41110 Canoe Lake Road	3.0km South of Westport Road	3.4km South of Westport Road	Hot Mix Asphalt	350	2030	79.39	25.8	4.4 Routine Maintenance	HMA-Crack Seal	\$603.06
55945 Road 38	Bradshaw Road	3.30km North of Bradshaw Road	Hot Mix Asphalt	3300	2030	83.77	71	9.6 Preventative Maintenance	HMA-EnhSurf	\$104,394.85
44140 Maria Street 50125 Battersea Road	Notre Dame Street Moreland Dixon Road	Road 38 Sunbury Road	Hot Mix Asphalt Hot Mix Asphalt	100 500	2030 2030	75.7 87.57	21.7 87.5	4.3 Routine Maintenance 9 Routine Maintenance	HMA-Crack Seal HMA-Crack Seal	\$229.74 \$1,048.18
44755 Oak Bluffs Road	South End of Road	Alf Patterson Road	Hot Mix Asphalt	3050	2030	79.39		Routine Maintenance Routine Maintenance	HMA-Crack Seal	\$1,048.18 \$5,255.24
43135 Holmes Road	Latimer Road	Old Boy Road	Surface Treated	400	2030	49.57	25.6	12.9 Major Rehabilitation Treatment	ST-FDR & DST	\$41,992.27
45055 Petworth Road 58725 Wilton Road 18	Kerr Road 0.65km West of Road 38	Road 38 0.37km West of Road 38	Surface Treated Hot Mix Asphalt	3550 280	2030 2030	45.32 87.57	28.8 87.5	16.6 Major Rehabilitation Treatment 9 Routine Maintenance	ST-FDR & DST HMA-Crack Seal	\$349,388.83 \$964.90
40245 Cedarwoods Drive	0.65km West of Road 38 Road 38	Valleyview Drive	Surface Treated	360	2030	33.52	87.5 17.5	13.3 Major Rehabilitation Treatment	ST-FDR & DST	\$964.90 \$41,336.14
52150 Bellrock Road	Cross Road	Road 38	Hot Mix Asphalt	1300	2030	83.77	71	9.6 Preventative Maintenance	HMA-EnhSurf	\$47,979.45
43945 Loughborough Drive Road 46735 Wolfe Lake Road	South End of Road Westport Road	Sydenham Road North End of Road	Surface Treated Surface Treated	500 2200	2030 2030	29.94 41.22	13.8 25.6	10.8 Major Rehabilitation Treatment 16.5 Major Rehabilitation Treatment	ST-FDR & DST ST-FDR & DST	\$32,806.46 \$216,522.65
46735 Wolfe Lake Road 40855 Burnt Hills Road	Westport Road 5.0km East of Battersea Road	North End of Road 0.61km West of Carrying Place Road	Surface Treated Surface Treated	1000	2030	41.22 45.32	25.6	16.5 Major Rehabilitation Treatment 16.6 Major Rehabilitation Treatment	ST-FDR & DST ST-FDR & DST	\$216,522.65 \$98,419.39

Asset ID Name	Start Position	End Position	Surface Type	Length (m)	itervention Year Co	ondition	Criticality Ri	sk TreatmentType	Applied Treatment	Budgeted Cost
40645 Bradshaw Road	Steele Road	East End of Road	Surface Treated	1900	2030	41.22	20.4	13.1 Major Rehabilitation Treatment	ST-FDR & DST	\$143,364.24
43360 Keeley Road	Sydenham Road	0.30km East of Sydenham Road	Hot Mix Asphalt	300	2030	82.2	45.8	6.8 Preventative Maintenance	HMA-Slurry	\$9,226.82
55255 Road 38	0.56km North of Harrowsmith Road	0.70km North of Hinchinbrooke Road	Hot Mix Asphalt	4750	2030	75.1	85	17.6 Preventative Maintenance	HMA-EnhSurf	\$200,353.75
40060 Amelia Street	Brewery Street	William Street	Hot Mix Asphalt	200	2030	75.7	21.7	4.3 Routine Maintenance	HMA-Crack Seal	\$482.45
46780 York Road	South End of Road	Bellrock Road	Surface Treated	1300	2030	29.94	20.4	16 Major Rehabilitation Treatment	ST-FDR & DST	\$127,945.20
40435 Bellrock Mill Street 56750 Sunbury Road	Bellrock Road 0.60km West of Factory Road	First Lake Road 0.65km West of Hitchcock Drive	Hot Mix Asphalt Surface Treated	250 3200	2030 2030	85.16 75.04	21.7 67.7	Routine Maintenance Minor Rehabilitation Treatment	HMA-Crack Seal ST-SST	\$358.96 \$104,980.68
51000 Bedford Road	Portland Avenue	Alton Road	Hot Mix Asphalt	1000	2030	87.76	76.9	7.8 Routine Maintenance	HMA-Crack Seal	\$2,297.37
40270 Badour Road	South End of Road	Crow Lake Road	Surface Treated	2200	2030	41.22	22.5	14.5 Major Rehabilitation Treatment	ST-FDR & DST	\$180,435.54
43150 Holmes Road	Old Boy Road	Perth Road 10	Surface Treated	1200	2030	41.22	25.6	16.5 Major Rehabilitation Treatment	ST-FDR & DST	\$118,103.27
41125 Canoe Lake Road	Westport Road	3.0km South of Westport Road	Surface Treated	3000	2030	37.28	22.5	16 Major Rehabilitation Treatment	ST-FDR & DST	\$295,258.16
45700 Verona Sand Road 57210 Sydenham Mill Street	McMahon Drive Rutledge Road	Road 38 George Street	Hot Mix Asphalt Hot Mix Asphalt	250 400	2030 2030	85.16 87.76	32.9 70.6	4 Routine Maintenance 7.2 Routine Maintenance	HMA-Crack Seal HMA-Crack Seal	\$481.01 \$1,022.33
46180 Sydenham William Street	Rutledge Road	Sydenham Mill Street	Hot Mix Asphalt	500	2030	82.73	44.8	6.4 Preventative Maintenance	HMA-EnhSurf	\$20,562.62
40600 Bradford Road	Wolfe Swamp Road	Ellerbeck Road	Surface Treated	650	2030	33.52	20.4	15.5 Major Rehabilitation Treatment	ST-FDR & DST	\$58,641.55
41185 Cedarwoods Drive	Valleyview Drive	0.30km North of Valleyview Drive	Surface Treated	310	2030	37.28	17.5	12.4 Major Rehabilitation Treatment	ST-FDR & DST	\$35,595.01
43765 Latimer Road	Perth Road 10	Round Lake Road	Hot Mix Asphalt	450	2030	85.16	31	3.8 Routine Maintenance	HMA-Crack Seal	\$775.36
58590 Wilton Road 18 56635 Sunbury Road	3.6km West of Yarker Road 4 Battersea Road	Yarker Road 4 0.60km West of Factory Road	Hot Mix Asphalt Hot Mix Asphalt	3600 3400	2030 2030	88.37 88.37	71 71	6.8 Routine Maintenance 6.8 Routine Maintenance	HMA-Crack Seal HMA-Crack Seal	\$6,926.57 \$6,834.68
52035 Bellrock Road	Long Swamp Road	Cross Road	Hot Mix Asphalt	3200	2030	88.37	71	6.8 Routine Maintenance	HMA-Crack Seal	\$6,432.64
53415 Harrowsmith Road	0.45km East of Road 38	Loughborough Portland Road	Hot Mix Asphalt	3200	2030	87.76	74.2	7.5 Routine Maintenance	HMA-Crack Seal	\$9,189.49
58130 Westport Road	1.10km East of Lee Road	0.76km West of Bresee Road	Hot Mix Asphalt	1300	2030	88.37	57.3	5.5 Routine Maintenance	HMA-Crack Seal	\$3,359.91
40840 Burnt Hills Road	1.4km East of Battersea Road	1.8km East of Battersea Road	Surface Treated	400	2030	49.57	28.8	14.5 Major Rehabilitation Treatment	ST-FDR & DST	\$39,367.76
43630 Lakeside Road	West End of Road	Duff Road	Surface Treated	300	2030	41.22	20.4	13.1 Major Rehabilitation Treatment	ST-FDR & DST	\$23,620.65
50000 Battersea Road 46710 Wilmer Road	4.30km South of Moreland Dixon Road 0.05km West of Perth Road 10	Moreland Dixon Road Perth Road 10	Hot Mix Asphalt Hot Mix Asphalt	4300 50	2030 2030	87.76 92.84	74.2 29.8	7.5 Routine Maintenance 1.7 Routine Maintenance	HMA-Crack Seal HMA-Crack Seal	\$8,890.83 \$86.15
44980 Percy Street	Bellrock Road	Bellrock Mill Street	Hot Mix Asphalt	250	2030	79.39	20.8	3.5 Routine Maintenance	HMA-Crack Seal	\$215.38
45235 Railton Road	Stage Coach Road	0.55km East of Stage Coach Road	Surface Treated	550	2030	83.21	42.5	5.9 Minor Rehabilitation Treatment	ST-SST	\$16,496.96
44395 Milburn Road	Ida Hill Road	2.00km West of Ida Hill Road	Surface Treated	2000	2030	49.57	28.8	14.5 Major Rehabilitation Treatment	ST-FDR & DST	\$196,838.78
54450 Perth Road 10	4.10km North of Perth Road Crescent	9.60km North of Perth Road Crescent	Hot Mix Asphalt	5500	2030	83.77	71	9.6 Preventative Maintenance	HMA-EnhSurf	\$202,989.99
46495 Wellington Street	Battersea Road	United Street	Hot Mix Asphalt	250	2030	77.03	29.8	5.7 Preventative Maintenance	HMA-EnhSurf	\$9,226.82
55830 Road 38 56980 Sunbury Road	0.80km North of Snider Road Brewer Lake Road	Piccadilly Road 1.30km East of Brewer Lake Road	Hot Mix Asphalt Surface Treated	750 1300	2030 2030	87.76 83.77	82.9 67.7	8.4 Routine Maintenance 9.1 Routine Maintenance	HMA-Crack Seal HMA-Crack Seal	\$1,507.65 \$2,613.26
50375 Battersea Road	Larry York Road	Sarah Street	Hot Mix Asphalt	2050	2030	82.88	81.2	11.5 Preventative Maintenance	HMA-EnhSurf	\$77,173.10
40525 Boyce Road	0.7km West of Road 38	Road 38	Hot Mix Asphalt	680	2031	83.45	32.1	4.4 Routine Maintenance	HMA-Crack Seal	\$1,095.50
58935 Yarker Road 4	Wilton Road 18	Road 38	Hot Mix Asphalt	2050	2031	88.37	71	6.8 Routine Maintenance	HMA-Crack Seal	\$4,023.19
40930 Camden Portland Boundary Road	Yarker Road 4	Colebrook Road	Surface Treated	2850	2031	49.57	28.8	14.5 Major Rehabilitation Treatment	ST-FDR & DST	\$267,031.48
58820 Yarker Road 4	Camden Portland Boundary Road	Wilton Road 18	Hot Mix Asphalt	3750	2031	83.77	71	9.6 Preventative Maintenance	HMA-EnhSurf	\$201,671.87
40375 Bear Creek Road 40945 Camden Portland Boundary Road	Battersea Road Colebrook Road	East End of Road Petworth Road	Surface Treated Surface Treated	2700 2100	2031 2031	37.28 72.36	22.5 28.8	16 Major Rehabilitation Treatment 6.6 Minor Rehabilitation Treatment	ST-FDR & DST ST-SST	\$262,012.09 \$60,232.67
44725 Notre Dame Street	Church Street (Harrowsmith)	0.35km South of Centennial Park Road	Hot Mix Asphalt	350	2031	71.67	21.7	5.1 Preventative Maintenance	HMA-EnhSurf	\$15,058.17
50625 Battersea Road	Burnt Hills Road	1.70km North of Burnt Hills Road	Surface Treated	1700	2031	75.04	49	10.1 Minor Rehabilitation Treatment	ST-SST	\$48,759.78
41290 Church Street (Harrowsmith)	Notre Dame Street	Road 38	Hot Mix Asphalt	100	2031	74.39	21.7	4.6 Preventative Maintenance	HMA-EnhSurf	\$5,377.92
50500 Battersea Road	0.10km North of Sarah Street	Burnt Hills Road	Hot Mix Asphalt	2300	2031	83.77	67.9	9.1 Preventative Maintenance	HMA-EnhSurf	\$74,215.25
58705 Wilton Road 18	Yarker Road 4	0.65km West of Road 38	Hot Mix Asphalt	2700	2031	83.77	71	9.6 Preventative Maintenance	HMA-EnhSurf	\$97,286.51
58750 Wilton Road 18 45550 Round Lake Road	0.37km West of Road 38 1.20km East of Latimer Road	0.12km West of Road 38 2.20km East of Latimer Road	Hot Mix Asphalt Surface Treated	250 1000	2031 2031	82.6 29.94	87.5 20	12.6 Preventative Maintenance 15.7 Major Rehabilitation Treatment	HMA-EnhSurf ST-FDR & DST	\$11,428.07 \$100,387.78
57095 Sunbury Road	Hitchcock Drive	Brewer Lake Road	Surface Treated	1400	2031	83.77	67.7	9.1 Routine Maintenance	HMA-Crack Seal	\$2,870.57
51920 Bellrock Road	Bellrock Mill Street	Long Swamp Road	Hot Mix Asphalt	2100	2031	83.77	71	9.6 Preventative Maintenance	HMA-EnhSurf	\$112,936.25
41950 Deyos Road	Desert Lake Road	Morey Lane	Surface Treated	1100	2031	72.36	22.5	5.1 Minor Rehabilitation Treatment	ST-SST	\$21,033.63
46660 Wilmer Road	Rutledge Road	McFadden Road	Surface Treated	4750	2031	45.32	28.8	16.6 Major Rehabilitation Treatment	ST-FDR & DST	\$532,473.49
54795 Perth Road 10	0.85km North of McComish Lane	6.00km North of McComish Lane	Hot Mix Asphalt	5150	2031	83.77	71	9.6 Preventative Maintenance	HMA-EnhSurf	\$193,873.89
41710 Davidson Road 58775 Wilton Road 18	Holmes Road 0.12km West of Road 38	Mowoods Lane Road 38	Surface Treated Hot Mix Asphalt	1500 120	2031 2031	37.28 82.6	22.5 87.5	16 Major Rehabilitation Treatment 12.6 Preventative Maintenance	ST-FDR & DST HMA-EnhSurf	\$150,581.66 \$7,098.85
54790 Perth Road 10	McComish Lane	0.85km North of McComish Lane	Hot Mix Asphalt	850	2031	83.77	71	9.6 Preventative Maintenance	HMA-EnhSurf	\$31,084.36
56290 Rutledge Road	Wheatley Street	Storm Haven Lane	Hot Mix Asphalt	1100	2031	82.6	89.6	12.9 Preventative Maintenance	HMA-EnhSurf	\$61,523.37
42865 Hinchinbrooke Road	0.20km North of Road 38	0.29km North of Trousdale Road	Surface Treated	1000	2031	29.94	20.6	16.2 Major Rehabilitation Treatment	ST-FDR & DST	\$100,387.78
51460 Bedford Road	Busch Lane	Salmon Lake Road	Surface Treated	2400	2031	75.04	54	11.2 Minor Rehabilitation Treatment	ST-SST	\$80,310.22
56520 Rutledge Road 46645 William Street	2.20km East of Sydenham Road	Perth Road 10	Hot Mix Asphalt	5850 200	2031 2031	88.37 75.7	71 26.7	6.8 Routine Maintenance	HMA-Crack Seal HMA-EnhSurf	\$11,480.80 \$7,529.08
51230 Bedford Road	Rutledge Road 1.2km North of Freeman Road	Church Street (Harrowsmith) 1.5km North of Freeman Road	Hot Mix Asphalt Hot Mix Asphalt	300	2031	88.37	60.4	5.3 Preventative Maintenance 5.8 Routine Maintenance	HMA-Crack Seal	\$7,529.08
56060 Rutledge Road	Loughborough Portland Road	0.13km West of Sydenham Church Street	Hot Mix Asphalt	1400	2031	82.88	76.2	10.8 Preventative Maintenance	HMA-EnhSurf	\$52,703.58
43720 Latimer Road	Holmes Road	Davidson Road	Surface Treated	1400	2031	77.08	28.8	5.4 Routine Maintenance	ST-Slurry	\$34,446.79
45945 Spooner Road	0.45km West of Perth Road 10	Perth Road 10	Surface Treated	450	2031	75.04	29.6	6.1 Minor Rehabilitation Treatment	ST-SST	\$12,907.00
54105 Perth Road 10	Perth Road Crescent	1.40km North of Perth Road Crescent	Hot Mix Asphalt	1400	2031	83.77	74.2	10 Preventative Maintenance	HMA-EnhSurf	\$75,290.83
41200 Cemetery Road	Water Street	North End of Road Harrowsmith Road	Hot Mix Asphalt	50 80	2031 2031	72.03 78.32	12.9 98.3	3 Preventative Maintenance	HMA-Slurry	\$1,045.71 \$292.91
55150 Road 38 40630 Bradshaw Road	Wilton Road 18 Bob's Lake Road	Steele Road	Hot Mix Asphalt Hot Mix Asphalt	1250	2031	74.72	29	17.7 Routine Maintenance 6.1 Preventative Maintenance	HMA-Crack Seal HMA-Slurry	\$36,599.71
44065 Main Street	Bellrock Road	Bellrock Mill Street	Hot Mix Asphalt	450	2031	83.2	21.7	3 Preventative Maintenance	HMA-EnhSurf	\$9,680.25
45250 Railton Road	0.55km East of Stage Coach Road	Sydenham Road	Surface Treated	1200	2031	41.22	28.8	18.5 Major Rehabilitation Treatment	ST-FDR & DST	\$140,542.89
55370 Road 38	0.70km North of Hinchinbrooke Road	Verona Sand Road	Hot Mix Asphalt	3900	2031	75.1	85	17.6 Preventative Maintenance	HMA-EnhSurf	\$157,304.06
57325 Sydenham Road	Horning Road	2.00km North of Horning Road	Hot Mix Asphalt	2000	2031	82.88	85	12.1 Preventative Maintenance	HMA-EnhSurf	\$96,802.50
43975 Loughborough Portland Road 44485 Mount Chesney Road	Harrowsmith Road Frontenac Road	Alton Road Beach Nut Road	Surface Treated Surface Treated	1400 1600	2031 2031	72.36 37.28	45.6 22.5	10.5 Minor Rehabilitation Treatment 16 Major Rehabilitation Treatment	ST-SST ST-FDR & DST	\$40,155.11 \$160,620.44
45940 Spooner Road	West End of Road	0.45km West of Perth Road 10	Surface Treated	250	2031	75.04	29.6	6.1 Minor Rehabilitation Treatment	ST-SST	\$7,170.56
44680 Norway Road	Draper Lake Road	Charlie Green Road	Surface Treated	100	2031	41.22	25.6	16.5 Major Rehabilitation Treatment	ST-FDR & DST	\$8,365.65
41305 Church Street (Harrowsmith)	Road 38	East End of Road	Hot Mix Asphalt	200	2031	77.03	21.7	4.1 Preventative Maintenance	HMA-EnhSurf	\$7,529.08
41605 Crow Lake Road	0.45km West of Badour Road	0.10km East of Badour Road	Surface Treated	550	2031	77.08	28.8	5.4 Routine Maintenance	ST-Slurry	\$14,434.84
45070 Piccadilly Road	Road 38 Sydenham Mill Street	Arena Boundary Road Wheatley Street	Hot Mix Asphalt Hot Mix Asphalt	150 150	2031 2031	83.45 82.88	29 76.9	3.9 Routine Maintenance 10.9 Preventative Maintenance	HMA-Crack Seal HMA-EnhSurf	\$263.62 \$6,292.16
42445 George Street 45640 Salmon Lake Road	Sydenham Mill Street Bedford Road	Wheatley Street North End of Road	Hot Mix Asphalt Surface Treated	150 2100	2031	82.88 20.4	76.9 17.5	10.9 Preventative Maintenance 14.9 Major Rehabilitation Treatment	ST-FDR & DST	\$6,292.16 \$210,814.33
52495 Desert Lake Road	Road 38	0.15km West of High Falls Road	Surface Treated	2950	2031	75.04	52.1	10.8 Minor Rehabilitation Treatment	ST-SST	\$84,612.55
50750 Battersea Road	2.30km North of Burnt Hills Road	4.50km North of Burnt Hills Road	Surface Treated	2200	2031	75.04	49	10.1 Minor Rehabilitation Treatment	ST-SST	\$73,617.70
50250 Battersea Road	Sunbury Road	Larry York Road	Hot Mix Asphalt	5200	2031	83.77	74.2	10 Preventative Maintenance	HMA-EnhSurf	\$187,366.61
42685 Greenfield Road	Perth Road 10	0.77km East of Perth Road 10	Surface Treated	770	2031	41.22	28.8	18.5 Major Rehabilitation Treatment	ST-FDR & DST	\$77,298.59
54460 Perth Road 10 40135 Arena Boundary Road	9.60km North of Perth Road Crescent Second Lake Road	Roushorn Road Snider Road	Hot Mix Asphalt Surface Treated	1200 800	2031 2031	83.77 41.22	71 22.5	9.6 Preventative Maintenance 14.5 Major Rehabilitation Treatment	HMA-EnhSurf ST-FDR & DST	\$44,529.15 \$72,279.20
44515 Murton Road	Road 38	1.35km East of Road 38	Surface Treated	1850	2031	77.08	28.8	5.4 Routine Maintenance	ST-FDR & DST	\$72,279.20
53875 Perth Road 10	0.70km North of Moreland Dixon Road	North Shore Crescent	Hot Mix Asphalt	3100	2031	87.76	85	8.6 Routine Maintenance	HMA-Crack Seal	\$6,356.25
42160 First Lake Road	0.70km North of Bellrock Mill Street	1.70km North of Bellrock Mill Street	Surface Treated	1000	2031	37.28	22.5	16 Major Rehabilitation Treatment	ST-FDR & DST	\$100,387.78
54910 Road 38	Murton Road	0.50km South of Kingston Road	Hot Mix Asphalt	5350	2031	78.69	85	15 Routine Maintenance	HMA-Crack Seal	\$12,536.76
56405 Rutledge Road	Storm Haven Lane	2.20km East of Sydenham Road	Hot Mix Asphalt	2750	2031	82.88	74.2	10.5 Preventative Maintenance	HMA-EnhSurf	\$134,582.36
42355 Freeman Road 55715 Road 38	Bedford Road Desert Lake Road	Sills Bay Road 0.80km North of Snider Road	Surface Treated Hot Mix Asphalt	800 3100	2031 2031	37.28 87.76	22.5 82.9	16 Major Rehabilitation Treatment 8.4 Routine Maintenance	ST-FDR & DST HMA-Crack Seal	\$80,310.22 \$7,264.29
40765 Bunker Hill Road	Westport Road	James Wilson Road	Surface Treated	2600	2031	72.36	22.5	5.1 Minor Rehabilitation Treatment	ST-SST	\$62,144.81
54565 Perth Road 10	Roushorn Road	Clear Lake Road	Hot Mix Asphalt	500	2031	83.77	71	9.6 Preventative Maintenance	HMA-EnhSurf	\$18,822.71
44710 Notre Dame Street	Colebrook Road	Church Street (Harrowsmith)	Hot Mix Asphalt	350	2031	74.39	27.9	5.9 Preventative Maintenance	HMA-EnhSurf	\$13,175.90
57555 Sydenham Road	1.45km North of Keeley Road	Rutledge Road	Hot Mix Asphalt	350	2031	82.88	82.9	11.8 Preventative Maintenance	HMA-EnhSurf	\$16,940.44
46420 Washburn Road	Ida Hill Road	Factory Road	Surface Treated	1600	2031	41.22	28.8	18.5 Major Rehabilitation Treatment	ST-FDR & DST	\$187,390.51
42460 George Street 42280 Four Seasons Drive	Wheatley Street Holmes Road	Portland Avenue North End of Road	Hot Mix Asphalt Hot Mix Asphalt	200 1350	2031 2031	82.88 74.72	76.9 24	10.9 Preventative Maintenance 5 Preventative Maintenance	HMA-EnhSurf HMA-Slurry	\$9,572.69 \$33,880.87
42280 Four Seasons Drive 44260 McFadden Road	Wilmer Road	North End of Road Norway Road	Surface Treated	1350	2031	33.52	24 25.6	19.4 Major Rehabilitation Treatment	ST-FDR & DST	\$33,880.87
				-			-			

Asset ID	Name	Start Position	End Position	Surface Type	Length (m)	Intervention Year	Condition	Criticality Risk	TreatmentType	Applied Treatment	Budgeted Cost
42520	Goodrich Street	Percy Street	Main Street	Hot Mix Asphalt	100	2031	79.39	12.9	2.2 Routine Maintenance	HMA-Crack Seal	\$117.17
	Greenfield Road	0.70km West of Perth Road 10	Perth Road 10	Surface Treated	700	2031	33.52	22.5	17.1 Major Rehabilitation Treatment	ST-FDR & DST	\$81,983.35
40705	Buck Bay Road	Westport Road	0.3km North of Westport Road	Hot Mix Asphalt	200	2031	74.72	32.1	6.7 Preventative Maintenance	HMA-Slurry	\$5,019.39
	Road 38	Harrowsmith Road	0.56km North of Harrowsmith Road	Hot Mix Asphalt	560	2031	78.32	98.3	17.7 Routine Maintenance	HMA-Crack Seal	\$2,050.40
	Ormsbee Road White Lake Road	Milburn Road Buck Bay Road	East End of Road 1.70km East of Buck Bay Road	Surface Treated Surface Treated	2650 1700	2031 2031	77.08 37.28	28.8 22.5	5.4 Routine Maintenance 16 Major Rehabilitation Treatment	ST-Slurry ST-FDR & DST	\$65,202.84 \$170,659.22
	Rutledge Road	0.13km West of Sydenham Church Street	Wheatley Street	Hot Mix Asphalt	550	2031	82.6	89.6	12.9 Preventative Maintenance	HMA-EnhSurf	\$29,578.54
	Greenfield Road	West End of Road	0.70km West of Perth Road 10	Surface Treated	150	2031	77.08	22.5	4.2 Routine Maintenance	ST-Slurry	\$3,690.73
	Sydenham Walker Road	Rock Quarry Lane 0.5km West of Stage Coach Road	Sydenham Church Street Stage Coach Road	Hot Mix Asphalt Surface Treated	400 2000	2031 2031	83.45 45.32	29 28.8	3.9 Routine Maintenance	HMA-Crack Seal ST-FDR & DST	\$703.00 \$214,160.59
	Campbell Road Westport Road	2.70km West of Buck Bay Road	Buck Bay Road	Surface Treated	2700	2031	75.04	57.1	16.6 Major Rehabilitation Treatment11.8 Minor Rehabilitation Treatment	ST-SST	\$77,442.00
41550	Country Woods Drive	Campbell Road	South End of Road	Surface Treated	700	2031	41.22	20.4	13.1 Major Rehabilitation Treatment	ST-FDR & DST	\$70,271.44
	Wellington Street	Milburn Road	East End of Road	Surface Treated	1700	2031	37.28	22.5	16 Major Rehabilitation Treatment	ST-FDR & DST	\$170,659.22
	Walsh Road	Perth Road 10	0.15km East of Perth Road 10 McFadden Road	Hot Mix Asphalt	650 350	2031 2031	73.35 41.22	12.9	2.8 Preventative Maintenance	HMA-Slurry ST-FDR & DST	\$10,875.34 \$29,279.77
	Norway Road Battersea Road	Charlie Green Road Moreland Dixon Road	Sunbury Road	Surface Treated Hot Mix Asphalt	500	2031	82.6	25.6 87.5	16.5 Major Rehabilitation Treatment12.6 Preventative Maintenance	HMA-EnhSurf	\$19,629.40
55140	Road 38	Kingston Road	Wilton Road 18	Hot Mix Asphalt	160	2031	53.87	98.3	44.4 Major Rehabilitation Treatment	HMA-FDR & 20vly	\$136,619.16
58725	Wilton Road 18	0.65km West of Road 38	0.37km West of Road 38	Hot Mix Asphalt	280	2031	82.6	87.5	12.6 Preventative Maintenance	HMA-EnhSurf	\$18,069.80
	Battersea Road Bracken Road	1.70km North of Burnt Hills Road Yarker Road 4	2.30km North of Burnt Hills Road Mclean Road	Surface Treated Surface Treated	600 1550	2031 2031	75.04 77.08	62.3 28.8	12.9 Minor Rehabilitation Treatment 5.4 Routine Maintenance	ST-SST ST-Slurry	\$17,209.33 \$37,501.89
	Sydenham Walker Road	Loughborough Portland Road	Rock Quarry Lane	Surface Treated	1000	2031	41.22	25.6	16.5 Major Rehabilitation Treatment	ST-FDR & DST	\$100,387.78
44305	Mclean Road	Wallace Road	Colebrook Road	Surface Treated	1350	2031	77.08	25.6	4.8 Routine Maintenance	ST-Slurry	\$33,216.54
43665	Norway Road	Draper Lake Road	Norway Road	Surface Treated	150	2031	41.22	7.5	4.8 Major Rehabilitation Treatment	ST-FDR & DST	\$14,556.23
	Road 38	0.50km South of Kingston Road	Kingston Road	Hot Mix Asphalt	500	2031	53.87	98.3	44.4 Major Rehabilitation Treatment	HMA-FDR & 20vly	\$533,668.59
	German Road Holleford Road	1.65km North of Petworth Road New Morin Road	Long Swamp Road Johnny Martin Road	Surface Treated Surface Treated	1500 2900	2031 2031	37.28 77.08	22.5 28.8	16 Major Rehabilitation Treatment 5.4 Routine Maintenance	ST-FDR & DST ST-Slurry	\$150,581.66 \$83,246.40
40435	Bellrock Mill Street	Bellrock Road	First Lake Road	Hot Mix Asphalt	250	2031	83.2	21.7	3 Preventative Maintenance	HMA-EnhSurf	\$6,722.40
43045	Holleford Road	Johnny Martin Road	Deer Park Lane	Surface Treated	1600	2031	77.08	28.8	5.4 Routine Maintenance	ST-Slurry	\$45,929.05
	Bedford Road	Portland Avenue	Alton Road	Hot Mix Asphalt	1000	2031	82.88	76.9	10.9 Preventative Maintenance	HMA-EnhSurf	\$43,023.33
	Bedford Road Mount Chesney Road	1.00km North of Salmon Lake Road Battersea Road	Desert Lake Road Frontenac Road	Surface Treated Surface Treated	3600 400	2031 2031	75.04 41.22	50.8 22.5	10.5 Minor Rehabilitation Treatment14.5 Major Rehabilitation Treatment	ST-SST ST-FDR & DST	\$103,256.00 \$40,155.11
	Snider Road	Arena Boundary Road	2.00km South of Arena Boundary Road	Surface Treated	2000	2031	41.22	25.6	16.5 Major Rehabilitation Treatment	ST-FDR & DST	\$200,775.55
45700	Verona Sand Road	McMahon Drive	Road 38	Hot Mix Asphalt	250	2031	83.2	32.9	4.6 Preventative Maintenance	HMA-EnhSurf	\$9,008.01
	Sydenham Mill Street	Rutledge Road	George Street	Hot Mix Asphalt	400	2031	82.88	70.6	10 Preventative Maintenance	HMA-EnhSurf	\$19,145.38
	Sunbury Road Carrying Place Road	0.65km West of Hitchcock Drive South End of Road	Hitchcock Drive 1.0km South of Burnt Hills Road	Surface Treated Surface Treated	700 4800	2031 2031	83.77 72.36	67.7 25.6	9.1 Routine Maintenance 5.9 Minor Rehabilitation Treatment	HMA-Crack Seal ST-SST	\$1,435.28 \$137.674.66
	Gould Lake Road	Freeman Road	0.85km North of Freeman Road	Surface Treated	900	2031	45.32	25.6	14.8 Major Rehabilitation Treatment	ST-FDR & DST	\$90,349.00
43765	Latimer Road	Perth Road 10	Round Lake Road	Hot Mix Asphalt	450	2031	83.2	31	4.3 Preventative Maintenance	HMA-EnhSurf	\$14,520.37
	Wilton Road 18	3.6km West of Yarker Road 4	Yarker Road 4	Hot Mix Asphalt	3600	2031	83.77	71	9.6 Preventative Maintenance	HMA-EnhSurf	\$129,715.35
	Sunbury Road Bellrock Road	Battersea Road Long Swamp Road	0.60km West of Factory Road Cross Road	Hot Mix Asphalt Hot Mix Asphalt	3400 3200	2031 2031	83.77 83.77	71 71	9.6 Preventative Maintenance 9.6 Preventative Maintenance	HMA-EnhSurf HMA-EnhSurf	\$127,994.41 \$120,465.33
	Harrowsmith Road	0.45km East of Road 38	Loughborough Portland Road	Hot Mix Asphalt	3200	2031	82.88	74.2	10.5 Preventative Maintenance	HMA-EnhSurf	\$172,093.33
58130	Westport Road	1.10km East of Lee Road	0.76km West of Bresee Road	Hot Mix Asphalt	1300	2031	83.77	57.3	7.7 Preventative Maintenance	HMA-EnhSurf	\$62,921.62
	Battersea Road	4.30km South of Moreland Dixon Road	Moreland Dixon Road	Hot Mix Asphalt	4300	2031	82.88	74.2	10.5 Preventative Maintenance	HMA-EnhSurf	\$166,500.30
	Round Lake Road Snider Road	2.20km East of Latimer Road 2.00km South of Arena Boundary Road	3.50km East of Latimer Road Road 38	Surface Treated Surface Treated	1300 3000	2031 2031	80.03 41.22	32.7 25.6	5.4 Minor Rehabilitation Treatment 16.5 Major Rehabilitation Treatment	ST-SST ST-FDR & DST	\$37,286.89 \$301,163.33
	Orser Road	West End of Road	Stage Coach Road	Surface Treated	1200	2031	77.08	28.8	5.4 Routine Maintenance	ST-Slurry	\$29,525.82
42145	First Lake Road	Bellrock Mill Street	0.70km North of Bellrock Mill Street	Surface Treated	700	2031	72.36	25.6	5.9 Minor Rehabilitation Treatment	ST-SST	\$16,731.30
	Bedford Road	Alton Road	Freeman Road	Surface Treated	3850	2031	75.04	57.1	11.8 Minor Rehabilitation Treatment	ST-SST	\$110,426.55
	Road 38 Mount Chesney Road	0.80km North of Snider Road West End of Road	Piccadilly Road Battersea Road	Hot Mix Asphalt Surface Treated	750 1000	2031 2031	82.88 37.28	82.9 17.5	11.8 Preventative Maintenance 12.4 Major Rehabilitation Treatment	HMA-EnhSurf ST-FDR & DST	\$28,234.06 \$83,656.48
	Sunbury Road	Brewer Lake Road	1.30km East of Brewer Lake Road	Surface Treated	1300	2031	79.83	67.7	11.3 Preventative Maintenance	HMA-EnhSurf	\$48,939.04
45460	Ritchie Road	Wilmer Road	Perth Road 10	Surface Treated	1900	2032	31.08	23.3	18.1 Major Rehabilitation Treatment	ST-FDR & DST	\$226,976.76
	Alton Road	Road 38	Loughborough Portland Road	Surface Treated	2700	2032	72.36	20.6	4.7 Minor Rehabilitation Treatment	ST-SST	\$78,990.84
	Sands Road Bradshaw Road	Battersea Road Road 38	East End of Road Bob's Lake Road	Surface Treated Hot Mix Asphalt	2600 900	2032 2032	37.28 76.15	25.6 29	18.2 Major Rehabilitation Treatment5.7 Routine Maintenance	ST-FDR & DST HMA-Crack Seal	\$310,599.78 \$1,919.92
	Verona Sand Road	Cross Road	0.70km East of Cross Road	Surface Treated	700	2032	77.08	25.6	4.8 Routine Maintenance	ST-Slurry	\$14,932.68
53990	Perth Road 10	North Shore Crescent	Perth Road Crescent	Hot Mix Asphalt	5300	2032	87.76	74.2	7.5 Routine Maintenance	HMA-Crack Seal	\$10,821.62
	Yarker Road 4	Wilton Road 18	Road 38	Hot Mix Asphalt	2050	2032	83.77	71	9.6 Preventative Maintenance	HMA-EnhSurf	\$75,343.00
	McMahon Drive Murvale Road	Verona Sand Road Murton Road	Bank Street Scanlan Road	Hot Mix Asphalt Surface Treated	250 1550	2032 2032	69.34 72.36	20.8	5.3 Preventative Maintenance 6.6 Minor Rehabilitation Treatment	HMA-Slurry ST-SST	\$6,399.72 \$49,125.48
	Bellrock Pepper Street	Bellrock Road	First Lake Road	Hot Mix Asphalt	100	2032	79.39	12.9	2.2 Routine Maintenance	HMA-Crack Seal	\$91.42
41035	Canoe Lake Road	1.3km North of Desert Lake Road	2.8km North of Desert Lake Road	Surface Treated	1500	2032	37.28	25.6	18.2 Major Rehabilitation Treatment	ST-FDR & DST	\$179,192.18
	Road 38	Verona Sand Road	Pine Ridge Road	Hot Mix Asphalt	1200	2032	87.57	98.3	10.1 Routine Maintenance	HMA-Crack Seal	\$2,925.59
	Perth Road 10 Cross Road	3.90km North of Perth Road Crescent Bellrock Road	4.10km North of Perth Road Crescent Verona Sand Road	Hot Mix Asphalt Surface Treated	200 550	2032 2032	88.37 77.08	71 22.5	6.8 Routine Maintenance 4.2 Routine Maintenance	HMA-Crack Seal ST-Slurry	\$426.65 \$10,559.54
	Ida Hill Road	Sunbury Road	Milburn Road	Surface Treated	1900	2032	33.52	25.6	19.4 Major Rehabilitation Treatment	ST-FDR & DST	\$226,976.76
53185	Desert Lake Road	1.90km West of Bedford Road	1.70km West of Bedford Road	Surface Treated	200	2032	75.04	49	10.1 Minor Rehabilitation Treatment	ST-SST	\$5,851.17
	Orser Road	1.20km East of Stage Coach Road	Sydenham Road	Hot Mix Asphalt	100	2032	74.72	32.1	6.7 Preventative Maintenance	HMA-Slurry	\$2,559.89
	Perth Road 10 McConnell Road	Moreland Dixon Road Clark Road	0.70km North of Moreland Dixon Road Yarker Road 4	Hot Mix Asphalt Surface Treated	700 1450	2032 2032	53.87 33.52	98.3 20.6	44.4 Major Rehabilitation Treatment 15.6 Major Rehabilitation Treatment	HMA-FDR & 20vly ST-FDR & DST	\$602,042.21 \$148,473.52
	Latimer Road	Davidson Road	1.70km West of Perth Road 10	Surface Treated	2900	2032	72.36	25.6	5.9 Minor Rehabilitation Treatment	ST-FDR & DST	\$84,842.01
57095	Sunbury Road	Hitchcock Drive	Brewer Lake Road	Surface Treated	1400	2032	79.83	67.7	11.3 Preventative Maintenance	HMA-EnhSurf	\$53,757.65
	Leland Road	Perth Road 10	0.30km East of Perth Road 10	Surface Treated	300	2032	41.22	22.5	14.5 Major Rehabilitation Treatment	ST-FDR & DST	\$30,718.66
	Portland Avenue Bradford Road	Sydenham Church Street Camden Portland Boundary Road	George Street 2.00km East of Camden Portland Boundary Road	Hot Mix Asphalt	700 500	2032 2032	79.39 37.28	20.8 22.5	Routine Maintenance Major Rehabilitation Treatment	HMA-Crack Seal ST-FDR & DST	\$1,493.27 \$51,197.77
	Burnett Road	South End of Road	Road 38	Surface Treated	300	2032	77.08	20.4	3.9 Routine Maintenance	ST-FUR & USI	\$7,679.66
45085	Pine Ridge Road	Road 38	East End of Road	Hot Mix Asphalt	450	2032	81.45	21.7	3.3 Preventative Maintenance	HMA-EnhSurf	\$12,342.32
	Murvale Road	Scanlan Road	Amey Road	Surface Treated	1400	2032	72.36	28.8	6.6 Minor Rehabilitation Treatment	ST-SST	\$44,371.40
	Perth Road Crescent Milburn Road	Perth Road 10	Perth Road 10	Hot Mix Asphalt Surface Treated	600 1450	2032	87.39 72.36	26.7 28.8	Routine Maintenance Minor Rehabilitation Treatment	HMA-Crack Seal	\$1,279.94
	Stage Coach Road	2.9km East of Battersea Road Campbell Road	0.45km East of Ormsbee Road Rutledge Road	Hot Mix Asphalt	650	2032 2032	82.73	49.8	7.1 Preventative Maintenance	ST-SST HMA-EnhSurf	\$42,421.01 \$24,958.91
	Desert Lake Road	Bauder Drive	Deyos Road	Surface Treated	2200	2032	80.03	49	8.1 Minor Rehabilitation Treatment	ST-SST	\$75,090.06
	Westport Road	Bresee Road	Concession 12	Surface Treated	1400	2032	71.19	57.1	13.7 Preventative Maintenance	HMA-EnhSurf	\$53,757.65
	Harrowsmith Road Holleford Road	Road 38 Road 38	0.45km East of Road 38 0.15km East of Road 38	Hot Mix Asphalt	450 150	2032	87.57 85.16	87.5 32.9	Routine Maintenance Routine Maintenance	HMA-Crack Seal HMA-Crack Seal	\$918.82
	Craig Road	Road 38	0.15km East of Road 38 3.75km North of Road 38	Hot Mix Asphalt Surface Treated	150 3750	2032 2032	85.16 72.36	32.9 25.6	4 Routine Maintenance 5.9 Minor Rehabilitation Treatment	HMA-Crack Seal ST-SST	\$365.70 \$91,424.58
	Fox Ridge Trail	West End of Road	East End of Road	Hot Mix Asphalt	600	2032	69.34	20.8	5.3 Preventative Maintenance	HMA-Slurry	\$15,871.31
	Rutledge Road	2.20km East of Sydenham Road	Perth Road 10	Hot Mix Asphalt	5850	2032	83.77	71	9.6 Preventative Maintenance	HMA-EnhSurf	\$215,003.19
	Opinicon Road Westport Road	Post Office Gate Lane	1.70km East of Post Office Gate Lane	Surface Treated	1700 2500	2032	37.28 75.04	20.6	14.6 Major Rehabilitation Treatment	ST-FDR & DST	\$174,072.40
	Westport Road Botting Road	0.20km East of Burridge Road Bedford Road	1.10km East of Lee Road Sills Bay Road	Surface Treated Surface Treated	2500 750	2032 2032	75.04 37.28	54 25.6	11.2 Minor Rehabilitation Treatment 18.2 Major Rehabilitation Treatment	ST-SST ST-FDR & DST	\$85,329.61 \$76,796.65
	Bedford Road	1.2km North of Freeman Road	1.5km North of Freeman Road	Hot Mix Asphalt	300	2032	83.77	60.4	8.1 Preventative Maintenance	HMA-EnhSurf	\$13,165.14
53530	Moreland Dixon Road	Perth Road 10	Battersea Road	Hot Mix Asphalt	4150	2032	88.37	71	6.8 Routine Maintenance	HMA-Crack Seal	\$8,473.53
	Desert Lake Road	1.70km West of Bedford Road	Bedford Road	Surface Treated	1700	2032	70.1	45.8	11.4 Minor Rehabilitation Treatment	ST-SST	\$58,024.13
	Wheatley Street Latimer Road	Rutledge Road Holmes Road	George Street Davidson Road	Hot Mix Asphalt Surface Treated	550 1400	2032 2032	87.39 72.36	24.8 28.8	Routine Maintenance Minor Rehabilitation Treatment	HMA-Crack Seal ST-SST	\$1,307.37 \$40,958.21
	Keeley Road	0.30km East of Sydenham Road	Park Valley Road	Surface Treated	2200	2032	77.08	28.8	5.4 Routine Maintenance	ST-Slurry	\$61,010.67
45265	Railton Road	Sydenham Road	0.05km East of Sydenham Road	Hot Mix Asphalt	50	2032	82.2	45.8	6.8 Routine Maintenance	HMA-Crack Seal	\$96.00
	Centreville Road	0.40km East of Devil Lake Road	0.80km East of Devil Lake Road	Surface Treated	400	2032	37.28	22.5	16 Major Rehabilitation Treatment	ST-FDR & DST	\$40,958.21
	Perth Road 10 Duff Road	Spooner Road Round Lake Road	Moreland Dixon Road North End of Road	Hot Mix Asphalt Surface Treated	5400 2250	2032 2032	87.76 23.37	85 17.5	8.6 Routine Maintenance 14.5 Major Rehabilitation Treatment	HMA-Crack Seal ST-FDR & DST	\$14,810.78 \$230,389.95
.2010						2002	_5.57		,		,,

Asset ID	Name	Start Position	End Position	Surface Type	Length (m)	Intervention Year	Condition	Criticality	Risk	TreatmentType	Applied Treatment	Budgeted Cost
40510	Boyce Road	Watson Road	0.7km West of Road 38	Surface Treated	1780	2032	72.36	28.8	6	5.6 Minor Rehabilitation Treatment	ST-SST	\$52,075.44
	Perth Road 10 Leland Road	1.40km North of Perth Road Crescent 0.30km East of Perth Road 10	3.90km North of Perth Road Crescent 1.60km East of Perth Road 10	Hot Mix Asphalt Surface Treated	2500 1300		88.37 33.52	71 22.5		5.8 Routine Maintenance 7.1 Major Rehabilitation Treatment	HMA-Crack Seal ST-FDR & DST	\$5,333.10 \$133,114.19
	Verona Street	Verona Sand Road	North End of Road	Hot Mix Asphalt	900		81.45			3.8 Routine Maintenance	HMA-Crack Seal	\$1,645.64
	Desert Lake Road	0.15km West of High Falls Road	0.15km East of High Falls Road	Surface Treated	300		85.04			5.4 Minor Rehabilitation Treatment	ST-SST	\$10,239.55
	Road 38 Station Street	Wilton Road 18 Walker Street	Harrowsmith Road Bank Street	Hot Mix Asphalt Surface Treated	80 100		74.65 18.49			0.7 Preventative Maintenance 2.2 Major Rehabilitation Treatment	HMA-EnhSurf ST-FDR & DST	\$5,485.47 \$8,532.96
	Bank Street	Road 38	Revell Road	Hot Mix Asphalt	400		81.45			3.3 Routine Maintenance	HMA-Crack Seal	\$731.40
	Brewery Street	William Street	Sydenham Mill Street	Hot Mix Asphalt	200		75.7	24.8	4.7	5 Preventative Maintenance	HMA-EnhSurf	\$7,679.66
	Buck Bay Road Perth Road 10	White Lake Road Clear Lake Road	2.6 km North of White Lake Road McComish Lane	Surface Treated Hot Mix Asphalt	2650 2100		29.94 88.37	22.5 71		7.6 Major Rehabilitation Treatment 5.8 Routine Maintenance	ST-FDR & DST HMA-Crack Seal	\$316,572.85 \$6,399.72
45385	Revell Road	Bank Street	North End of Road	Surface Treated	900		24.36	18.3		5.1 Major Rehabilitation Treatment	ST-FDR & DST	\$92,155.98
	Sydenham Cross Street	Sydenham Mill Street	Wheatley Street East End of Road	Hot Mix Asphalt	150		89.93			1.8 Routine Maintenance	HMA-Crack Seal	\$278.84
	Point Road Clearwater Road	Wheatley Street Bedford Road	Botting Road	Hot Mix Asphalt Surface Treated	250 500		87.39 37.28			2.2 Routine Maintenance 2.4 Major Rehabilitation Treatment	HMA-Crack Seal ST-FDR & DST	\$792.35 \$42,664.80
43495	Kingston Road	Road 38	Harrowsmith Road	Hot Mix Asphalt	300	2032	81.45	27.9	4	1.3 Preventative Maintenance	HMA-EnhSurf	\$11,519.50
	Crow Lake Road Campbell Road	0.45km West of Badour Road Murvale Road	0.10km East of Badour Road Stage Coach Road	Surface Treated Surface Treated	550 2000		72.36 67.66		6	5.6 Minor Rehabilitation Treatment 8 Minor Rehabilitation Treatment	ST-SST ST-SST	\$17,163.44 \$62,412.51
	Westport Road	Concession 12	Devil Lake Road	Surface Treated	1350		71.19		13	3.7 Preventative Maintenance	HMA-EnhSurf	\$51,837.74
	Princess Road	0.15km West of Battersea Road	Battersea Road	Hot Mix Asphalt	150		69.34	24		5.1 Preventative Maintenance	HMA-Slurry	\$4,479.80
	Road 38 Latimer Road	Pine Ridge Road Davidson Road	Desert Lake Road Holmes Road	Hot Mix Asphalt Surface Treated	500 2300		87.57 72.36	98.3 39.4	10	Noutine Maintenance Minor Rehabilitation Treatment	HMA-Crack Seal ST-SST	\$1,188.52 \$67,288.49
	Round Lake Road	4.10km East of Latimer Road	Battersea Road	Surface Treated	2200		72.36		6	5.6 Minor Rehabilitation Treatment	ST-SST	\$64,362.91
40000	Abernathy Road	Ida Hill Road	0.8km East of Ida Hill Road	Surface Treated	800		72.36		5	5.1 Minor Rehabilitation Treatment	ST-SST	\$23,404.69
	Murton Road Sydenham Road	Road 38 Orser Road	1.35km East of Road 38 1.45km North of Keeley Road	Surface Treated Hot Mix Asphalt	1850 5250		72.36 87.76			5.6 Minor Rehabilitation Treatment 3.4 Routine Maintenance	ST-SST HMA-Crack Seal	\$53,221.30 \$14,399.37
	Battersea Mill Street	Battersea Road	South End of Road	Surface Treated	150		72.36			3.5 Minor Rehabilitation Treatment	ST-SST	\$2,194.19
	Westport Road	New Road	0.20km East of Burridge Road	Surface Treated	3400		75.04			.2 Minor Rehabilitation Treatment	ST-SST	\$116,048.27
	Princess Road Gorr Road	West End of Road Road 38	0.15km West of Battersea Road East End of Road	Surface Treated Surface Treated	1650 900		31.08 72.36			5.6 Major Rehabilitation Treatment 1.7 Minor Rehabilitation Treatment	ST-FDR & DST ST-SST	\$171,768.50 \$21,064.22
	Road 38	Murton Road	0.50km South of Kingston Road	Hot Mix Asphalt	5350		75.1			7.6 Preventative Maintenance	HMA-EnhSurf	\$234,778.33
	Colebrook Road		a 2.70km East of Camden Portland Boundary Road	Surface Treated	1000		77.08			5.4 Routine Maintenance	ST-Slurry	\$27,732.12
	Vienna Crescent Ottawa Street	Sumac Road Railway Street	North End of Road North End of Road	Surface Treated Hot Mix Asphalt	350 100		33.52 89.93			7.1 Major Rehabilitation Treatment 1.8 Routine Maintenance	ST-FDR & DST HMA-Crack Seal	\$38,227.67 \$182.85
	Road 38	Desert Lake Road	0.80km North of Snider Road	Hot Mix Asphalt	3100		82.88			1.8 Preventative Maintenance	HMA-EnhSurf	\$136,039.78
	Stage Coach Road	Railton Road	Campbell Road	Surface Treated	2200		72.36			0.5 Minor Rehabilitation Treatment	ST-SST	\$69,726.48
	Holleford Road German Road	Vanluven Road Long Swamp Road	Trousdale Road 0.20km South of Long Swamp Road	Surface Treated Surface Treated	1350 200		37.28 72.36			16 Major Rehabilitation Treatment 5.9 Minor Rehabilitation Treatment	ST-FDR & DST ST-SST	\$142,841.77 \$5,168.54
	Arena Boundary Road	Davey Road	2.15km East of Davey Road	Surface Treated	2150		37.28			16 Major Rehabilitation Treatment	ST-FDR & DST	\$220,150.39
	Opinicon Road	4.40km East of Perth Road 10	7.70km East of Perth Road 10	Surface Treated	3300		33.52	20.6		6.6 Major Rehabilitation Treatment	ST-FDR & DST	\$337,905.25
	Bedford Road Jamieson Road	Salmon Lake Road 1.30km East of Road 38	1.00km North of Salmon Lake Road Loughborough Portland Road	Surface Treated Surface Treated	1000 2300		70.1 72.36			2.6 Minor Rehabilitation Treatment 5.1 Minor Rehabilitation Treatment	ST-SST ST-SST	\$29,255.87 \$62,802.59
44095	Maple Drive	Road 38	East End of Road	Hot Mix Asphalt	550	2032	74.72	24		5 Preventative Maintenance	HMA-Slurry	\$14,079.39
	Opinicon Road Road 38	7.70km East of Perth Road 10 Harrowsmith Road	Post Office Gate Lane 0.56km North of Harrowsmith Road	Surface Treated Hot Mix Asphalt	3950 560		33.52 74.65			5.6 Major Rehabilitation Treatment 0.7 Preventative Maintenance	ST-FDR & DST HMA-EnhSurf	\$404,462.35 \$38,398.32
	Bellrock Road	West End of Road	Bellrock Mill Street	Hot Mix Asphalt	3350		87.76			3.2 Routine Maintenance	HMA-Crack Seal	\$6,942.17
44890	Ormsbee Road	Milburn Road	East End of Road	Surface Treated	2650	2032	72.36	28.8	6	5.6 Minor Rehabilitation Treatment	ST-SST	\$77,528.05
	Greenfield Road Daley Road	West End of Road 0.60km North of Railton Road	0.70km West of Perth Road 10 North End of Road	Surface Treated Surface Treated	150 500		72.36 72.36			5.1 Minor Rehabilitation Treatment 5.9 Minor Rehabilitation Treatment	ST-SST ST-SST	\$4,388.38 \$14,627.93
	Kerr Road	Petworth Road	North End of Road	Surface Treated	600		72.36			1.7 Minor Rehabilitation Treatment	ST-SST	\$12,580.02
40315	Battersea Cross Street	Wellington Street	Battersea Road	Hot Mix Asphalt	100		89.93		1	1.8 Routine Maintenance	HMA-Crack Seal	\$182.85
	Canoe Lake Road Road 38	3.0km South of Westport Road Bradshaw Road	3.4km South of Westport Road 3.30km North of Bradshaw Road	Hot Mix Asphalt Hot Mix Asphalt	350 3300		76.15 88.37			5.1 Routine Maintenance 5.8 Routine Maintenance	HMA-Crack Seal HMA-Crack Seal	\$639.97 \$6,034.02
	Maria Street	Notre Dame Street	Road 38	Hot Mix Asphalt	100		73.05			1.8 Preventative Maintenance	HMA-EnhSurf	\$4,388.38
	Loughborough Portland Road	Alton Road	Jamieson Road	Surface Treated	1350		72.36		9	0.7 Minor Rehabilitation Treatment	ST-SST	\$39,495.42
	Short Street Oak Bluffs Road	Bank Street South End of Road	North End of Road Alf Patterson Road	Surface Treated Hot Mix Asphalt	50 3050		72.36 76.15		4	4 Minor Rehabilitation Treatment 1.7 Routine Maintenance	ST-SST HMA-Crack Seal	\$1,218.99 \$5,576.90
40180	Arena Boundary Road	2.15km East of Davey Road	Piccadilly Road	Hot Mix Asphalt	450	2032	81.3	25.8		4 Routine Maintenance	HMA-Crack Seal	\$822.82
	Watson Road	Petworth Road	Boyce Road	Surface Treated	1400		41.22			5.5 Major Rehabilitation Treatment	ST-FDR & DST	\$143,353.74
	Latimer Road Bellrock Road	Dover Road Cross Road	Davidson Road Road 38	Surface Treated Hot Mix Asphalt	950 1300		72.36 88.37			0.5 Minor Rehabilitation Treatment 5.8 Routine Maintenance	ST-SST HMA-Crack Seal	\$27,793.07 \$2,773.21
46300	Valleyview Drive	South End of Road	Cedarwoods Drive	Surface Treated	500	2032	24.36	18.3	15	5.1 Major Rehabilitation Treatment	ST-FDR & DST	\$51,197.77
	Canoe Lake Road Bracken Road	Desert Lake Road Yarker Road 4	Holsgrove Lane Mclean Road	Surface Treated Surface Treated	2000 1550		33.52 72.36			9.4 Major Rehabilitation Treatment 5.6 Minor Rehabilitation Treatment	ST-FDR & DST ST-SST	\$238,922.91 \$44,590.82
	Sumac Road	Sydenham Road	East End of Road	Surface Treated	1150		37.28			3.2 Major Rehabilitation Treatment	ST-FDR & DST	\$135,418.09
	Mclean Road	Wallace Road	Colebrook Road	Surface Treated	1350		72.36			5.9 Minor Rehabilitation Treatment	ST-SST	\$39,495.42
	Keeley Road Fawn Brook Drive	Sydenham Road Spooner Road	0.30km East of Sydenham Road 0.40km North of Spooner Road	Hot Mix Asphalt Hot Mix Asphalt	300 400		87.78 69.34			I.6 Routine Maintenance	HMA-Crack Seal HMA-Slurry	\$685.68 \$10,239.55
	Sydenham Church Street	William Street	Portland Avenue	Hot Mix Asphalt	400		81.3			3.7 Routine Maintenance	HMA-Crack Seal	\$731.40
	Desert Lake Road	2.55km West of Bedford Road	1.90km West of Bedford Road	Surface Treated	650		70.1			2.2 Minor Rehabilitation Treatment	ST-SST	\$22,185.70
	Holleford Road Road 38	New Morin Road 0.56km North of Harrowsmith Road	Johnny Martin Road 0.70km North of Hinchinbrooke Road	Surface Treated Hot Mix Asphalt	2900 4750		72.36 87.76			5.6 Minor Rehabilitation Treatment 3.6 Routine Maintenance	ST-SST HMA-Crack Seal	\$98,982.35 \$11,580.45
	Amelia Street	Brewery Street	William Street	Hot Mix Asphalt	200		73.05			I.8 Preventative Maintenance	HMA-EnhSurf	\$9,215.60
	Deer Run Way	Fox Ridge Trail	Bedford Road	Hot Mix Asphalt	450		70.7	20.8		5 Preventative Maintenance	HMA-Slurry	\$11,519.50
	Holleford Road Vanluven Road	Johnny Martin Road Holleford Road	Deer Park Lane Loughborough Portland Road	Surface Treated Surface Treated	1600 2400		72.36 72.36			5.6 Minor Rehabilitation Treatment 5.6 Minor Rehabilitation Treatment	ST-SST ST-SST	\$54,610.95 \$71,384.31
56865	Sunbury Road	0.65km West of Hitchcock Drive	Hitchcock Drive	Surface Treated	700	2032	79.83	67.7	11	1.3 Preventative Maintenance	HMA-EnhSurf	\$26,878.83
	Sydenham William Street	Rutledge Road	Sydenham Mill Street	Hot Mix Asphalt	500		89.97			3.7 Routine Maintenance	HMA-Crack Seal	\$1,188.52
	Desert Lake Road Desert Lake Road	Deyos Road 0.15km East of High Falls Road	Holleford Road Bauder Drive	Surface Treated Surface Treated	2800 1550		75.04 75.04	49 49		0.1 Minor Rehabilitation Treatment 0.1 Minor Rehabilitation Treatment	ST-SST ST-SST	\$95,569.16 \$52,904.36
	Daley Road	Railton Road	0.60km North of Railton Road	Surface Treated	600		72.36	25.6		5.9 Minor Rehabilitation Treatment	ST-SST	\$17,553.52
	Wilmer Road Bedford Road	Perth Road 10	Perth Road Crescent Busch Lane	Hot Mix Asphalt Surface Treated	50 4050		89.93 75.04			2.5 Routine Maintenance	HMA-Crack Seal	\$106.66
	Bedford Road Randy Clark Road	1.5km North of Freeman Road West End of Road	Battersea Road	Surface Treated Surface Treated	4050 2200		75.04 37.28			1.8 Minor Rehabilitation Treatment 16 Major Rehabilitation Treatment	ST-SST ST-FDR & DST	\$118,486.26 \$225,270.17
	Wilmer Road	0.05km West of Perth Road 10	Perth Road 10	Hot Mix Asphalt	50	2032	87.39			3.1 Routine Maintenance	HMA-Crack Seal	\$91.42
	Percy Street Quinn Road West	Bellrock Road Wilton Road 18	Bellrock Mill Street Road 38	Hot Mix Asphalt Surface Treated	250 1550		76.15 72.36			I.1 Routine Maintenance I.1 Minor Rehabilitation Treatment	HMA-Crack Seal ST-SST	\$228.56 \$29,475.29
	Quinn Road West Verona Sand Road	West End of Road	Cross Road	Surface Treated Surface Treated	2200		72.36 72.36			1.7 Minor Rehabilitation Treatment	ST-SST	\$29,475.29 \$53,635.75
	Keeley Road	Park Valley Road	Rutledge Road	Surface Treated	2200		37.28			16 Major Rehabilitation Treatment	ST-FDR & DST	\$225,270.17
	Orser Road Perth Road 10	West End of Road 4.10km North of Perth Road Crescent	Stage Coach Road 9.60km North of Perth Road Crescent	Surface Treated Hot Mix Asphalt	1200 5500		72.36 88.37			5.6 Minor Rehabilitation Treatment 5.8 Routine Maintenance	ST-SST HMA-Crack Seal	\$35,107.04 \$11,732.82
	Buck Bay Road	2.6 km North of White Lake Road	Bob's Lake Road	Surface Treated	3800		41.22			1.5 Major Rehabilitation Treatment	ST-FDR & DST	\$389,103.02
46495	Wellington Street	Battersea Road	United Street	Hot Mix Asphalt	250	2032	89.93	29.8	2	2.5 Routine Maintenance	HMA-Crack Seal	\$533.31

APPENDIX H

Scenario 2 (Paved Roads) - Maintain Current Condition

Scenario Summary

Scenario

Name:	RNS Sc 2.1 Paved Maintain Current Condition V.1: with budget cap
Description:	Scenario 2 (Paved Roads) - Maintain Current Condition PCI of 72
Year:	2023

Optimization Settings

Planning Horizon (Years) 10 Include Priorities Yes Asset Replacement Value No Intervention Coordination No Discount Rate 0.00% Rollover No Estimate Current Condition False Operational Efficiency Yes Condition Variation 10.0%	•	
Include Priorities Yes Asset Replacement Value No Intervention Coordination No Discount Rate 0.00% Rollover No Estimate Current Condition False Operational Efficiency Yes Condition Variation 10.0%	Optimization Mode	Standard
Asset Replacement Value No Intervention Coordination No Discount Rate 0.00% Rollover No Estimate Current Condition False Operational Efficiency Yes Condition Variation 10.0%	Planning Horizon (Years)	10
Intervention Coordination No Discount Rate 0.00% Rollover No Estimate Current Condition False Operational Efficiency Yes Condition Variation 10.0%	Include Priorities	Yes
Discount Rate 0.00% Rollover No Estimate Current Condition False Operational Efficiency Yes Condition Variation 10.0%	Asset Replacement Value	No
Rollover No Estimate Current Condition False Operational Efficiency Yes Condition Variation 10.0%	Intervention Coordination	No
Estimate Current Condition False Operational Efficiency Yes Condition Variation 10.0%	Discount Rate	0.00%
Operational Efficiency Yes Condition Variation 10.0%	Rollover	No
Condition Variation 10.0%	Estimate Current Condition	False
	Operational Efficiency	Yes
Project Size Limit 2000	Condition Variation	10.0%
	Project Size Limit	2000

Optimization Objective

Туре	Min/Max	Weight (Sum = 1)	Performance Attribute
Maximize Network			
Performance	Max	1	NA
(Recommended)			

LOS Constraints

	Acce	otable	Performai	nce
--	------	--------	-----------	-----

Name	Perf. Class	Perf. Attribute	Constraint	Violation	Penalty
Min Arterial Acceptable Condition	PC3-Minor Arterial	PCI	0.0% >= 51	Soft	Extreme
Maj Art Accaptable Condition	PC4-Major Arterial	PCI	0.0% >= 51	Soft	Extreme
Target Performance					

rarget Performance

Name	Perf. Class	Perf. Attribute	Constraint	Violation	Penalty
Coll Target Condition	PC2-Collector	PCI	0.0% >= 70 by 2023	Soft	Normal
Min Art Target Condition	PC3-Minor Arterial	PCI	0.0% >= 75 by 2028	Soft	Normal
Maj Art Target Condition	PC4-Major Arterial	PCI	0.0% >= 75 by 2023	Soft	Normal
Local Target Condition	PC1-Local	PCI	>= 70 by 2023	Soft	Normal

Criticality Settings

Functional Class	10
Collector	35
Freeway	0
Local	2
Major Arterial	100
Minor Arterial	70
Minimum Maintenance Standards	6
1	0
2	100

3	65
4	35
5	15
6	0
Roadside Environment	1
Rural	40
Semi-Urban	50
Urban	60
Service Type	0
Commercial	60
Industrial	100
Residential	30
Surface Type	2
Composite	0
Concrete	0
Earth	0
Gravel	30
Hot Mix Asphalt	100
Surface Treated	60
Brick	0
Paver Interlock	0
AADT	5
less than 20	0
20 - 50	10
50 - 100	20
100 - 250	30
250 - 500	45
500 - 1000	60
1000 - 2500	75
2500 - 5000	90
5000 and over	100

Capacity Limit

Budget Constraints - RNS Sc 2.1 Paved Maintain Current Condition V.1: with budget cap

Name	Budget Type	Equality	Subset	Asset Types
Total Capital Budget	Total Capital Budget	<= (Less than or equal to)	NA	
Total Routine Maintenance	Total Routine Maintenance Budget	<= (Less than or equal to)	NA	

Budget Values - RNS Sc 2.1 Paved Maintain Current Condition V.1: with budget cap

Year	Total Capital Budget	Total Routine Maintenance
2023	3,750,000	250,000
2024	3,937,500	262,500
2025	4,134,375	275,625
2026	4,341,093	289,406
2027	4,558,148	303,876
2028	4,786,055	319,070
2029	5,025,358	335,023
2030	5,276,626	351,775
2031	5,540,457	369,363
2032	5.817.480	387.832

Optimization Result

Scenario Summary

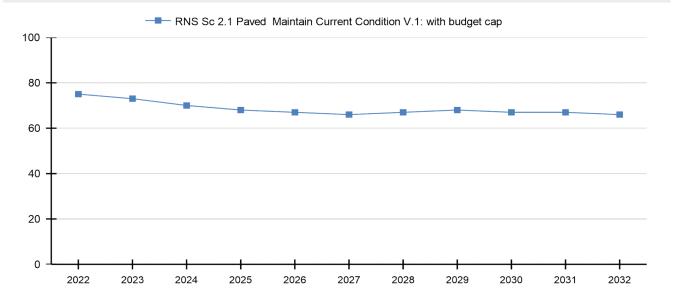
Scenario

Name:	RNS Sc 2.1 Paved Maintain Current Condition V.1: with budget cap	
Description:	Scenario 2 (Paved Roads) - Maintain Current Condition at PCI of 72	
Year:	2023	

Optimization Settings

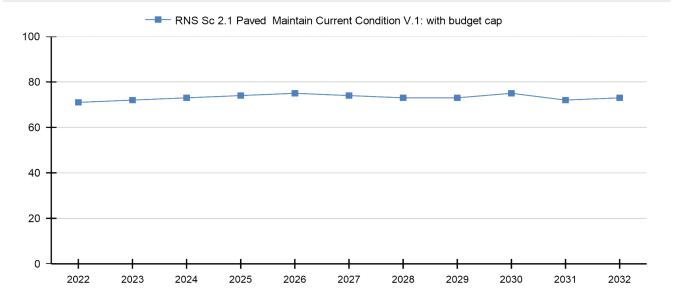
- Paining		
Optimization Mode	Standard	
Planning Horizon (Years)	10	
Include Priorities	Yes	
Asset Replacement Value	No	
Estimate Current Condition	False	
Operational Efficiency	Yes	

HMA PCI Projection



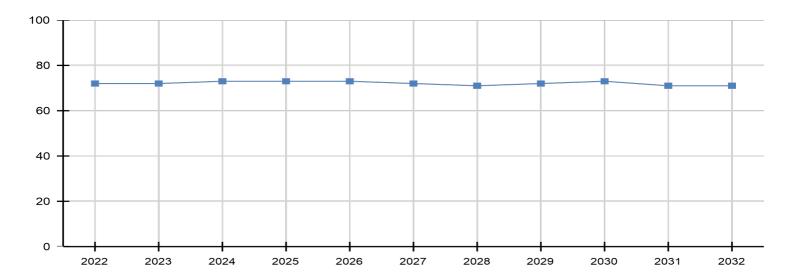
Year	'.1: with budget cap
2022	75
2023	73
2024	70
2025	68
2026	67
2027	66
2028	67
2029	68
2030	67
2031	67
2032	66

ST PCI Projection



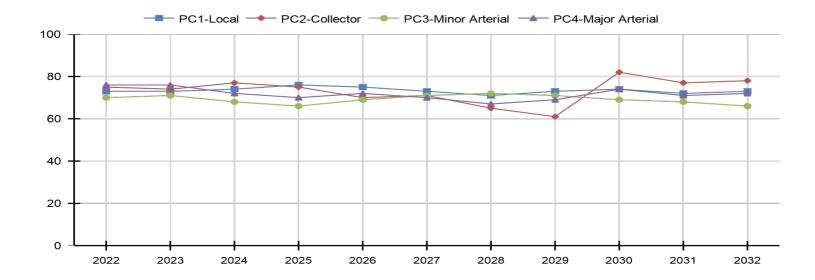
Year	'.1: with budget cap
2022	71
2023	72
2024	73
2025	74
2026	75
2027	74
2028	73
2029	73
2030	75
2031	72
2032	73

Network Condition



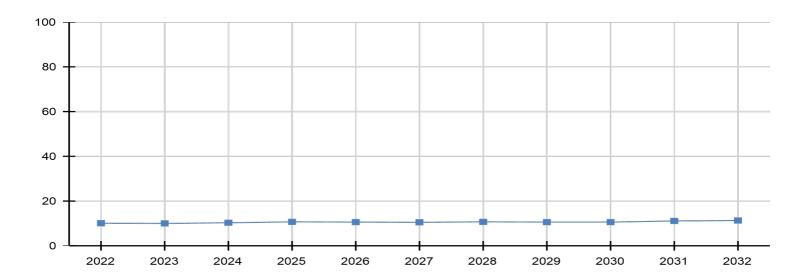
Year	Condition
2022	72
2023	72
2024	73
2025	73
2026	73
2027	72
2028	71
2029	72
2030	73
2031	71
2032	71

Network Condition by Performance Class



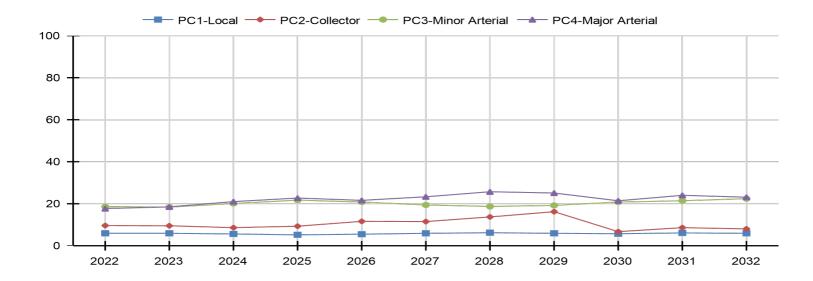
Year	PC1-Local	PC2-Collector 3-Min	nor Arterial 34-Maj	or Arterial
2022	73	75	70	76
2023	73	74	71	76
2024	74	77	68	72
2025	76	75	66	70
2026	75	70	69	72
2027	73	71	71	70
2028	71	65	72	67
2029	73	61	71	69
2030	74	82	69	74
2031	72	77	68	71
2032	73	78	66	72

Network Risk Index



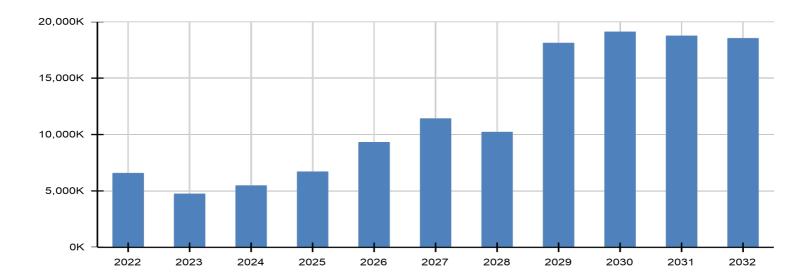
Year	Value
2022	10
2023	10
2024	10
2025	11
2026	11
2027	10
2028	11
2029	11
2030	11
2031	11
2032	11

Network Risk Index by Performance Class



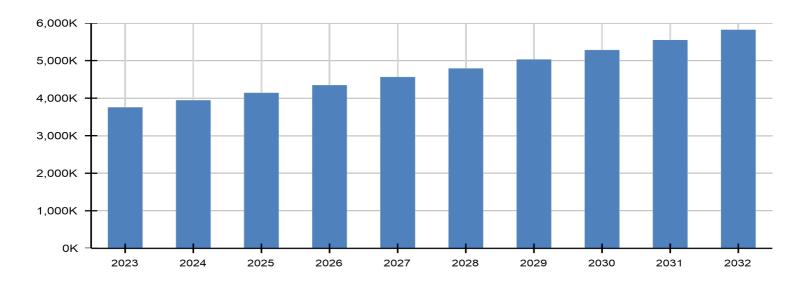
Year	PC1-Local	PC2-Collector	C3-Minor Arteria	C4-Major Arteria
2022	6	10	19	18
2023	6	10	18	19
2024	6	9	20	21
2025	5	9	22	23
2026	6	12	21	22
2027	6	12	19	23
2028	6	14	19	26
2029	6	16	19	25
2030	6	7	21	21
2031	6	9	21	24
2032	6	8	22	23

Deficit Projection



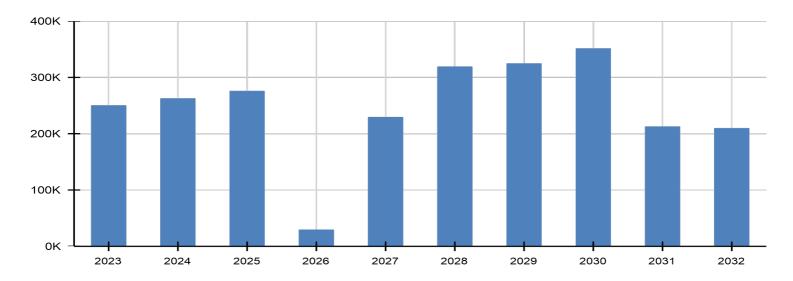
Year	Value
2022	\$6,568,110
2023	\$4,736,829
2024	\$5,468,082
2025	\$6,701,666
2026	\$9,311,333
2027	\$11,406,928
2028	\$10,209,670
2029	\$18,103,883
2030	\$19,100,684
2031	\$18,745,313
2032	\$18,526,738

Capital Expenditure



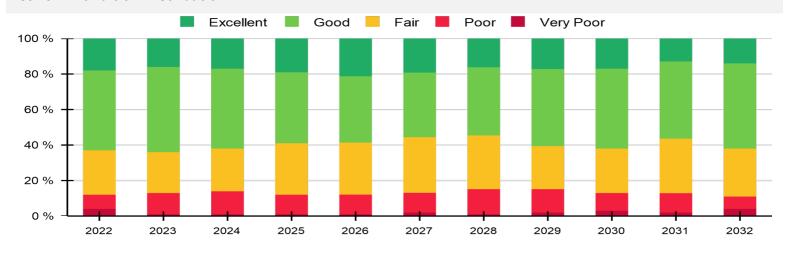
Year	Value
2023	\$3,749,095
2024	\$3,937,269
2025	\$4,134,241
2026	\$4,340,253
2027	\$4,557,802
2028	\$4,785,920
2029	\$5,024,906
2030	\$5,275,985
2031	\$5,539,968
2032	\$5,816,456

Maintenance Expenditure



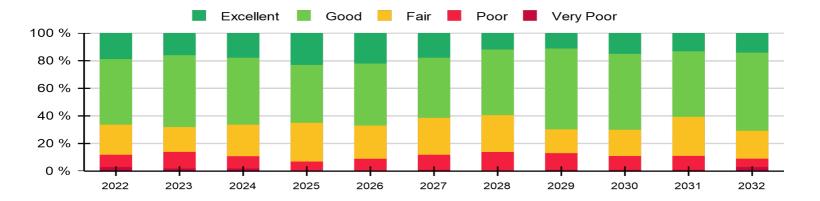
Year	Value
2023	\$249,981
2024	\$262,441
2025	\$275,584
2026	\$29,333
2027	\$229,422
2028	\$318,990
2029	\$324,688
2030	\$351,201
2031	\$212,529
2032	\$209,698

Network Condition Distribution



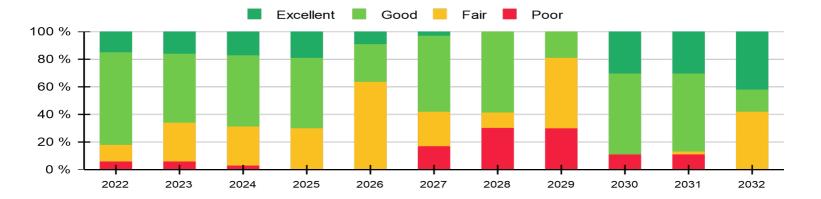
Year	Excellent	Good	Fair	Poor	Very Poor
2022	18%	45%	25%	8%	4%
2023	16%	48%	23%	12%	1%
2024	17%	45%	24%	13%	1%
2025	19%	40%	29%	11%	1%
2026	21%	37%	29%	11%	1%
2027	19%	36%	31%	11%	2%
2028	16%	38%	30%	14%	1%
2029	17%	43%	24%	13%	2%
2030	17%	45%	25%	10%	3%
2031	13%	44%	31%	11%	2%
2032	14%	48%	27%	7%	4%

PC1-Local Condition Distribution



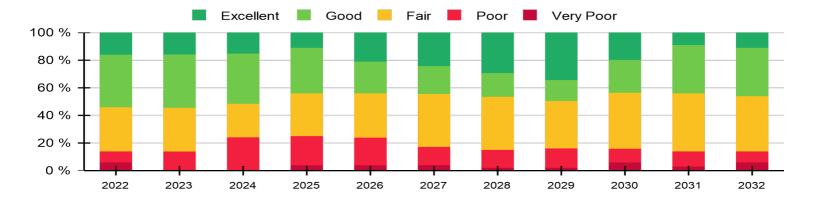
Year	Excellent	Good	Fair	Poor	Very Poor
2022	19%	48%	22%	9%	3%
2023	16%	52%	18%	12%	2%
2024	18%	49%	23%	9%	2%
2025	23%	42%	28%	7%	0%
2026	22%	45%	24%	9%	0%
2027	18%	44%	27%	11%	1%
2028	12%	48%	27%	14%	0%
2029	11%	58%	17%	12%	1%
2030	15%	55%	19%	10%	1%
2031	13%	47%	28%	10%	1%
2032	14%	56%	20%	6%	3%

PC2-Collector Condition Distribution



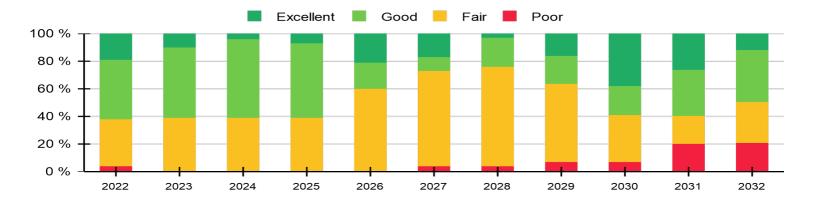
Year	Excellent	Good	Fair	Poor
2022	15%	67%	12%	6%
2023	16%	50%	28%	6%
2024	17%	51%	28%	3%
2025	19%	51%	30%	0%
2026	9%	27%	63%	0%
2027	3%	55%	25%	17%
2028	0%	58%	11%	30%
2029	0%	19%	51%	30%
2030	30%	58%	0%	11%
2031	30%	56%	2%	11%
2032	42%	16%	42%	0%

PC3-Minor Arterial Condition Distribution



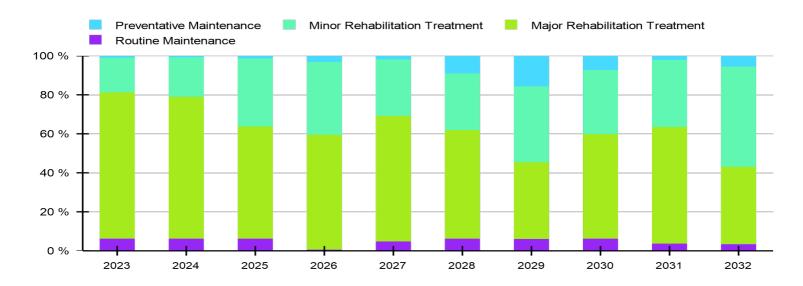
Year	Excellent	Good	Fair	Poor	Very Poor
2022	16%	38%	32%	8%	6%
2023	16%	39%	32%	14%	0%
2024	15%	36%	24%	24%	0%
2025	11%	33%	31%	21%	4%
2026	21%	23%	32%	20%	4%
2027	24%	20%	38%	13%	4%
2028	29%	17%	38%	13%	2%
2029	34%	15%	34%	14%	2%
2030	20%	24%	41%	10%	6%
2031	9%	35%	42%	11%	3%
2032	11%	35%	40%	8%	6%

PC4-Major Arterial Condition Distribution



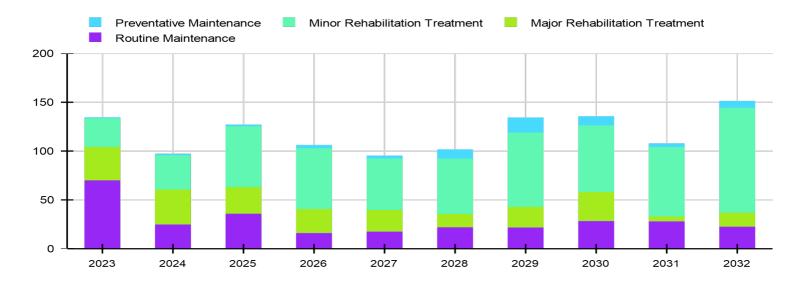
Year	Excellent	Good	Fair	Poor
2022	19%	43%	34%	4%
2023	10%	51%	39%	0%
2024	4%	57%	39%	0%
2025	7%	54%	39%	0%
2026	21%	19%	60%	0%
2027	17%	10%	69%	4%
2028	3%	21%	72%	4%
2029	16%	20%	56%	7%
2030	38%	21%	34%	7%
2031	26%	33%	20%	20%
2032	12%	38%	30%	21%

Capital Expenditure by Treatment Type



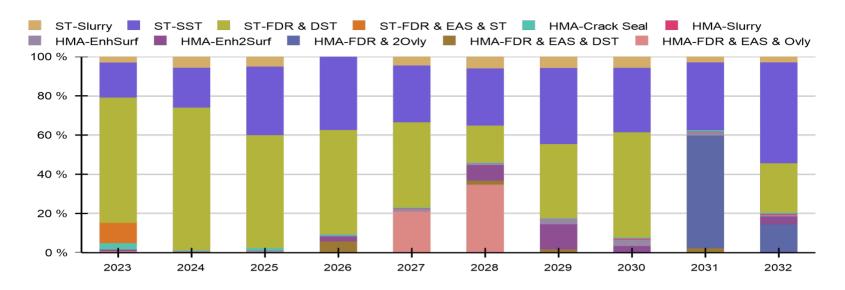
Year	Preventative Maintenance	Minor Rehabilitation Treatment	Major Rehabilitation Treatment	Routine Maintenance	Total
2023	\$35,789	\$712,552	\$3,000,754	\$249,981	\$3,999,076
2024	\$28,039	\$854,897	\$3,054,333	\$262,441	\$4,199,710
2025	\$54,512	\$1,542,020	\$2,537,709	\$275,584	\$4,409,825
2026	\$135,426	\$1,634,208	\$2,570,619	\$29,333	\$4,369,586
2027	\$84,545	\$1,387,454	\$3,085,803	\$229,422	\$4,787,224
2028	\$457,039	\$1,489,643	\$2,839,238	\$318,990	\$5,104,910
2029	\$838,296	\$2,077,692	\$2,108,918	\$324,688	\$5,349,594
2030	\$410,224	\$1,850,683	\$3,015,078	\$351,201	\$5,627,186
2031	\$114,107	\$1,988,371	\$3,437,490	\$212,529	\$5,752,497
2032	\$328,036	\$3,100,312	\$2,388,108	\$209,698	\$6,026,154
Total	\$2,486,013	\$16,637,832	\$28,038,050	\$2,463,867	\$49,625,762

Project Size by Treatment Type (Km)



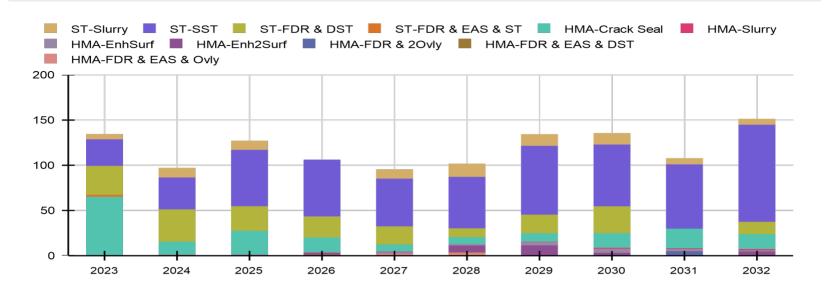
Year	Preventative Maintenance	Minor Rehabilitation Treatment	Major Rehabilitation Treatment	Routine Maintenance	Total
2023	0.75	29.32	34.25	70.00	134.32
2024	1.10	35.20	35.70	24.93	96.93
2025	1.55	62.30	27.20	35.90	126.95
2026	2.85	62.45	24.50	16.14	105.94
2027	2.60	52.80	22.15	17.60	95.15
2028	9.05	56.83	13.65	21.94	101.47
2029	15.10	76.10	21.05	21.90	134.15
2030	8.95	68.40	29.55	28.45	135.35
2031	3.50	71.13	4.90	28.10	107.63
2032	6.75	107.40	14.34	22.65	151.14
Total	52.20	621.93	227.29	287.61	1,189.03

Capital Expenditure by Treatment Method



Treatment	2023	2024	2025	2026	2027	2028	2029	2030	2031	2032	Total
ST-Slurry	\$120,610	\$236,762	\$224,438	\$0	\$214,468	\$305,008	\$306,989	\$319,863	\$166,903	\$174,633	\$2,069,674
ST-SST	\$712,552	\$854,897	\$1,542,020	\$1,634,208	\$1,387,454	\$1,489,643	\$2,077,692	\$1,850,683	\$1,988,371	\$3,100,312	\$16,637,832
ST-FDR & DST	\$2,554,763	\$3,054,333	\$2,537,709	\$2,319,630	\$2,081,303	\$959,378	\$2,017,597	\$3,015,078	\$0	\$1,517,160	\$20,056,951
ST-FDR & EAS & ST	\$416,262	\$0	\$0	\$0	\$0	\$0	\$0	\$0	\$0	\$0	\$416,262
HMA-Crack Seal	\$129,371	\$25,678	\$51,146	\$29,333	\$14,955	\$13,982	\$17,699	\$31,338	\$45,626	\$35,066	\$394,194
HMA-Slurry	\$2,142	\$28,039	\$0	\$4,546	\$12,752	\$1,182	\$8,443	\$31,576	\$15,288	\$34,772	\$138,740
HMA-EnhSurf	\$0	\$0	\$54,512	\$18,266	\$71,793	\$52,603	\$143,546	\$185,143	\$98,819	\$47,532	\$672,214
HMA-Enh2Surf	\$33,647	\$0	\$0	\$112,614	\$0	\$403,253	\$686,308	\$193,505	\$0	\$245,733	\$1,675,060
HMA-FDR & 20vly	\$0	\$0	\$0	\$0	\$0	\$0	\$0	\$0	\$3,304,476	\$870,947	\$4,175,423
HMA-FDR & EAS & DST	\$0	\$0	\$0	\$250,989	\$0	\$104,452	\$91,321	\$0	\$133,014	\$0	\$579,776
HMA-FDR & EAS & Ovly	\$29,729	\$0	\$0	\$0	\$1,004,500	\$1,775,409	\$0	\$0	\$0	\$0	\$2,809,638
Total	\$3,999,076	\$4,199,709	\$4,409,825	\$4,369,586	\$4,787,225	\$5,104,910	\$5,349,595	\$5,627,186	\$5,752,497	\$6,026,155	\$49,625,764

Project Size by Treatment Method (Km)



Treatment	2023	2024	2025	2026	2027	2028	2029	2030	2031	2032	Total
ST-Slurry	5.60	10.45	9.85	0.00	9.80	14.25	12.55	12.30	6.55	6.25	87.60
ST-SST	29.32	35.20	62.30	62.45	52.80	56.83	76.10	68.40	71.13	107.40	621.93
ST-FDR & DST	32.00	35.70	27.20	23.25	20.10	9.75	20.55	29.55	0.00	13.70	211.80
ST-FDR & EAS & ST	2.20	0.00	0.00	0.00	0.00	0.00	0.00	0.00	0.00	0.00	2.20
HMA-Crack Seal	64.40	14.48	26.05	16.14	7.80	7.69	9.35	16.15	21.55	16.40	200.01
HMA-Slurry	0.10	1.10	0.00	0.20	0.55	0.10	0.35	1.30	0.60	1.30	5.60
HMA-EnhSurf	0.00	0.00	1.55	0.60	2.05	1.45	3.80	4.30	2.90	1.30	17.95
HMA-Enh2Surf	0.65	0.00	0.00	2.05	0.00	7.50	10.95	3.35	0.00	4.15	28.65
HMA-FDR & 20vly	0.00	0.00	0.00	0.00	0.00	0.00	0.00	0.00	4.30	0.64	4.94
HMA-FDR & EAS & DST	0.00	0.00	0.00	1.25	0.00	0.50	0.50	0.00	0.60	0.00	2.85
HMA-FDR & EAS & Ovly	0.05	0.00	0.00	0.00	2.05	3.40	0.00	0.00	0.00	0.00	5.50
Total	134.32	96.93	126.95	105.94	95.15	101.47	134.15	135.35	107.63	151.14	1,189.03

ID Name	Start Position	End Position	Surface Type	(m) Year		Condition C	- 1		Applied Treatment	Budge
955 Spooner Road 930 Alton Road	Perth Road 10 Road 38	East End of Road Loughborough Portland Road	Surface Treated Surface Treated	550 2700	2023	63.01 26.55	22.5 20.6	7.5 Minor Rehabilitation Treatment 16.7 Major Rehabilitation Treatment	ST-SST ST-FDR & DST	\$ 23
515 Bradshaw Road	Road 38	Bob's Lake Road	Hot Mix Asphalt	900	2023	77.69	29	5.3 Routine Maintenance	HMA-Crack Seal	\$
570 Verona Sand Road	Cross Road	0.70km East of Cross Road	Surface Treated	700	2023	49.57	25.6	12.9 Major Rehabilitation Treatment	ST-FDR & DST	\$ 4
370 Frontenac Road	Mount Chesney Road	Battersea Road	Surface Treated	500	2023	63.01	22.5	7.5 Minor Rehabilitation Treatment	ST-SST	\$ 1
230 Centreville Road	Devil Lake Road	0.40km East of Devil Lake Road	Surface Treated	400	2023	63.01	22.5	7.5 Minor Rehabilitation Treatment	ST-SST	\$
105 Washburn Road	Battersea Road	Ida Hill Road	Surface Treated	2000	2023	60.46	29.6	10.9 Minor Rehabilitation Treatment	ST-SST	\$ 4
320 Yarker Road 4	Camden Portland Boundary Road	Wilton Road 18	Hot Mix Asphalt	3750	2023	79.83	71	11.9 Routine Maintenance	HMA-Crack Seal	\$
370 Leveque Road	0.10km North of Bellrock Mill Street	Bellrock Pero Road	Surface Treated	1000	2023	63.01	9.6	3.2 Minor Rehabilitation Treatment	ST-SST	\$ 2
LSS Mary Moore Road	2.07km North of Church Road (Bellrock)	3.17km North of Church Road (Bellrock)	Surface Treated	1100	2023	63.01	25.6	8.6 Minor Rehabilitation Treatment	ST-SST	\$ 2
510 Wellington Street	United Street	Milburn Road	Surface Treated	550	2023	67.66	25.6	7.1 Minor Rehabilitation Treatment	ST-SST	\$ 1
335 Perth Road 10	3.90km North of Perth Road Crescent	4.10km North of Perth Road Crescent	Hot Mix Asphalt	200	2023	79.83	71	11.9 Routine Maintenance	HMA-Crack Seal	\$
590 Cross Road	Bellrock Road	Verona Sand Road	Surface Treated	550	2023	49.57	22.5	11.4 Major Rehabilitation Treatment	ST-FDR & DST	\$ 3
360 Walker Street	Verona Street	Road 38	Hot Mix Asphalt	50	2023	38.95	21.7	14.8 Major Rehabilitation Treatment	HMA-FDR & EAS & Ovly	
525 Battersea Road 925 Orser Road	Burnt Hills Road 1.20km East of Stage Coach Road	1.70km North of Burnt Hills Road Sydenham Road	Surface Treated Hot Mix Asphalt	1700 100	2023	34.75 73.35	49 32.1	36.8 Major Rehabilitation Treatment 7.1 Preventative Maintenance	ST-FDR & DST HMA-Slurry	\$ 14
750 Wilton Road 18 550 Round Lake Road	0.37km West of Road 38 1.20km East of Latimer Road	0.12km West of Road 38 2.20km East of Latimer Road	Hot Mix Asphalt Surface Treated	250 1000	2023 2023	87.57 63.01	87.5 20	9 Routine Maintenance 6.7 Minor Rehabilitation Treatment	HMA-Crack Seal ST-SST	\$ 2
955 Hogan Road	West End of Road	Wilmer Road	Surface Treated	1900	2023	63.01	22.5	7.5 Minor Rehabilitation Treatment	ST-SST	\$ 3
920 Bellrock Road	Bellrock Mill Street	Long Swamp Road	Hot Mix Asphalt	2100	2023	83.77	71	9.6 Routine Maintenance	HMA-Crack Seal	\$
795 Perth Road 10	0.85km North of McComish Lane	6.00km North of McComish Lane	Hot Mix Asphalt	5150	2023	79.83	71	11.9 Routine Maintenance	HMA-Crack Seal	
775 Wilton Road 18	0.12km West of Road 38	Road 38	Hot Mix Asphalt	120	2023	82.6	87.5	12.6 Routine Maintenance	HMA-Crack Seal	\$
780 Burnett Road	South End of Road	Road 38	Surface Treated	300	2023	63.01	20.4	6.8 Minor Rehabilitation Treatment	ST-SST	\$
235 Florida Road	1.30km South of Henderson Road	Henderson Road	Surface Treated	1300	2023	29.94	22.5	17.6 Major Rehabilitation Treatment	ST-FDR & DST	\$ 11
000 Stage Coach Road	Campbell Road	Rutledge Road	Hot Mix Asphalt	650	2023	61.64	49.8	17.6 Preventative Maintenance	HMA-Enh2Surf	\$ 3
790 Perth Road 10	McComish Lane	0.85km North of McComish Lane	Hot Mix Asphalt	850	2023	83.77	71	9.6 Routine Maintenance	HMA-Crack Seal	\$
100 Harrowsmith Road	Road 38	0.45km East of Road 38	Hot Mix Asphalt	450	2023	78.32	87.5	15.8 Routine Maintenance	HMA-Crack Seal	\$
290 Rutledge Road 140 Colebrook Road	Wheatley Street 3.80km East of Camden Portland Boundary Road	Storm Haven Lane 5.30km East of Camden Portland Boundary Road	Hot Mix Asphalt Surface Treated	1100 1500	2023 2023	78.32 63.01	89.6 31.9	16.1 Routine Maintenance 10.7 Minor Rehabilitation Treatment	HMA-Crack Seal ST-SST	\$ \$ 3
575 Craig Road	Road 38	3.75km North of Road 38	Surface Treated	3750	2023	20.4	25.6	21.8 Major Rehabilitation Treatment	ST-FDR & DST	\$ 26
865 Hinchinbrooke Road	0.20km North of Road 38	0.29km North of Trousdale Road	Surface Treated	1000	2023	63.01	20.6	6.9 Minor Rehabilitation Treatment	ST-SST	
175 River Road 230 Bedford Road	West End of Road 1.2km North of Freeman Road	Petworth Road 1.5km North of Freeman Road	Surface Treated Hot Mix Asphalt	250 300	2023	63.01 79.83	20.4	6.8 Minor Rehabilitation Treatment 10.1 Routine Maintenance	ST-SST HMA-Crack Seal	\$
060 Rutledge Road	Loughborough Portland Road	0.13km West of Sydenham Church Street	Hot Mix Asphalt	1400	2023	87.76	76.2	7.7 Routine Maintenance	HMA-Crack Seal	\$ \$
265 Railton Road	Sydenham Road	0.05km East of Sydenham Road	Hot Mix Asphalt	50	2023	84.78	45.8	5.8 Routine Maintenance	HMA-Crack Seal	\$ 1
545 Perth Road 10	Spooner Road	Moreland Dixon Road	Hot Mix Asphalt	5400	2023	75.1	85	17.6 Routine Maintenance	HMA-Crack Seal	
ISO Kildeer Drive	Pine Ridge Road	North End of Road	Surface Treated	200	2023	72.36	9.6	2.2 Minor Rehabilitation Treatment4.7 Routine Maintenance	ST-SST	\$
ISO Verona Street	Verona Sand Road	North End of Road	Hot Mix Asphalt	900	2023	77.03	24.8		HMA-Crack Seal	\$
10 Desert Lake Road	0.15km West of High Falls Road	0.15km East of High Falls Road	Surface Treated	300	2023	85.04	52.1	6.4 Minor Rehabilitation Treatment	ST-SST	\$
25 Sydenham Road	Horning Road	2.00km North of Horning Road	Hot Mix Asphalt	2000	2023	82.88	85	12.1 Routine Maintenance	HMA-Crack Seal	
75 Quarry Road	0.40km North of Boyce Road	1.30km North of Boyce Road	Surface Treated	900 900	2023	63.01 60.46	9.6	3.2 Minor Rehabilitation Treatment	ST-SST ST-SST	\$ 2
85 Revell Road 75 Loughborough Portland I		North End of Road Alton Road	Surface Treated Surface Treated	1400	2023	38.94	18.3 45.6	6.7 Minor Rehabilitation Treatment 31.2 Major Rehabilitation Treatment	ST-FDR & DST	\$ 11
95 Kingston Road 80 Norway Road	Road 38 Draper Lake Road	Harrowsmith Road Charlie Green Road	Hot Mix Asphalt Surface Treated	300 100	2023 2023	78.41 77.08	27.9 25.6	5 Routine Maintenance 4.8 Routine Maintenance	HMA-Crack Seal ST-Slurry	\$
45 George Street	Sydenham Mill Street	Wheatley Street	Hot Mix Asphalt	150	2023	87.76	76.9	7.8 Routine Maintenance	HMA-Crack Seal	\$
95 Desert Lake Road	Road 38	0.15km West of High Falls Road	Surface Treated	2950	2023	34.75	52.1	39.1 Major Rehabilitation Treatment	ST-FDR & DST	\$ 2
50 Battersea Road	2.30km North of Burnt Hills Road	4.50km North of Burnt Hills Road	Surface Treated	2200	2023	24.36	49	40.4 Major Rehabilitation Treatment	ST-FDR & EAS & ST	\$ 4
50 Battersea Road	Sunbury Road	Larry York Road	Hot Mix Asphalt	5200	2023	83.77	74.2	10 Routine Maintenance	HMA-Crack Seal	
50 Perth Road 10	9.60km North of Perth Road Crescent Orser Road	Roushorn Road	Hot Mix Asphalt	1200	2023	83.77	71	9.6 Routine Maintenance	HMA-Crack Seal	\$
10 Sydenham Road		1.45km North of Keeley Road	Hot Mix Asphalt	5250	2023	75.1	82.9	17.2 Routine Maintenance	HMA-Crack Seal	\$
30 Battersea Mill Street	Battersea Road	South End of Road	Surface Treated	150	2023	33.52	15.4	11.7 Major Rehabilitation Treatment	ST-FDR & DST	\$
35 Gorr Road 80 Railton Road	Road 38 0.05km East of Sydenham Road	East End of Road Cliffside Drive	Surface Treated Surface Treated	900 2900	2023	41.22 77.74	20.4 45.6	13.1 Major Rehabilitation Treatment 8.4 Routine Maintenance	ST-FDR & DST ST-Slurry	\$
DS Rutledge Road	Storm Haven Lane	2.20km East of Sydenham Road	Hot Mix Asphalt	2750	2023	82.88	74.2	10.5 Routine Maintenance	HMA-Crack Seal	\$
15 Road 38	Desert Lake Road	0.80km North of Snider Road	Hot Mix Asphalt	3100	2023	78.69	82.9	14.7 Routine Maintenance	HMA-Crack Seal	
55 Perth Road 10	Roushorn Road	Clear Lake Road	Hot Mix Asphalt	500	2023	83.77	71	9.6 Routine Maintenance	HMA-Crack Seal	\$
55 Sydenham Road	1.45km North of Keeley Road	Rutledge Road	Hot Mix Asphalt	350	2023	78.69	82.9	14.7 Routine Maintenance	HMA-Crack Seal	\$
50 George Street 35 North Shore Crescent	Wheatley Street Perth Road 10	Portland Avenue Perth Road 10	Hot Mix Asphalt Surface Treated	200 1100	2023 2023	82.88 63.01	76.9 25.6	10.9 Routine Maintenance 8.6 Minor Rehabilitation Treatment	HMA-Crack Seal ST-SST	\$
70 Redmond Road	0.25km West of Holleford Road	Holleford Road	Surface Treated	250	2023	67.66	9.6	2.6 Minor Rehabilitation Treatment	ST-SST	\$
DS Bellrock Road	West End of Road	Bellrock Mill Street	Hot Mix Asphalt	3350	2023	78.69	81.2	14.4 Routine Maintenance	HMA-Crack Seal	\$
90 Ormsbee Road	Milburn Road	East End of Road	Surface Treated	2650	2023	26.55	28.8	23.2 Major Rehabilitation Treatment	ST-FDR & DST	\$ 2
75 Mustard Road	East End of Road	Craig Road	Surface Treated	250	2023	63.01	9.6	3.2 Minor Rehabilitation Treatment	ST-SST	\$
75 Rutledge Road	0.13km West of Sydenham Church Street	Wheatley Street	Hot Mix Asphalt	550	2023	82.6	89.6	12.9 Routine Maintenance	HMA-Crack Seal	\$
55 Greenfield Road	West End of Road	0.70km West of Perth Road 10	Surface Treated	150	2023	37.28	22.5	16 Major Rehabilitation Treatment	ST-FDR & DST	\$
35 Kerr Road	Petworth Road	North End of Road	Surface Treated	600	2023	45.32	20.4	11.7 Major Rehabilitation Treatment	ST-FDR & DST	\$
90 Quinn Road East 35 Holleford Road	Road 38 0.15km East of Road 38	East End of Road Vanluven Road	Surface Treated Surface Treated	1600 1600	2023	63.01 63.01	22.5	7.5 Minor Rehabilitation Treatment 9.6 Minor Rehabilitation Treatment	ST-SST ST-SST	\$
10 Canoe Lake Road	3.0km South of Westport Road	3.4km South of Westport Road	Hot Mix Asphalt	350	2023	77.69	25.8	4.8 Routine Maintenance	HMA-Crack Seal	\$
25 Easy Street	West End of Road	Road 38	Surface Treated	100	2023	45.32	9.6	5.5 Major Rehabilitation Treatment	ST-FDR & DST	\$
25 Battersea Road	Moreland Dixon Road	Sunbury Road	Hot Mix Asphalt	500	2023	87.57	87.5	9 Routine Maintenance	HMA-Crack Seal	\$
85 Factory Road	Washburn Road	Sunbury Road	Surface Treated	1400	2023	49.57	20.4	10.3 Major Rehabilitation Treatment	ST-FDR & DST	\$ 1
40 Tom Watson Road	West End of Road	Watson Road	Surface Treated	400	2023	49.57	9.6	4.8 Major Rehabilitation Treatment	ST-FDR & DST	\$
25 Wilton Road 18	0.65km West of Road 38	0.37km West of Road 38	Hot Mix Asphalt	280	2023	78.32	87.5	15.8 Routine Maintenance	HMA-Crack Seal	\$
45 Cedarwoods Drive	Road 38	Valleyview Drive	Surface Treated	360	2023	63.01	17.5	5.9 Minor Rehabilitation Treatment	ST-SST	\$
75 Battersea Road	1.70km North of Burnt Hills Road 5.0km East of Battersea Road	2.30km North of Burnt Hills Road 0.61km West of Carrying Place Road	Surface Treated	600 1000	2023	38.61 77.08	62.3 28.8	42.9 Major Rehabilitation Treatment	ST-FDR & DST ST-Slurry	\$
55 Burnt Hills Road 00 Jamieson Road	Road 38	1.30km East of Road 38	Surface Treated Surface Treated	1300	2023	63.01	25.6	5.4 Routine Maintenance 8.6 Minor Rehabilitation Treatment	ST-SST	\$
00 Valleyview Drive	South End of Road	Cedarwoods Drive	Surface Treated	500	2023	60.46	18.3	6.7 Minor Rehabilitation Treatment	ST-SST	\$
40 Bracken Road	Yarker Road 4	Mclean Road	Surface Treated	1550	2023	45.32	28.8	16.6 Major Rehabilitation Treatment	ST-FDR & DST	\$ 1
05 Mclean Road	Wallace Road	Colebrook Road	Surface Treated	1350	2023	49.57	25.6	12.9 Major Rehabilitation Treatment	ST-FDR & DST	\$ 1
60 Quarry Road	Boyce Road	0.40km North of Boyce Road	Surface Treated	400	2023	63.01	9.6	3.2 Minor Rehabilitation Treatment	ST-SST	\$
00 Bedford Road	Portland Avenue	Alton Road	Hot Mix Asphalt	1000	2023	82.88	76.9	10.9 Routine Maintenance 2.6 Minor Rehabilitation Treatment	HMA-Crack Seal	\$
70 Ernie Road	West End of Road	Lower Round Lake Road	Surface Treated	400	2023	67.66	9.6		ST-SST	\$
00 Verona Sand Road	McMahon Drive	Road 38	Hot Mix Asphalt	250	2023	79.87	32.9	5.5 Routine Maintenance	HMA-Crack Seal	\$
80 Holmes Road	Lakefield Drive	Davidson Road	Surface Treated	1500	2023	77.08	31.9	6 Routine Maintenance	ST-Slurry	\$
10 Sydenham Mill Street 80 Sydenham William Street	Rutledge Road	George Street Sydenham Mill Street	Hot Mix Asphalt Hot Mix Asphalt	400 500	2023	78.69 86.05	70.6 44.8	12.5 Routine Maintenance 5.2 Routine Maintenance	HMA-Crack Seal HMA-Crack Seal	\$ \$ \$
00 Bradford Road	Wolfe Swamp Road	Ellerbeck Road	Surface Treated	650	2023	63.01	20.4	6.8 Minor Rehabilitation Treatment	ST-SST	\$
55 Desert Lake Road	Deyos Road	Holleford Road	Surface Treated	2800	2023	75.04	49	10.1 Minor Rehabilitation Treatment	ST-SST	\$
35 Cedarwoods Drive	Valleyview Drive	0.30km North of Valleyview Drive	Surface Treated	310	2023	67.66	17.5	4.8 Minor Rehabilitation Treatment	ST-SST	\$
25 Desert Lake Road	0.15km East of High Falls Road	Bauder Drive	Surface Treated	1550	2023	75.04	49	10.1 Minor Rehabilitation Treatment	ST-SST	\$
90 Wilton Road 18	3.6km West of Yarker Road 4	Yarker Road 4	Hot Mix Asphalt	3600	2023	76.48	71	13.9 Routine Maintenance	HMA-Crack Seal	\$
80 Graham Road	Park Street	West End of Road	Surface Treated	500	2023	41.22	17.5	11.3 Major Rehabilitation Treatment	ST-FDR & DST	\$
95 Norway Road	McFadden Road	Wilmer Road	Surface Treated	1900	2023	63.01	25.6	8.6 Minor Rehabilitation Treatment	ST-SST	\$
15 Harrowsmith Road 80 Percy Street	0.45km East of Road 38 Bellrock Road	Loughborough Portland Road Bellrock Mill Street	Hot Mix Asphalt Hot Mix Asphalt	3200 250	2023 2023	78.69 77.69	74.2 20.8	13.1 Routine Maintenance 3.8 Routine Maintenance	HMA-Crack Seal HMA-Crack Seal	\$ \$ \$
05 Quinn Road West	Wilton Road 18	Road 38	Surface Treated	1550	2023	49.57	22.5	11.4 Major Rehabilitation Treatment	ST-FDR & DST	\$
05 Orser Road 30 Rideau Road	West End of Road 0.75km North of Burnt Hills Road	Stage Coach Road North End of Road	Surface Treated Surface Treated	1200 100	2023 2023	49.57 77.08	28.8 22.5	14.5 Major Rehabilitation Treatment 4.2 Routine Maintenance	ST-FDR & DST ST-Slurry	\$ 1
15 Bedford Road	Alton Road	Freeman Road	Surface Treated	3850	2023	31.08	57.1	44.4 Major Rehabilitation Treatment	ST-FDR & DST	\$ 3
50 Perth Road 10	4.10km North of Perth Road Crescent	9.60km North of Perth Road Crescent	Hot Mix Asphalt	5500	2023	76.48	71	13.9 Routine Maintenance	HMA-Crack Seal	\$
30 Road 38	0.80km North of Snider Road	Piccadilly Road	Hot Mix Asphalt	750	2023	78.69	82.9	14.7 Routine Maintenance 7.5 Minor Rehabilitation Treatment	HMA-Crack Seal	\$
35 Deyos Road	Morey Lane	James Wilson Road	Surface Treated	2500	2024	63.01	22.5		ST-SST	\$
15 Lakefield Drive 25 Boyce Road	1.30km South of Holmes Road 0.7km West of Road 38	Holmes Road Road 38	Surface Treated Hot Mix Asphalt	1300 680	2024 2024 2024	63.01 83.45	28.8 32.1	9.6 Minor Rehabilitation Treatment 4.4 Routine Maintenance	ST-SST HMA-Crack Seal	\$ \$
90 Perth Road 10	North Shore Crescent	Perth Road Crescent	Hot Mix Asphalt	5300	2024	87.76	74.2	7.5 Routine Maintenance	HMA-Crack Seal	\$
20 Railton Road 40 Morrison Road	Murvale Road West End of Road	Stage Coach Road Wilmer Road	Surface Treated Surface Treated	1800 1200	2024	77.74 49.57	39.4 22.5	7.3 Routine Maintenance 11.4 Major Rehabilitation Treatment	ST-Slurry ST-FDR & DST	\$
90 German Road	Petworth Road	1.65km North of Petworth Road	Surface Treated	1650	2024	63.01	22.5	7.5 Minor Rehabilitation Treatment	ST-SST	\$
35 Latimer Road	Davidson Road	1.70km West of Perth Road 10	Surface Treated	2900	2024	37.28	25.6	18.2 Major Rehabilitation Treatment	ST-FDR & DST	\$ 2
LS Holleford Road	Trousdale Road	New Morin Road	Surface Treated	1800	2024	63.01	22.5	7.5 Minor Rehabilitation Treatment	ST-SST	\$
LO Peters Road	Harrowsmith Road	East End of Road	Surface Treated	300	2024	67.66	11.7	3.2 Minor Rehabilitation Treatment	ST-SST	\$
25 Burnt Hills Road 70 Holleford Road	1.2km East of Battersea Road Road 38	1.4km East of Battersea Road 0.15km East of Road 38	Surface Treated Hot Mix Asphalt	200 150	2024	67.66 83.2	28.8	8 Minor Rehabilitation Treatment 4.6 Routine Maintenance	ST-SST HMA-Crack Seal	\$
10 Burnt Hills Road	Battersea Road	1.2km East of Battersea Road	Surface Treated	1200	2024	63.01	28.8	9.6 Minor Rehabilitation Treatment	ST-SST	\$
20 Latimer Road 70 Burnt Hills Road	Holmes Road 0.61km West of Carrying Place Road	Davidson Road 0.49km East of Rideau Road	Surface Treated Surface Treated	1400 1700	2024	49.57 63.01	28.8	14.5 Major Rehabilitation Treatment 9.6 Minor Rehabilitation Treatment	ST-FDR & DST ST-SST	\$ 1 \$ \$
30 Murton Road	1.35km East of Road 38	Murvale Road	Surface Treated	900	2024	49.57	28.8	14.5 Major Rehabilitation Treatment	ST-FDR & DST	\$
45 Spooner Road	0.45km West of Perth Road 10	Perth Road 10	Surface Treated	450	2024	46.88	29.6	16.3 Major Rehabilitation Treatment	ST-FDR & DST	
55 Ellerbeck Road	Bradford Road	Petworth Road	Surface Treated	1500	2024	49.57	11.7	5.9 Major Rehabilitation Treatment	ST-FDR & DST	\$
15 Station Street	Walker Street	Bank Street	Surface Treated	100	2024	46.88	14.2	7.8 Major Rehabilitation Treatment	ST-FDR & DST	\$
65 Main Street 85 Collins Drive	Bellrock Road Autumn Ridge Drive	Bellrock Mill Street West End of Road	Hot Mix Asphalt Surface Treated	450 150	2024 2024	77.03 58.43	21.7 9.6	4.1 Routine Maintenance 3.7 Minor Rehabilitation Treatment	HMA-Crack Seal ST-SST	\$
30 Perth Road 10	Clear Lake Road West End of Road	McComish Lane	Hot Mix Asphalt	2100 800	2024	88.37 49.57	71	6.8 Routine Maintenance	HMA-Crack Seal	\$
15 Fellows Road 70 Lake Road	0.60km West of Lower Round Lake Road	Murvale Road Lower Round Lake Road	Surface Treated Surface Treated	600	2024	67.66	9.6 7.5	4.8 Major Rehabilitation Treatment 2 Minor Rehabilitation Treatment	ST-FDR & DST ST-SST	\$
DS Holmes Road	Silverwood Drive	Davidson Road	Surface Treated	900	2024	63.01	31.9	10.7 Minor Rehabilitation Treatment	ST-SST	\$
DO Point Road	Wheatley Street	East End of Road	Hot Mix Asphalt	250	2024	75.7	21.7	4.3 Routine Maintenance	HMA-Crack Seal	\$
90 Wilmer Road	Ritchie Road	Norway Road	Surface Treated	1750	2024	63.01	25.6	8.6 Minor Rehabilitation Treatment	ST-SST	\$
40 Spooner Road	West End of Road	0.45km West of Perth Road 10	Surface Treated	250	2024	46.88	29.6	16.3 Major Rehabilitation Treatment	ST-FDR & DST	\$
05 Crow Lake Road	0.45km West of Badour Road	0.10km East of Badour Road	Surface Treated	550	2024	49.57	28.8	14.5 Major Rehabilitation Treatment 7.1 Minor Rehabilitation Treatment	ST-FDR & DST	\$
75 Wilmer Road	McFadden Road	Ritchie Road	Surface Treated	800	2024	67.66	25.6		ST-SST	\$
70 Piccadilly Road	Road 38 Murvale Road	Arena Boundary Road	Hot Mix Asphalt Surface Treated	150 2000	2024 2024 2024	83.45 77.08	29 28.8	3.9 Routine Maintenance 5.4 Routine Maintenance	HMA-Crack Seal ST-Slurry	\$ \$
75 Campbell Road 40 Salmon Lake Road	Bedford Road	Stage Coach Road North End of Road	Surface Treated	2100	2024	45.32	17.5	10.1 Major Rehabilitation Treatment	ST-FDR & DST	\$ 1
05 Latimer Road	Davidson Road	Holmes Road	Surface Treated	2300	2024	61.99	39.4	13.7 Minor Rehabilitation Treatment	ST-SST	\$
95 Round Lake Road	4.10km East of Latimer Road	Battersea Road	Surface Treated	2200	2024	33.52	28.8	21.8 Major Rehabilitation Treatment	ST-FDR & DST	\$ 1
35 Arena Boundary Road	Second Lake Road	Snider Road	Surface Treated	800	2024	72.36	22.5	5.1 Minor Rehabilitation Treatment	ST-SST	\$
50 Washburn Road	1.00km East of Factory Road	East End of Road	Surface Treated	3150	2024	60.46	29.6	10.9 Minor Rehabilitation Treatment	ST-SST	\$
00 Abernathy Road	Ida Hill Road	0.8km East of Ida Hill Road	Surface Treated	800	2024	67.66	22.5	6.2 Minor Rehabilitation Treatment	ST-SST	\$ \$
15 Murton Road	Road 38	1.35km East of Road 38	Surface Treated	1850	2024	45.32	28.8	16.6 Major Rehabilitation Treatment	ST-FDR & DST	
66 Milburn Road	Battersea Road	Ida Hill Road	Surface Treated	850	2024	63.01	31.9	10.7 Minor Rehabilitation Treatment	ST-SST	\$
30 Princess Road 20 Buck Bay Road	West End of Road 0.3km North of Westport Road	0.15km West of Battersea Road White Lake Road	Surface Treated Surface Treated	1650 1700	2024	65.23 77.08	21.5	6.6 Minor Rehabilitation Treatment 5.4 Routine Maintenance	ST-SST ST-Slurry	\$
	1.70km East of Camden Portland Boundary Road	2.70km East of Camden Portland Boundary Road Sills Bay Road	Surface Treated Surface Treated	1000 800	2024 2024	49.57 67.66	28.8 22.5	14.5 Major Rehabilitation Treatment 6.2 Minor Rehabilitation Treatment	ST-FDR & DST ST-SST	\$ \$
10 Colebrook Road	Bedford Road	Sins buy nodu				61.99	45.6		ST-SST	\$
1:10 Colebrook Road 1:55 Freeman Road 1:85 Stage Coach Road	Railton Road	Campbell Road	Surface Treated Surface Treated	2200 1600	2024 2024			15.9 Minor Rehabilitation Treatment 13.7 Major Rehabilitation Treatment		
10 Colebrook Road 55 Freeman Road 85 Stage Coach Road			Surface Treated Surface Treated Surface Treated Surface Treated	2200 1600 1850 2300	2024 2024 2024 2024	45.32 63.01 41.22	23.8 25.6 22.5	13.7 Major Rehabilitation Treatment 8.6 Minor Rehabilitation Treatment 14.5 Major Rehabilitation Treatment	ST-FDR & DST ST-SST ST-FDR & DST	\$ 1 \$ \$ 1

ID Name 755 Oak Bluffs Road	Start Position South End of Road	End Position Alf Patterson Road	Surface Type Hot Mix Asphalt	Length Interv (m) Year	vention 2024	Condition Cr 76.15	iticality Risl	Treatment Type 4.7 Routine Maintenance	Applied Treatment HMA-Crack Seal	Budg Cost \$
240 Autumn Ridge Drive 930 Long Swamp Road	Middle Woodland Drive German Road	South End of Road 2.05km South of Bellrock Road	Surface Treated Surface Treated	300 2100	2024 2024 2024	67.66 33.52	9.6 11.7	Minor Rehabilitation Treatment Major Rehabilitation Treatment	ST-SST ST-FDR & DST	\$ \$ \$ 18
590 Latimer Road LSO Bellrock Road	Dover Road Cross Road	Davidson Road Road 38	Surface Treated Hot Mix Asphalt	950 1300	2024	61.99 88.37	45.6 71	15.9 Minor Rehabilitation Treatment 6.8 Routine Maintenance	ST-SST HMA-Crack Seal	\$ 2
360 Keeley Road 135 Bellrock Mill Street	Sydenham Road Bellrock Road	0.30km East of Sydenham Road First Lake Road	Hot Mix Asphalt Hot Mix Asphalt	300 250	2024 2024 2024	87.78 78.41	45.8 21.7	4.6 Routine Maintenance 3.8 Routine Maintenance	HMA-Crack Seal HMA-Crack Seal	\$ \$
250 Forest Hill Point	Valleyview Drive	South End of Road	Surface Treated	400	2024	67.66	9.6	2.6 Minor Rehabilitation Treatment	ST-SST	\$:
195 Holmes Road 270 Trousdale Road	Davidson Road Hinchinbrooke Road	Moreland Dixon Road Holleford Road	Surface Treated Surface Treated	600 1700	2024 2024	63.01 46.88	25.6 23.3	8.6 Minor Rehabilitation Treatment 12.8 Major Rehabilitation Treatment	ST-SST ST-FDR & DST	\$ 15
155 Colebrook Road L10 Maple Hill Way	5.30km East of Camden Portland Boundary Road South End of Road	Road 38 Hitchcock Drive	Hot Mix Asphalt Surface Treated	1100 300	2024 2024	66.43 72.36	35.2 9.6	10.3 Preventative Maintenance 2.2 Minor Rehabilitation Treatment	HMA-Slurry ST-SST	\$ 2
045 Holleford Road 590 Bedford Road	Johnny Martin Road 1.00km North of Salmon Lake Road	Deer Park Lane Desert Lake Road	Surface Treated Surface Treated	1600 3600	2024 2024	41.22 38.61	28.8 50.8	18.5 Major Rehabilitation Treatment 35 Major Rehabilitation Treatment	ST-FDR & DST ST-FDR & DST	\$ 16 \$ 33
380 Middle Woodlands Drive 265 Forest Road	Autumn Ridge Drive Murvale Road	South End of Road Stage Coach Road	Surface Treated Surface Treated	500 1900	2024 2024	58.43 45.32	9.6 20.6	3.7 Minor Rehabilitation Treatment 11.9 Major Rehabilitation Treatment	ST-SST ST-FDR & DST	\$ 16
770 Old Boy Road 712 Wilmer Road	Perth Road 10 Perth Road 10	Holmes Road Perth Road Crescent	Surface Treated Hot Mix Asphalt	1600 50	2024 2024	63.01 89.93	28.8 29.8	9.6 Minor Rehabilitation Treatment 2.5 Routine Maintenance	ST-SST HMA-Crack Seal	\$ 4 \$
340 Burnt Hills Road 330 Lakeside Road	1.4km East of Battersea Road West End of Road	1.8km East of Battersea Road Duff Road	Surface Treated Surface Treated	400 300	2024 2024	77.08 67.66	28.8 20.4	5.4 Routine Maintenance 5.7 Minor Rehabilitation Treatment	ST-Slurry ST-SST	\$ \$
10 Wilmer Road 55 Verona Sand Road	0.05km West of Perth Road 10 West End of Road	Perth Road 10 Cross Road	Hot Mix Asphalt Surface Treated	50 2200	2024 2024	87.39 45.32	29.8 20.4	3.1 Routine Maintenance 11.7 Major Rehabilitation Treatment	HMA-Crack Seal ST-FDR & DST	\$ \$ 16
35 Railton Road 95 Milburn Road	Stage Coach Road Ida Hill Road	0.55km East of Stage Coach Road 2.00km West of Ida Hill Road	Surface Treated Surface Treated	550 2000	2024	83.21 77.08	42.5 28.8	5.9 Routine Maintenance 5.4 Routine Maintenance	ST-Slurry ST-Slurry	\$ 1
75 McGarvey Road 95 Davidson Road	Battersea Road Latimer Road	0.15km North of Battersea Road Holmes Road	Surface Treated Surface Treated	150 1000	2024	49.57 63.01	25.6 28.8	12.9 Major Rehabilitation Treatment 9.6 Minor Rehabilitation Treatment	ST-FDR & DST ST-SST	\$ 1
60 Ritchie Road	Wilmer Road	Perth Road 10	Surface Treated	1900	2025	60.46	23.3	8.6 Minor Rehabilitation Treatment	ST-SST	\$ 5
20 Orser Road 75 Church Road (Bellrock)	Stage Coach Road Bellrock Road	1.20km East of Stage Coach Road Mary Moore Road	Surface Treated Surface Treated	1200 1500	2025 2025	63.01 63.01	28.8 22.5	9.6 Minor Rehabilitation Treatment 7.5 Minor Rehabilitation Treatment	ST-SST ST-SST	\$:
D5 Loughborough Portland Road BO Round Lake Road	3.50km East of Latimer Road	Vanluven Road 4.10km East of Latimer Road	Surface Treated Surface Treated	700 600	2025 2025	47.59 67.66	42.5 28.8	22.9 Major Rehabilitation Treatment 8 Minor Rehabilitation Treatment	ST-FDR & DST ST-SST	\$ (
20 McMahon Drive 40 Freeman Road	Verona Sand Road Gould Lake Road	Bank Street Bedford Road	Hot Mix Asphalt Surface Treated	250 1950	2025 2025	79.39 45.32	20.8 22.5	3.5 Routine Maintenance 13 Major Rehabilitation Treatment	HMA-Crack Seal ST-FDR & DST	\$ \$ 1
15 Murvale Road 80 McConnell Road	Murton Road South End of Road	Scanlan Road Clark Road	Surface Treated Surface Treated	1550 1600	2025 2025	77.08 63.01	28.8 20.6	5.4 Routine Maintenance 6.9 Minor Rehabilitation Treatment	ST-Slurry ST-SST	\$
25 Notre Dame Street D5 Devil Lake Road	Church Street (Harrowsmith) Centreville Road	0.35km South of Centennial Park Road Westport Road	Hot Mix Asphalt Surface Treated	350 1650	2025 2025	79.87 49.57	21.7 13.8	3.6 Routine Maintenance 6.9 Major Rehabilitation Treatment	HMA-Crack Seal ST-FDR & DST	\$ \$ 1
55 Ida Hill Road 25 Orser Road	Sunbury Road 1.20km East of Stage Coach Road	Milburn Road Sydenham Road	Surface Treated Hot Mix Asphalt	1900 100	2025 2025	63.01 83.45	25.6 32.1	8.6 Minor Rehabilitation Treatment 4.4 Routine Maintenance	ST-SST HMA-Crack Seal	\$.
.5 Rideau Road	Burnt Hills Road	0.75km North of Burnt Hills Road	Surface Treated	950	2025	63.01	22.5	7.5 Minor Rehabilitation Treatment	ST-SST	\$
50 Wilton Road 18 15 McConnell Road	0.37km West of Road 38 Clark Road	0.12km West of Road 38 Yarker Road 4	Hot Mix Asphalt Surface Treated	250 1450	2025 2025	78.32 63.01	87.5 20.6	15.8 Routine Maintenance 6.9 Minor Rehabilitation Treatment	HMA-Crack Seal ST-SST	\$
O Bellrock Road O Leland Road	Bellrock Mill Street Perth Road 10	Long Swamp Road 0.30km East of Perth Road 10	Hot Mix Asphalt Surface Treated	2100 300	2025 2025	76.48 72.36	71 22.5	13.9 Routine Maintenance 5.1 Minor Rehabilitation Treatment	HMA-Crack Seal ST-SST	\$
.5 Portland Avenue 'O Bradford Road	Sydenham Church Street Camden Portland Boundary Road	George Street 2.00km East of Camden Portland Boundary Road	Hot Mix Asphalt Surface Treated	700 500	2025 2025	76.15 67.66	20.8 22.5	4.1 Routine Maintenance 6.2 Minor Rehabilitation Treatment	HMA-Crack Seal ST-SST	\$ \$
95 Switzer Road .0 Davidson Road	Portland Avenue Holmes Road	North End of Road Mowoods Lane	Surface Treated Surface Treated	200 1500	2025 2025	67.66 63.01	13.8 22.5	3.8 Minor Rehabilitation Treatment 7.5 Minor Rehabilitation Treatment	ST-SST ST-SST	\$ \$
5 Graham Road 5 Pine Ridge Road	Park Street Road 38	Road 38 East End of Road	Surface Treated Hot Mix Asphalt	200 450	2025 2025	63.01 77.03	17.5 21.7	5.9 Minor Rehabilitation Treatment 4.1 Routine Maintenance	ST-SST HMA-Crack Seal	\$
5 Canoe Lake Road	Holsgrove Lane	James Wilson Road	Surface Treated	2300	2025	63.01	25.6	8.6 Minor Rehabilitation Treatment	ST-SST	\$
0 Murvale Road 5 Perth Road Crescent	Scanlan Road Perth Road 10	Amey Road Perth Road 10	Surface Treated Hot Mix Asphalt	1400 600	2025	77.08 83.2	28.8 26.7	5.4 Routine Maintenance 3.7 Routine Maintenance	ST-Slurry HMA-Crack Seal	\$ \$
7 Milburn Road 0 Stage Coach Road	2.9km East of Battersea Road Campbell Road	0.45km East of Ormsbee Road Rutledge Road	Surface Treated Hot Mix Asphalt	1450 650	2025 2025	77.08 86.05	28.8 49.8	5.4 Routine Maintenance 5.7 Routine Maintenance	ST-Slurry HMA-Crack Seal	\$
0 Desert Lake Road 0 Perth Road 10	Bauder Drive McComish Lane	Deyos Road 0.85km North of McComish Lane	Surface Treated Hot Mix Asphalt	2200 850	2025 2025	70.1 76.48	49 71	12.2 Minor Rehabilitation Treatment 13.9 Routine Maintenance	ST-SST HMA-Crack Seal	\$ \$
5 Wilmer Road 0 Harrowsmith Road	Norway Road Road 38	0.05km West of Perth Road 10 0.45km East of Road 38	Surface Treated Hot Mix Asphalt	700 450	2025 2025	67.66 71.5	25.6 87.5	7.1 Minor Rehabilitation Treatment 20.7 Preventative Maintenance	ST-SST HMA-EnhSurf	\$
New Morin Road Round Lake Road	Vanluven Road Latimer Road	Holleford Road 1.20km East of Latimer Road	Surface Treated Surface Treated	1700 1200	2025 2025	49.57 63.01	28.8 25.6	14.5 Major Rehabilitation Treatment 8.6 Minor Rehabilitation Treatment	ST-FDR & DST ST-SST	\$ 1 \$
5 North Shore Road	Hewlett Packard Road	Convery Lane	Surface Treated	4000	2025	29.94	22.5	17.6 Major Rehabilitation Treatment	ST-FDR & DST HMA-Crack Seal	\$ 3
5 Fox Ridge Trail 5 Westport Road	West End of Road 0.20km East of Burridge Road	East End of Road 1.10km East of Lee Road	Hot Mix Asphalt Surface Treated	600 2500	2025 2025	79.39 42.66	20.8 54	3.5 Routine Maintenance 33.5 Major Rehabilitation Treatment	ST-FDR & DST	\$ \$ 2
5 Johns Way Road 5 William Street	Heska Crescent Rutledge Road	Heska Crescent Church Street (Harrowsmith)	Surface Treated Hot Mix Asphalt	300 200	2025 2025	63.01 85.16	9.6 26.7	3.2 Minor Rehabilitation Treatment 3.2 Routine Maintenance	ST-SST HMA-Crack Seal	\$ \$
O Heska Crescent O Rutledge Road	Holmes Road Loughborough Portland Road	Holmes Road 0.13km West of Sydenham Church Street	Surface Treated Hot Mix Asphalt	1250 1400	2025 2025	63.01 78.69	17.5 76.2	5.9 Minor Rehabilitation Treatment 13.5 Routine Maintenance	ST-SST HMA-Crack Seal	\$ \$
30 Davey Drive 75 Keeley Road	South End of Road 0.30km East of Sydenham Road	Maple Drive Park Valley Road	Hot Mix Asphalt Surface Treated	450 2200	2025 2025	81.3 45.32	20.8 28.8	3.2 Routine Maintenance 16.6 Major Rehabilitation Treatment	HMA-Crack Seal ST-FDR & DST	\$ \$ 2
5 Colebrook Road 5 Railton Road	2.70km East of Camden Portland Boundary Road Sydenham Road	3.80km East of Camden Portland Boundary Road 0.05km East of Sydenham Road	Surface Treated Hot Mix Asphalt	1100 50	2025	49.57 79.96	28.8 45.8	14.5 Major Rehabilitation Treatment 7.6 Routine Maintenance	ST-FDR & DST HMA-Crack Seal	\$ 1 \$
00 Lakefield Drive	2.00km South of Holmes Road	1.30km South of Holmes Road 0.80km East of Devil Lake Road	Surface Treated	700	2025	63.01	28.8	9.6 Minor Rehabilitation Treatment	ST-SST	\$
15 Centreville Road 25 Leland Road	0.40km East of Devil Lake Road 0.30km East of Perth Road 10	1.60km East of Perth Road 10	Surface Treated Surface Treated	400 1300	2025 2025	67.66 63.01	22.5 22.5	6.2 Minor Rehabilitation Treatment 7.5 Minor Rehabilitation Treatment	ST-SST ST-SST	\$
70 Mary Moore Road 00 Greenfield Road	Church Road (Bellrock) 0.77km East of Perth Road 10	2.07km North of Church Road (Bellrock) Duff Road	Surface Treated Surface Treated	2200 830	2025 2025	49.57 67.66	25.6 28.8	12.9 Major Rehabilitation Treatment 8 Minor Rehabilitation Treatment	ST-FDR & DST ST-SST	\$ 1 \$
35 Clark Road 25 Sydenham Road	McConnell Road Horning Road	East End of Road 2.00km North of Horning Road	Surface Treated Hot Mix Asphalt	900 2000	2025 2025	67.66 75.1	17.5 85	4.8 Minor Rehabilitation Treatment 17.6 Routine Maintenance	ST-SST HMA-Crack Seal	\$ \$
55 Mica Point Road 35 Silverwood Drive	South End of Road Holmes Road	Badour Road North End of Road	Surface Treated Surface Treated	450 950	2025 2025	67.66 67.66	9.6 28.8	2.6 Minor Rehabilitation Treatment 8 Minor Rehabilitation Treatment	ST-SST ST-SST	\$ \$
35 Washburn Road 35 Mount Chesney Road	Factory Road Frontenac Road	1.00km East of Factory Road Beach Nut Road	Surface Treated Surface Treated	1000 1600	2025 2025	63.01 63.01	28.8 22.5	9.6 Minor Rehabilitation Treatment 7.5 Minor Rehabilitation Treatment	ST-SST ST-SST	\$
10 Milburn Road 80 Hinchinbrooke Road	1.80km South of Wellington Street 0.29km North of Trousdale Road	Wellington Street 0.99km North of Trousdale Road	Surface Treated Surface Treated	1800 700	2025 2025	77.08 67.66	22.5 20.6	4.2 Routine Maintenance 5.7 Minor Rehabilitation Treatment	ST-Slurry ST-SST	\$ \$ \$
95 Kingston Road	Road 38	Harrowsmith Road	Hot Mix Asphalt	300	2025	75.7	27.9	5.6 Routine Maintenance	HMA-Crack Seal	\$
30 Norway Road 15 George Street	Draper Lake Road Sydenham Mill Street	Charlie Green Road Wheatley Street	Surface Treated Hot Mix Asphalt	100 150	2025 2025	67.66 78.69	25.6 76.9	7.1 Minor Rehabilitation Treatment 13.6 Routine Maintenance	ST-SST HMA-Crack Seal	\$ \$
50 Battersea Road 35 Greenfield Road	Sunbury Road Perth Road 10	Larry York Road 0.77km East of Perth Road 10	Hot Mix Asphalt Surface Treated	5200 770	2025 2025	76.48 67.66	74.2 28.8	14.5 Routine Maintenance 8 Minor Rehabilitation Treatment	HMA-Crack Seal ST-SST	\$ \$
iO Perth Road 10 IO Cliffside Drive	9.60km North of Perth Road Crescent Railton Road	Roushorn Road North End of Road	Hot Mix Asphalt Surface Treated	1200 800	2025 2025	76.48 67.66	71 17.5	13.9 Routine Maintenance 4.8 Minor Rehabilitation Treatment	HMA-Crack Seal ST-SST	\$ \$
5 Princess Road 5 Canoe Lake Road	0.15km West of Battersea Road Desert Lake Road	Battersea Road 0.8km North of Desert Lake Road	Hot Mix Asphalt Surface Treated	150 850	2025 2025	79.39 63.01	24 25.6	4.1 Routine Maintenance 8.6 Minor Rehabilitation Treatment	HMA-Crack Seal ST-SST	\$ \$
5 Petworth Road 5 Amey Road	Garrison Court West End of Road	River Road Murvale Road	Surface Treated Surface Treated	1250 950	2025 2025	77.08 67.66	28.8 22.5	5.4 Routine Maintenance 6.2 Minor Rehabilitation Treatment	ST-Slurry ST-SST	\$ \$
iO First Lake Road	0.70km North of Bellrock Mill Street	1.70km North of Bellrock Mill Street	Surface Treated	1000	2025 2025	63.01 75.1	22.5 74.2	7.5 Minor Rehabilitation Treatment	ST-SST HMA-Crack Seal	\$ \$
05 Rutledge Road 00 Arena Boundary Road	Storm Haven Lane Snider Road	2.20km East of Sydenham Road Davey Road	Hot Mix Asphalt Surface Treated	2750 2150	2025	63.01	22.5	15.3 Routine Maintenance 7.5 Minor Rehabilitation Treatment	ST-SST	\$
0 Bauder Road 5 Perth Road 10	Desert Lake Road Roushorn Road	East End of Road Clear Lake Road	Surface Treated Hot Mix Asphalt	1200 500	2025 2025	67.66 76.48	22.5 71	6.2 Minor Rehabilitation Treatment 13.9 Routine Maintenance	ST-SST HMA-Crack Seal	\$ \$
0 Notre Dame Street 5 German Road	Colebrook Road Long Swamp Road	Church Street (Harrowsmith) 0.20km South of Long Swamp Road	Hot Mix Asphalt Surface Treated	350 200	2025 2025	83.2 77.08	27.9 25.6	3.9 Routine Maintenance 4.8 Routine Maintenance	HMA-Crack Seal ST-Slurry	\$ \$
5 Sydenham Road 0 George Street	1.45km North of Keeley Road Wheatley Street	Rutledge Road Portland Avenue	Hot Mix Asphalt Hot Mix Asphalt	350 200	2025 2025	72.04 75.1	82.9 76.9	19.3 Preventative Maintenance 15.9 Routine Maintenance	HMA-EnhSurf HMA-Crack Seal	\$ \$
O Greenfield Road O White Lake Road	0.70km West of Perth Road 10 Buck Bay Road	Perth Road 10 1.70km East of Buck Bay Road	Surface Treated Surface Treated	700 1700	2025 2025	58.43 63.01	22.5 22.5	8.8 Minor Rehabilitation Treatment 7.5 Minor Rehabilitation Treatment	ST-SST ST-SST	\$
O Daley Road O Rockwood Place	0.60km North of Railton Road Collins Drive	North End of Road Moreland Dixon Road	Surface Treated Surface Treated	500 200	2025 2025	77.08 67.66	25.6 17.5	4.8 Routine Maintenance 4.8 Minor Rehabilitation Treatment	ST-Slurry ST-SST	\$
O Country Woods Drive O Maria Street	Campbell Road Notre Dame Street	South End of Road Road 38	Surface Treated	700 100	2025 2025 2025	67.66 83.2	20.4 21.7	5.7 Minor Rehabilitation Treatment 3 Routine Maintenance	ST-SST HMA-Crack Seal	\$ \$
5 Wellington Street	Milburn Road	East End of Road	Hot Mix Asphalt Surface Treated	1700	2025	63.01	22.5	7.5 Minor Rehabilitation Treatment	ST-SST	\$
5 Short Street 5 Norway Road	Bank Street Charlie Green Road	North End of Road McFadden Road	Surface Treated Surface Treated	50 350	2025 2025	77.08 67.66	17.5 25.6	3.3 Routine Maintenance 7.1 Minor Rehabilitation Treatment	ST-Slurry ST-SST	\$ \$
5 Battersea Road 5 Holmes Road	Moreland Dixon Road Latimer Road	Sunbury Road Old Boy Road	Hot Mix Asphalt Surface Treated	500 400	2025 2025	78.32 72.36	87.5 25.6	15.8 Routine Maintenance 5.9 Minor Rehabilitation Treatment	HMA-Crack Seal ST-SST	\$ \$
O Arena Boundary Road 5 Bradford Road	2.15km East of Davey Road 2.00km East of Camden Portland Boundary Road	Piccadilly Road Wolfe Swamp Road	Hot Mix Asphalt Surface Treated	450 2500	2025 2025	81.3 61.99	25.8 39.4	4 Routine Maintenance 13.7 Minor Rehabilitation Treatment	HMA-Crack Seal ST-SST	\$ \$
5 Loughborough Drive Road 5 Wolfe Lake Road	South End of Road Westport Road	Sydenham Road North End of Road	Surface Treated Surface Treated	500 2200	2025 2025	49.57 63.01	13.8 25.6	6.9 Major Rehabilitation Treatment 8.6 Minor Rehabilitation Treatment	ST-FDR & DST ST-SST	\$
0 Canoe Lake Road 5 Holmes Road	Desert Lake Road Perth Road 10	Holsgrove Lane Lakefield Drive	Surface Treated Surface Treated	2000 1400	2025 2025	63.01 63.01	25.6 28.8	8.6 Minor Rehabilitation Treatment 9.6 Minor Rehabilitation Treatment	ST-SST ST-SST	\$ \$
5 Bradshaw Road	Steele Road	East End of Road 0.40km North of Spooner Road	Surface Treated	1900 1900 400	2025	63.01 79.39	20.4	6.8 Minor Rehabilitation Treatment	ST-SST	\$ \$ \$
5 Fawn Brook Drive 5 Norway Road	Spooner Road Draper Lake Road	Norway Road	Hot Mix Asphalt Surface Treated	150	2025	67.66	20.8 7.5	Routine Maintenance Minor Rehabilitation Treatment Minor Rehabilitation Treatment	HMA-Crack Seal ST-SST	\$
5 German Road 0 Sydenham Church Street	1.65km North of Petworth Road William Street	Long Swamp Road Portland Avenue	Surface Treated Hot Mix Asphalt	1500 400	2025	63.01 81.3	22.5	7.5 Minor Rehabilitation Treatment 3.7 Routine Maintenance	ST-SST HMA-Crack Seal	\$
0 Holleford Road 5 Lakefield Drive	New Morin Road South End of Road	Johnny Martin Road Holmes Road	Surface Treated Surface Treated	2900 600	2025 2025	33.52 67.66	28.8 28.8	21.8 Major Rehabilitation Treatment 8 Minor Rehabilitation Treatment	ST-FDR & DST ST-SST	\$ 3 \$
0 Amelia Street 0 York Road	Brewery Street South End of Road	William Street Bellrock Road	Hot Mix Asphalt Surface Treated	200 1300	2025 2025	83.2 49.57	21.7 20.4	3 Routine Maintenance 10.3 Major Rehabilitation Treatment	HMA-Crack Seal ST-FDR & DST	\$ \$ 1
Round Lake Road Colebrook Road	Moreland Dixon Road Camden Portland Boundary Road	Latimer Road 1.70km East of Camden Portland Boundary Road	Surface Treated Surface Treated	800 1700	2025 2025	63.01 49.57	20.6 28.8	6.9 Minor Rehabilitation Treatment 14.5 Major Rehabilitation Treatment	ST-SST ST-FDR & DST	\$ \$ 1
O Bedford Road O Badour Road	Portland Avenue South End of Road	Alton Road Crow Lake Road	Hot Mix Asphalt Surface Treated	1000 1000 2200	2025 2025	75.1 63.01	76.9 22.5	15.9 Routine Maintenance 7.5 Minor Rehabilitation Treatment	HMA-Crack Seal ST-SST	\$
5 Vanluven Road	Holleford Road	Loughborough Portland Road	Surface Treated	2400	2025	41.22	28.8	18.5 Major Rehabilitation Treatment	ST-FDR & DST	\$ 2
70 Mount Chesney Road	Old Boy Road Battersea Road	Perth Road 10 Frontenac Road	Surface Treated Surface Treated	1200 400	2025	63.01 67.66	25.6 22.5	8.6 Minor Rehabilitation Treatment 6.2 Minor Rehabilitation Treatment	ST-SST ST-SST	\$
00 Verona Sand Road 80 Sydenham William Street	McMahon Drive Rutledge Road	Road 38 Sydenham Mill Street	Hot Mix Asphalt Hot Mix Asphalt	250 500	2025 2025	77.03 79.93	32.9 44.8	6.2 Routine Maintenance 7.4 Routine Maintenance	HMA-Crack Seal HMA-Crack Seal	\$ \$
O Carrying Place Road Daley Road	1.0km South of Burnt Hills Road Railton Road	Burnt Hills Road 0.60km North of Railton Road	Surface Treated Surface Treated	1050 600	2025 2025	77.08 77.08	22.5 25.6	4.2 Routine Maintenance 4.8 Routine Maintenance	ST-Slurry ST-Slurry	\$ \$
00 Fairgrounds Road 00 Sarah Street	Perth Road 10 Water Street	Latimer Road Battersea Road	Surface Treated Hot Mix Asphalt	300 200	2025 2025	49.57 79.39	17.5 20.8	8.8 Major Rehabilitation Treatment 3.5 Routine Maintenance	ST-FDR & DST HMA-Crack Seal	\$
0 Park Street	Centennial Park Road	Graham Road	Surface Treated	200	2025	67.66	17.5	4.8 Minor Rehabilitation Treatment	ST-SST	\$
30 Rideau Road 70 Mallen Road	0.75km North of Burnt Hills Road Craig Road	North End of Road 0.10km North of Craig Road	Surface Treated Surface Treated	100 100	2025	67.66 49.57	22.5 7.5	6.2 Minor Rehabilitation Treatment 3.8 Major Rehabilitation Treatment	ST-SST ST-FDR & DST	\$
95 Wellington Street 30 Road 38	Battersea Road 0.80km North of Snider Road	United Street Piccadilly Road	Hot Mix Asphalt Hot Mix Asphalt	250 750	2025 2025	85.16 72.04	29.8 82.9	3.6 Routine Maintenance 19.3 Preventative Maintenance	HMA-Crack Seal HMA-EnhSurf	\$ \$
55 Mount Chesney Road	West End of Road Perth Road 10	Battersea Road East End of Road	Surface Treated Surface Treated	1000 550	2025 2026	63.01 63.01	17.5 22.5	5.9 Minor Rehabilitation Treatment 7.5 Minor Rehabilitation Treatment	ST-SST ST-SST	\$
55 Spooner Road	·			1700	2026	63.01	20.4	6.8 Minor Rehabilitation Treatment	ST-SST	\$
55 Spooner Road 20 Sills Bay Road 80 Kingsmere Drive	Botting Road Railton Road	North End of Road North End of Road	Surface Treated Surface Treated	700	2026	67.66	15.4	4.3 Minor Rehabilitation Treatment	ST-SST	\$

ID Na		Start Position	End Position	Surface Type	(m) Year			Criticality Ri		Applied Treatment	Budge Cost
370 Fro	olfe Swamp Road ontenac Road	Colebrook Road Mount Chesney Road	Petworth Road Battersea Road	Surface Treated Surface Treated	2900 500	2026 2026	41.22 63.01	25.6 22.5	16.5 Major Rehabilitation Treatment 7.5 Minor Rehabilitation Treatment	ST-FDR & DST ST-SST	\$ 263 \$ 11
230 Ce	rth Road 10 ntreville Road	North Shore Crescent Devil Lake Road	Perth Road Crescent 0.40km East of Devil Lake Road	Hot Mix Asphalt Surface Treated	5300 400	2026 2026	78.69 63.01	74.2 22.5	13.1 Routine Maintenance 7.5 Minor Rehabilitation Treatment	HMA-Crack Seal ST-SST	\$ 10
870 Lev	eshburn Road veque Road	Battersea Road 0.10km North of Bellrock Mill Street	Ida Hill Road Bellrock Pero Road	Surface Treated Surface Treated	2000 1000	2026 2026	60.46 63.01	29.6 9.6	10.9 Minor Rehabilitation Treatment 3.2 Minor Rehabilitation Treatment	ST-SST ST-SST	\$ 5: \$ 2!
	lmes Road Iry Moore Road	Heska Crescent 2.07km North of Church Road (Bellrock)	Silverwood Drive 3.17km North of Church Road (Bellrock)	Surface Treated Surface Treated	600 1100	2026 2026	53.95 63.01	28.8 25.6	12.9 Minor Rehabilitation Treatment 8.6 Minor Rehabilitation Treatment	ST-SST ST-SST	\$ 15 \$ 28
	reque Road Ellington Street	Bellrock Mill Street United Street	0.10km North of Bellrock Mill Street Milburn Road	Hot Mix Asphalt Surface Treated	100 550	2026 2026	77.69 67.66	12.9 25.6	2.4 Routine Maintenance 7.1 Minor Rehabilitation Treatment	HMA-Crack Seal ST-SST	\$ \$ 14
	lrock Pepper Street noe Lake Road	Bellrock Road 1.3km North of Desert Lake Road	First Lake Road 2.8km North of Desert Lake Road	Hot Mix Asphalt Surface Treated	100 1500	2026 2026	77.69 63.01	12.9 25.6	2.4 Routine Maintenance 8.6 Minor Rehabilitation Treatment	HMA-Crack Seal ST-SST	\$ \$ 45
	alker Street urch Street (Harrowsmith)	Verona Street Notre Dame Street	Road 38 Road 38	Hot Mix Asphalt Hot Mix Asphalt	50 100	2026 2026	89.93 81.45	21.7 21.7	1.8 Routine Maintenance 3.3 Routine Maintenance	HMA-Crack Seal HMA-Crack Seal	\$
75 Ho	lmes Road und Lake Road	Heska Crescent 1.20km East of Latimer Road	Heska Crescent 2.20km East of Latimer Road	Surface Treated Surface Treated	1350 1000	2026 2026	63.01 63.01	28.8	9.6 Minor Rehabilitation Treatment 6.7 Minor Rehabilitation Treatment	ST-SST ST-SST	\$ 40
55 Ho	gan Road	West End of Road South End of Road	Wilmer Road	Surface Treated	1900 450	2026 2026	63.01 63.01	22.5 20.4	7.5 Minor Rehabilitation Treatment 6.8 Minor Rehabilitation Treatment	ST-SST ST-SST	\$ 40
25 Sal	rk Valley Road mon Drive	Lakeview Drive	Keeley Road East End of Road	Surface Treated Hot Mix Asphalt	100	2026	77.69	12.9	2.4 Routine Maintenance	HMA-Crack Seal	\$
	rlton Drive rnett Road	Road 38 South End of Road	Cemetery Road Road 38	Hot Mix Asphalt Surface Treated	450 300	2026 2026	75.7 63.01	13.8 20.4	2.7 Routine Maintenance 6.8 Minor Rehabilitation Treatment	HMA-Crack Seal ST-SST	\$ \$
	lleford Road lebrook Road	Road 38 3.80km East of Camden Portland Boundary Road	0.15km East of Road 38 5.30km East of Camden Portland Boundary Road	Hot Mix Asphalt Surface Treated	150 1500	2026 2026	79.87 63.01	32.9 31.9	5.5 Routine Maintenance 10.7 Minor Rehabilitation Treatment	HMA-Crack Seal ST-SST	\$ \$ 42
	nchinbrooke Road dford Road	0.20km North of Road 38 Busch Lane	0.29km North of Trousdale Road Salmon Lake Road	Surface Treated Surface Treated	1000 2400	2026 2026	63.01 70.1	20.6 54	6.9 Minor Rehabilitation Treatment 13.4 Minor Rehabilitation Treatment	ST-SST ST-SST	\$ 25 \$ 72
	er Road ttersea Road	West End of Road 4.50km North of Burnt Hills Road	Petworth Road East End of Road	Surface Treated Surface Treated	250 6100	2026 2026	63.01 42.66	20.4 45.8	6.8 Minor Rehabilitation Treatment 28.5 Major Rehabilitation Treatment	ST-SST ST-FDR & DST	\$ 61
15 Op	inicon Road	Post Office Gate Lane	1.70km East of Post Office Gate Lane	Surface Treated	1700	2026	63.01	20.6	6.9 Minor Rehabilitation Treatment	ST-SST ST-FDR & DST	\$ 4
5 Bo	lmes Road tting Road	Davidson Road Bedford Road	Latimer Road Sills Bay Road	Surface Treated Surface Treated	1400 750	2026 2026	49.57 63.01	28.8 25.6	14.5 Major Rehabilitation Treatment 8.6 Minor Rehabilitation Treatment	ST-SST	\$ 14 \$ 1
00 Ce	nite Lake Road metery Road	West End of Road Water Street	Buck Bay Road North End of Road	Surface Treated Hot Mix Asphalt	1100 50	2026 2026	63.01 79.39	22.5 12.9	7.5 Minor Rehabilitation Treatment 2.2 Routine Maintenance	ST-SST HMA-Crack Seal	\$ 3 \$
	ff Road rning Road	Round Lake Road West End of Road	North End of Road Sydenham Road	Surface Treated Surface Treated	2250 1550	2026 2026	45.32 63.01	17.5 17.5	10.1 Major Rehabilitation Treatment 5.9 Minor Rehabilitation Treatment	ST-FDR & DST ST-SST	\$ 20 \$ 4
	nge Street ewery Street	Road 38 William Street	East End of Road Sydenham Mill Street	Hot Mix Asphalt Hot Mix Asphalt	100 200	2026 2026	76.15 85.16	12.9 24.8	2.5 Routine Maintenance 3 Routine Maintenance	HMA-Crack Seal HMA-Crack Seal	\$ \$
0 Ra	ilton Road rth Road 10	0.55km East of Stage Coach Road Clear Lake Road	Sydenham Road McComish Lane	Surface Treated Hot Mix Asphalt	1200 2100	2026 2026	63.01 79.83	28.8 71	9.6 Minor Rehabilitation Treatment 11.9 Routine Maintenance	ST-SST HMA-Crack Seal	\$ 3 \$
75 Qu	arry Road	0.40km North of Boyce Road	1.30km North of Boyce Road	Surface Treated	900	2026	63.01	9.6	3.2 Minor Rehabilitation Treatment	ST-SST	\$ 2
	vell Road denham Cross Street	Bank Street Sydenham Mill Street	North End of Road Wheatley Street	Surface Treated Hot Mix Asphalt	900 150	2026 2026	60.46 81.45	18.3 21.7	6.7 Minor Rehabilitation Treatment 3.3 Routine Maintenance	ST-SST HMA-Crack Seal	\$ 2 \$
	arwater Road arlie Green Road	Bedford Road Little Long Lake Road	Botting Road Norway Road	Surface Treated Surface Treated	500 2200	2026 2026	63.01 63.01	17.5 20.4	5.9 Minor Rehabilitation Treatment 6.8 Minor Rehabilitation Treatment	ST-SST ST-SST	\$ 1 \$ 5
05 Ch	urch Street (Harrowsmith) eele Road	Road 38 South End of Road	East End of Road Bradshaw Road	Hot Mix Asphalt Surface Treated	200 2200	2026 2026	85.16 63.01	21.7 22.5	Routine Maintenance Signature Signature Maintenance Signature Signature	HMA-Crack Seal ST-SST	\$ 4
70 Pic	cadilly Road	Road 38	Arena Boundary Road	Hot Mix Asphalt	150	2026	79.39	29	4.9 Routine Maintenance	HMA-Crack Seal	\$
5 Lal	rona Sand Road keview Drive	0.70km East of Cross Road Salmon Drive	McMahon Drive Pine Ridge Road	Hot Mix Asphalt Hot Mix Asphalt	1250 150	2026 2026	40.87 79.39	32.1 12.9	20.9 Major Rehabilitation Treatment 2.2 Routine Maintenance	HMA-FDR & EAS & DST HMA-Crack Seal	\$ 25
	estport Road ttersea Water Street	New Road North End of Road	0.20km East of Burridge Road Battersea Road	Surface Treated Hot Mix Asphalt	3400 100	2026 2026	38.61 83.2	54 21.7	37.2 Major Rehabilitation Treatment 3 Routine Maintenance	ST-FDR & DST HMA-Crack Seal	\$ 36 \$
	er Creek Drive nitetail Court	0.4km North of Spooner Road Fawn Brook Drive	Whitetail Court North End of Road	Hot Mix Asphalt Hot Mix Asphalt	560 240	2026 2026	81.3 83.45	20.8 16.7	3.2 Routine Maintenance 2.2 Routine Maintenance	HMA-Crack Seal HMA-Crack Seal	\$ \$
5 Vie	nna Crescent tawa Street	Sumac Road Railway Street	North End of Road North End of Road	Surface Treated Hot Mix Asphalt	350 100	2026 2026	58.43 81.45	22.5 21.7	8.8 Minor Rehabilitation Treatment 3.3 Routine Maintenance	ST-SST HMA-Crack Seal	\$
0 Но	lleford Road nk Street	Vanluven Road	Trousdale Road	Surface Treated	1350	2026	63.01	22.5	7.5 Minor Rehabilitation Treatment 4.8 Minor Rehabilitation Treatment	ST-SST	\$ 3
5 Are	ena Boundary Road	Revell Road Davey Road	Revell Road 2.15km East of Davey Road	Surface Treated Surface Treated	500 2150	2026 2026	67.66 63.01	17.5 22.5	7.5 Minor Rehabilitation Treatment	ST-SST ST-SST	\$ 1
5 Da	shburn Road vidson Road	Ida Hill Road Perth Road 10	Factory Road Holmes Road	Surface Treated Surface Treated	1600 500	2026 2026	63.01 58.43	28.8 28.8	9.6 Minor Rehabilitation Treatment 11.3 Minor Rehabilitation Treatment	ST-SST ST-SST	\$ 4 \$ 1
	rth Shore Crescent odrich Street	Perth Road 10 Percy Street	Perth Road 10 Main Street	Surface Treated Hot Mix Asphalt	1100 100	2026 2026	63.01 76.15	25.6 12.9	8.6 Minor Rehabilitation Treatment 2.5 Routine Maintenance	ST-SST HMA-Crack Seal	\$ 2 \$
	dmond Road ck Bay Road	0.25km West of Holleford Road Westport Road	Holleford Road 0.3km North of Westport Road	Surface Treated Hot Mix Asphalt	250 200	2026 2026	67.66 67.92	9.6 32.1	2.6 Minor Rehabilitation Treatment 8.8 Preventative Maintenance	ST-SST HMA-Slurry	\$ \$
5 Mu	istard Road	East End of Road	Craig Road	Surface Treated	250 1600	2026 2026	63.01 63.01	9.6 22.5	3.2 Minor Rehabilitation Treatment 7.5 Minor Rehabilitation Treatment	ST-SST ST-SST	\$ \$ \$ 3
5 Ho	inn Road East lleford Road	Road 38 0.15km East of Road 38	East End of Road Vanluven Road	Surface Treated Surface Treated	1600	2026	63.01	28.8	9.6 Minor Rehabilitation Treatment	ST-SST	\$ 4
	wn Brook Drive denham Walker Road	0.40km North of Spooner Road Rock Quarry Lane	Whitetail Court Sydenham Church Street	Hot Mix Asphalt Hot Mix Asphalt	260 400	2026 2026	83.45 79.39	20.8 29	2.8 Routine Maintenance 4.9 Routine Maintenance	HMA-Crack Seal HMA-Crack Seal	\$ \$
	ttersea Cross Street estport Road	Wellington Street 2.70km West of Buck Bay Road	Battersea Road Buck Bay Road	Hot Mix Asphalt Surface Treated	100 2700	2026 2026	83.2 46.88	21.7 57.1	3 Routine Maintenance 31.5 Major Rehabilitation Treatment	HMA-Crack Seal ST-FDR & DST	\$ \$ 24
	ort Street alsh Road	Bank Street Perth Road 10	North End of Road 0.15km East of Perth Road 10	Surface Treated Hot Mix Asphalt	50 650	2026 2026	72.36 81.3	17.5 12.9	4 Minor Rehabilitation Treatment 2 Routine Maintenance	ST-SST HMA-Crack Seal	\$ \$
5 Ce	darwoods Drive	Road 38	Valleyview Drive	Surface Treated	360	2026 2026	63.01 79.83	17.5	5.9 Minor Rehabilitation Treatment	ST-SST HMA-Crack Seal	\$ 1
55 Bu	lrock Road rnt Hills Road	Cross Road 5.0km East of Battersea Road	Road 38 0.61km West of Carrying Place Road	Hot Mix Asphalt Surface Treated	1300 1000	2026	63.01	71 28.8	11.9 Routine Maintenance 9.6 Minor Rehabilitation Treatment	ST-SST	\$ 2
	nieson Road lleyview Drive	Road 38 South End of Road	1.30km East of Road 38 Cedarwoods Drive	Surface Treated Surface Treated	1300 500	2026 2026	63.01 60.46	25.6 18.3	8.6 Minor Rehabilitation Treatment 6.7 Minor Rehabilitation Treatment	ST-SST ST-SST	\$ 3 \$ 1
	mac Road denham Walker Road	Sydenham Road Loughborough Portland Road	East End of Road Rock Quarry Lane	Surface Treated Surface Treated	1150 1000	2026 2026	63.01 63.01	25.6 25.6	8.6 Minor Rehabilitation Treatment 8.6 Minor Rehabilitation Treatment	ST-SST ST-SST	\$ 3 \$ 2
60 Ke	eley Road arry Road	Sydenham Road Boyce Road	0.30km East of Sydenham Road 0.40km North of Boyce Road	Hot Mix Asphalt Surface Treated	300 400	2026 2026	82.2 63.01	45.8 9.6	6.8 Routine Maintenance 3.2 Minor Rehabilitation Treatment	HMA-Crack Seal ST-SST	\$ \$
35 Be	lrock Mill Street	Bellrock Road	First Lake Road	Hot Mix Asphalt	250	2026	75.7	21.7	4.3 Routine Maintenance	HMA-Crack Seal	\$ \$
5 Co	er Run Way lebrook Road	Fox Ridge Trail 5.30km East of Camden Portland Boundary Road	Bedford Road Road 38	Hot Mix Asphalt Hot Mix Asphalt	450 1100	2026 2026	79.39 79.39	20.8 35.2	Routine Maintenance Routine Maintenance	HMA-Crack Seal HMA-Crack Seal	\$
	nbury Road nie Road	0.60km West of Factory Road West End of Road	0.65km West of Hitchcock Drive Lower Round Lake Road	Surface Treated Surface Treated	3200 400	2026 2026	42.66 67.66	67.7 9.6	42.1 Major Rehabilitation Treatment 2.6 Minor Rehabilitation Treatment	ST-FDR & DST ST-SST	\$ 33 \$ 1
	der Road Imes Road	Arena Boundary Road Lakefield Drive	2.00km South of Arena Boundary Road Davidson Road	Surface Treated Surface Treated	2000 1500	2026 2026	63.01 63.01	25.6 31.9	8.6 Minor Rehabilitation Treatment 10.7 Minor Rehabilitation Treatment	ST-SST ST-SST	\$ 5 \$ 3
	ndford Road darwoods Drive	Wolfe Swamp Road Valleyview Drive	Ellerbeck Road 0.30km North of Valleyview Drive	Surface Treated Surface Treated	650 310	2026 2026	63.01 67.66	20.4 17.5	6.8 Minor Rehabilitation Treatment 4.8 Minor Rehabilitation Treatment	ST-SST ST-SST	\$ 1 \$
5 Lat	imer Road	Perth Road 10	Round Lake Road	Hot Mix Asphalt	450	2026	68.66 63.01	31 25.6	8.2 Preventative Maintenance	HMA-EnhSurf ST-SST	\$ 1
0 Me	rway Road eadow Ridge Road	McFadden Road Park Valley Road	Wilmer Road East End of Road	Surface Treated Surface Treated	1900 130	2026 2026	72.36	9.6	8.6 Minor Rehabilitation Treatment 2.2 Minor Rehabilitation Treatment	ST-SST	\$
	lmer Road rnt Hills Road	Perth Road 10 1.4km East of Battersea Road	Perth Road Crescent 1.8km East of Battersea Road	Hot Mix Asphalt Surface Treated	50 400	2026 2026	85.16 67.66	29.8 28.8	3.6 Routine Maintenance 8 Minor Rehabilitation Treatment	HMA-Crack Seal ST-SST	\$ \$ 1
	ndy Clark Road Imer Road	West End of Road 0.05km West of Perth Road 10	Battersea Road Perth Road 10	Surface Treated Hot Mix Asphalt	2200 50	2026 2026	63.01 83.2	22.5 29.8	7.5 Minor Rehabilitation Treatment 4.1 Routine Maintenance	ST-SST HMA-Crack Seal	\$ 5 \$
5 Wa	iter Street	Road 38	East End of Road	Hot Mix Asphalt	150 2200	2026 2026	68.66 63.01	13.8 22.5	3.6 Preventative Maintenance	HMA-EnhSurf ST-SST	\$ \$ 5
0 Su	eley Road nbury Road	Park Valley Road Brewer Lake Road	Rutledge Road 1.30km East of Brewer Lake Road	Surface Treated Surface Treated	1300	2026	46.88	67.7	7.5 Minor Rehabilitation Treatment 37.3 Major Rehabilitation Treatment	ST-FDR & DST	\$ 13
5 Lal	yos Road xefield Drive	Morey Lane 1.30km South of Holmes Road	James Wilson Road Holmes Road	Surface Treated Surface Treated	2500 1300	2027 2027	63.01 63.01	22.5 28.8	7.5 Minor Rehabilitation Treatment 9.6 Minor Rehabilitation Treatment	ST-SST ST-SST	\$ 4 \$ 2
	nchinbrooke Road rker Road 4	Moore Farm Lane Wilton Road 18	Desert Lake Road Road 38	Surface Treated Hot Mix Asphalt	4400 2050	2027 2027	77.08 45.83	17.5 71	3.3 Routine Maintenance 40.4 Major Rehabilitation Treatment	ST-Slurry HMA-FDR & EAS & Ovly	\$ 10 \$ 1,00
5 Ro	sedale Road ilton Road	Alton Road Murvale Road	Freeman Road Stage Coach Road	Surface Treated Surface Treated	1350 1800	2027	63.01 61.99	28.8 39.4	9.6 Minor Rehabilitation Treatment 13.7 Minor Rehabilitation Treatment	ST-SST ST-SST	\$ 3
0 Mc	:Mahon Drive mden Portland Boundary Ro	Verona Sand Road	Bank Street Petworth Road	Hot Mix Asphalt Surface Treated	250 2100	2027 2027 2027	76.15 77.08	20.8	4.1 Routine Maintenance 5.4 Routine Maintenance	HMA-Crack Seal ST-Slurry	\$ \$
5 No	tre Dame Street	Church Street (Harrowsmith)	0.35km South of Centennial Park Road	Hot Mix Asphalt	350	2027	77.03	21.7	4.1 Routine Maintenance	HMA-Crack Seal	\$
5 Or	pper Kettle Drive ser Road	Lakefield Drive 1.20km East of Stage Coach Road	Maple Crest Court Sydenham Road	Surface Treated Hot Mix Asphalt	400 100	2027 2027	67.66 79.39	13.3 32.1	3.7 Minor Rehabilitation Treatment 5.5 Routine Maintenance	ST-SST HMA-Crack Seal	\$ 1 \$
0 Ge	estport Road rman Road	Buck Bay Road Petworth Road	New Road 1.65km North of Petworth Road	Surface Treated Surface Treated	7700 1650	2027 2027	38.61 63.01	57.1 22.5	39.3 Major Rehabilitation Treatment7.5 Minor Rehabilitation Treatment	ST-FDR & DST ST-SST	\$ 83 \$ 4
5 Su	nbury Road yos Road	Hitchcock Drive Desert Lake Road	Brewer Lake Road Morey Lane	Surface Treated Surface Treated	1400 1100	2027 2027	46.88 63.01	67.7 22.5	37.3 Major Rehabilitation Treatment 7.5 Minor Rehabilitation Treatment	ST-FDR & DST ST-SST	\$ 15
5 Ho	lleford Road	Trousdale Road	New Morin Road	Surface Treated	1800	2027	63.01	22.5	7.5 Minor Rehabilitation Treatment	ST-SST	\$ 4
5 Pe	ters Road rth Road Crescent	Harrowsmith Road Perth Road 10	East End of Road Perth Road 10	Surface Treated Hot Mix Asphalt	300 600	2027	67.66 79.87	11.7 26.7	3.2 Minor Rehabilitation Treatment 4.4 Routine Maintenance	ST-SST HMA-Crack Seal	\$
0 Sta	rnt Hills Road ige Coach Road	1.2km East of Battersea Road Campbell Road	1.4km East of Battersea Road Rutledge Road	Surface Treated Hot Mix Asphalt	200 650	2027 2027	67.66 79.93	28.8 49.8	8 Minor Rehabilitation Treatment 8.3 Routine Maintenance	ST-SST HMA-Crack Seal	\$ \$
	rrowsmith Road KRidge Trail	Road 38 West End of Road	0.45km East of Road 38 East End of Road	Hot Mix Asphalt Hot Mix Asphalt	450 600	2027 2027	82.6 76.15	87.5 20.8	12.6 Routine Maintenance 4.1 Routine Maintenance	HMA-Crack Seal HMA-Crack Seal	\$ \$
0 Bu	rnt Hills Road Iliam Street	Battersea Road Rutledge Road	1.2km East of Battersea Road Church Street (Harrowsmith)	Surface Treated Hot Mix Asphalt	1200 200	2027	63.01 81.45	28.8 26.7	9.6 Minor Rehabilitation Treatment 4.1 Routine Maintenance	ST-SST HMA-Crack Seal	\$ 3 \$
0 Ru	tledge Road	Loughborough Portland Road	0.13km West of Sydenham Church Street	Hot Mix Asphalt	1400	2027	72.04	76.2	17.7 Preventative Maintenance 9.6 Minor Rehabilitation Treatment	HMA-EnhSurf	\$ 4
0 Da	rnt Hills Road vey Drive	0.61km West of Carrying Place Road South End of Road	0.49km East of Rideau Road Maple Drive	Surface Treated Hot Mix Asphalt	1700 450	2027	63.01 77.69	28.8	3.8 Routine Maintenance	ST-SST HMA-Crack Seal	\$ 3
5 Ra	iple Crest Road ilton Road	Lakefield Drive Sydenham Road	0.80km East of Lakefield Drive 0.05km East of Sydenham Road	Surface Treated Hot Mix Asphalt	800 50	2027 2027	58.43 76.28	15.4 45.8	6 Minor Rehabilitation Treatment 9 Routine Maintenance	ST-SST HMA-Crack Seal	\$ 2 \$
	ırzl Crescent deer Drive	Vienna Crescent Pine Ridge Road	0.05km North of Vienna Crescent North End of Road	Surface Treated Surface Treated	50 200	2027 2027	67.66 67.66	7.5 9.6	Minor Rehabilitation Treatment Minor Rehabilitation Treatment	ST-SST ST-SST	\$ \$
0 De	sert Lake Road Ilins Drive	0.15km West of High Falls Road Autumn Ridge Drive	0.15km East of High Falls Road West End of Road	Surface Treated Surface Treated	300 150	2027	80.03 63.01	52.1 9.6	8.6 Minor Rehabilitation Treatment 3.2 Minor Rehabilitation Treatment	ST-SST ST-SST	\$
.0 As	nwood Drive	Rutledge Road	North End of Road	Surface Treated	800	2027	63.01	13.3	4.4 Minor Rehabilitation Treatment	ST-SST	\$ 1
'0 Lal	wer Round Lake Road ke Road	Round Lake Road 0.60km West of Lower Round Lake Road	Ernie Road Lower Round Lake Road	Surface Treated Surface Treated	2100 600	2027	49.57 67.66	28.8 7.5	14.5 Major Rehabilitation Treatment 2 Minor Rehabilitation Treatment	ST-FDR & DST ST-SST	\$ 21
	lmes Road Imer Road	Silverwood Drive Ritchie Road	Davidson Road Norway Road	Surface Treated Surface Treated	900 1750	2027 2027	63.01 63.01	31.9 25.6	10.7 Minor Rehabilitation Treatment 8.6 Minor Rehabilitation Treatment	ST-SST ST-SST	\$ 2 \$ 3
5 Wi	lmer Road mpbell Road	McFadden Road Murvale Road	Ritchie Road Stage Coach Road	Surface Treated Surface Treated	800 2000	2027 2027	67.66 63.01	25.6 28.8	7.1 Minor Rehabilitation Treatment 9.6 Minor Rehabilitation Treatment	ST-SST ST-SST	\$ 1 \$ 5
0 Но	lleford Road	Deer Park Lane	Desert Lake Road	Surface Treated Hot Mix Asphalt	2700	2027 2027 2027	37.28 76.15	25.6 24	18.2 Major Rehabilitation Treatment 4.7 Routine Maintenance	ST-FDR & DST	\$ 29 \$
5 Lat	ncess Road imer Road	0.15km West of Battersea Road Davidson Road	Battersea Road Holmes Road	Surface Treated	150 2300	2027	61.99	39.4	13.7 Minor Rehabilitation Treatment	HMA-Crack Seal ST-SST	\$ ε
0 Wa	shburn Road ernathy Road	1.00km East of Factory Road Ida Hill Road	East End of Road 0.8km East of Ida Hill Road	Surface Treated Surface Treated	3150 800	2027 2027	60.46 67.66	29.6 22.5	10.9 Minor Rehabilitation Treatment 6.2 Minor Rehabilitation Treatment	ST-SST ST-SST	\$ 8 \$ 2
00 Ab	ttersea Water Street	North End of Road Battersea Road	Battersea Road Ida Hill Road	Hot Mix Asphalt Surface Treated	100 850	2027 2027	81.45 63.01	21.7 31.9	3.3 Preventative Maintenance 10.7 Minor Rehabilitation Treatment	HMA-EnhSurf ST-SST	\$ \$ \$ 2
15 Ba		West End of Road	0.15km West of Battersea Road	Surface Treated	1650	2027	65.23	21.5 28.8	6.6 Minor Rehabilitation Treatment	ST-SST ST-SST	\$ 4
15 Ba 56 Mi 30 Pri	ncess Road	0.2km North of Most+ D 1	White Lake Bood					/X X	9.6 Minor Rehabilitation Treatment	31-331	\$ 4
15 Ba 66 Mi 80 Pri 20 Bu 85 Sta	ck Bay Road ige Coach Road	0.3km North of Westport Road Railton Road	White Lake Road Campbell Road	Surface Treated Surface Treated	1700 2200	2027 2027	63.01 61.99	45.6	15.9 Minor Rehabilitation Treatment	ST-SST	\$ 6
15 Ba 66 Mi 80 Pri 20 Bu 35 Sta 55 Bu	ck Bay Road	•									

ID Name	Start Position	End Position East End of Road	Surface Type	Length Inter	rvention 2027	Condition 67.92	Criticality Ri		Applied Treatment	Cost \$ 12
095 Maple Drive 960 Campbell Road 140 Maria Street	Road 38 0.5km West of Stage Coach Road Notre Dame Street	Stage Coach Road Road 38	Hot Mix Asphalt Surface Treated Hot Mix Asphalt	2000 100	2027 2027 2027	67.92 63.01 79.87	24 28.8 21.7	6.6 Preventative Maintenance 9.6 Minor Rehabilitation Treatment 3.6 Routine Maintenance	HMA-Slurry ST-SST HMA-Crack Seal	\$ 12 \$ 56 \$
140 Maria Street 125 Battersea Road 240 Autumn Ridge Drive	Moreland Dixon Road Middle Woodland Drive	Sunbury Road South End of Road	Hot Mix Asphalt Surface Treated	500 300	2027 2027 2027	71.5 67.66	87.5 9.6	20.7 Preventative Maintenance 2.6 Minor Rehabilitation Treatment	HMA-EnhSurf ST-SST	\$ 18
180 Arena Boundary Road 480 Watson Road	2.15km East of Davey Road Petworth Road	Piccadilly Road Boyce Road	Hot Mix Asphalt Surface Treated	450 1400	2027 2027 2027	77.69 63.01	25.8 25.6	4.8 Routine Maintenance 8.6 Minor Rehabilitation Treatment	HMA-Crack Seal ST-SST	\$ \$ 37
590 Latimer Road	Dover Road	Davidson Road	Surface Treated	950	2027	61.99	45.6	15.9 Minor Rehabilitation Treatment	ST-SST	\$ 25
85 Deer Creek Drive	Spooner Road	0.4km North of Spooner Road	Surface Treated	400	2027	67.66	17.5	4.8 Minor Rehabilitation Treatment	ST-SST	\$ 10
05 Fawn Brook Drive	Spooner Road	0.40km North of Spooner Road	Hot Mix Asphalt	400	2027	76.15	20.8	4.1 Routine Maintenance	HMA-Crack Seal	
35 Lower Round Lake Road	Ernie Road	East End of Road	Surface Treated	1450	2027	41.22	25.6	16.5 Major Rehabilitation Treatment	ST-FDR & DST	\$ 138
20 Sydenham Church Street	William Street	Portland Avenue	Hot Mix Asphalt	400	2027	77.69	24	4.4 Routine Maintenance	HMA-Crack Seal	\$
50 Amelia Street	Brewery Street	William Street	Hot Mix Asphalt	200	2027	79.87	21.7	3.6 Routine Maintenance 2.6 Minor Rehabilitation Treatment	HMA-Crack Seal	\$
50 Forest Hill Point	Valleyview Drive	South End of Road	Surface Treated	400	2027	67.66	9.6		ST-SST	\$ 12
95 Holmes Road	Davidson Road	Moreland Dixon Road	Surface Treated	600	2027	63.01	25.6	8.6 Minor Rehabilitation Treatment	ST-SST	\$ 15
80 Middle Woodlands Drive	Autumn Ridge Drive	South End of Road	Surface Treated	500	2027	63.01	9.6	3.2 Minor Rehabilitation Treatment	ST-SST	\$ 15
55 Sunbury Road	0.65km West of Hitchcock Drive	Hitchcock Drive	Surface Treated	700	2027	46.88	67.7	37.3 Major Rehabilitation Treatment	ST-FDR & DST	\$ 7!
80 Sydenham William Street	Rutledge Road	Sydenham Mill Street	Hot Mix Asphalt	500	2027	75.56	44.8	9.1 Routine Maintenance	HMA-Crack Seal	\$
50 Gould Lake Road	Freeman Road	0.85km North of Freeman Road	Surface Treated	900	2027	63.01	25.6	8.6 Minor Rehabilitation Treatment	ST-SST	\$ 2
25 Desert Lake Road	0.15km East of High Falls Road	Bauder Drive	Surface Treated	1550	2027	70.1	49	12.2 Minor Rehabilitation Treatment	ST-SST	
70 Old Boy Road 45 Bedford Road	Perth Road 10 1.5km North of Freeman Road	Holmes Road Busch Lane	Surface Treated Surface Treated	1600 4050	2027	63.01 46.88	28.8 57.1	9.6 Minor Rehabilitation Treatment 31.5 Major Rehabilitation Treatment	ST-SST ST-FDR & DST	\$ 4
30 Sarah Street 30 Lakeside Road	Water Street West End of Road	Battersea Road Duff Road	Hot Mix Asphalt Surface Treated	200 300	2027 2027 2027	76.15 67.66	20.8	4.1 Routine Maintenance 5.7 Minor Rehabilitation Treatment	HMA-Crack Seal ST-SST	\$ \$
10 Wilmer Road	0.05km West of Perth Road 10 Bellrock Mill Street	Perth Road 10	Hot Mix Asphalt	50 700	2027	81.45 77.08	29.8 25.6	4.6 Preventative Maintenance	HMA-EnhSurf ST-Slurry	\$
15 First Lake Road 35 Railton Road	Stage Coach Road	0.70km North of Bellrock Mill Street 0.55km East of Stage Coach Road	Surface Treated Surface Treated	550	2027	67.11	42.5	4.8 Routine Maintenance 12.1 Minor Rehabilitation Treatment	ST-SST	\$ 1
95 Milburn Road	Ida Hill Road	2.00km West of Ida Hill Road	Surface Treated	2000	2027	63.01	28.8	9.6 Minor Rehabilitation Treatment	ST-SST	\$ 5
95 Davidson Road	Latimer Road	Holmes Road	Surface Treated	1000	2027	63.01	28.8	9.6 Minor Rehabilitation Treatment	ST-SST	\$ 2
95 Wellington Street	Battersea Road	United Street	Hot Mix Asphalt	250	2027	81.45	29.8	4.6 Routine Maintenance	HMA-Crack Seal	\$
30 Road 38	0.80km North of Snider Road	Piccadilly Road	Hot Mix Asphalt	750	2027	87.76	82.9	8.4 Routine Maintenance	HMA-Crack Seal	\$
50 Ritchie Road	Wilmer Road	Perth Road 10	Surface Treated	1900	2028	60.46	23.3	8.6 Minor Rehabilitation Treatment	ST-SST	\$ 5
20 Orser Road	Stage Coach Road	1.20km East of Stage Coach Road	Surface Treated	1200	2028	63.01	28.8	9.6 Minor Rehabilitation Treatment	ST-SST	\$ 3
75 Battersea Road	Larry York Road	Sarah Street	Hot Mix Asphalt	2050	2028	82.88	81.2	11.5 Routine Maintenance	HMA-Crack Seal	\$
75 Church Road (Bellrock)	Bellrock Road	Mary Moore Road	Surface Treated	1500	2028	63.01	22.5	7.5 Minor Rehabilitation Treatment	ST-SST	\$ 3
70 Verona Sand Road	Cross Road	0.70km East of Cross Road	Surface Treated	700	2028	77.08	25.6	4.8 Routine Maintenance 6.3 Routine Maintenance	ST-Slurry	\$ 1
25 Boyce Road	0.7km West of Road 38	Road 38	Hot Mix Asphalt	680	2028	76.15	32.1		HMA-Crack Seal	\$
15 Murvale Road	Murton Road	Scanlan Road	Surface Treated	1550	2028	63.01	28.8	9.6 Minor Rehabilitation Treatment	ST-SST	\$ 4
55 Bellrock Pepper Street	Bellrock Road	First Lake Road	Hot Mix Asphalt	100	2028	74.72	12.9	2.7 Preventative Maintenance	HMA-Slurry	\$
60 McConnell Road	South End of Road	Clark Road	Surface Treated	1600	2028	63.01	20.6	6.9 Minor Rehabilitation Treatment	ST-SST	\$ 2
5 Perth Road 10	3.90km North of Perth Road Crescent	4.10km North of Perth Road Crescent	Hot Mix Asphalt	200	2028	67.27	71	20.1 Preventative Maintenance 4.2 Routine Maintenance	HMA-EnhSurf	\$
0 Cross Road	Bellrock Road	Verona Sand Road	Surface Treated	550	2028	77.08	22.5		ST-Slurry	\$
60 Walker Street	Verona Street	Road 38	Hot Mix Asphalt	50	2028	85.16	21.7	Routine Maintenance Routine Maintenance	HMA-Crack Seal	\$
90 Church Street (Harrowsmi	:h) Notre Dame Street	Road 38	Hot Mix Asphalt	100	2028	78.41	21.7		HMA-Crack Seal	\$
35 Desert Lake Road	1.90km West of Bedford Road	1.70km West of Bedford Road	Surface Treated	200	2028	51.27	49	23.7 Major Rehabilitation Treatment	ST-FDR & DST	\$ 1
00 Battersea Road	0.10km North of Sarah Street	Burnt Hills Road	Hot Mix Asphalt	2300	2028	55.8	67.9	29 Preventative Maintenance	HMA-Enh2Surf	\$ 11
5 Wilton Road 18 5 Rideau Road	Yarker Road 4 Burnt Hills Road	0.65km West of Road 38 0.75km North of Burnt Hills Road	Hot Mix Asphalt Surface Treated	2700 950	2028 2028 2028	55.8 63.01	71 22.5	30.3 Preventative Maintenance 7.5 Minor Rehabilitation Treatment	HMA-Enh2Surf ST-SST	\$ 14 \$ 2
5 McConnell Road	Clark Road	Yarker Road 4	Surface Treated	1450	2028	63.01	20.6	6.9 Minor Rehabilitation Treatment	ST-SST	\$ 3
O Bradford Road	Camden Portland Boundary Road Portland Avenue	2.00km East of Camden Portland Boundary Road	Surface Treated	500	2028	67.66	22.5	6.2 Minor Rehabilitation Treatment	ST-SST	\$ 1
S Switzer Road		North End of Road	Surface Treated	200	2028	67.66	13.8	3.8 Minor Rehabilitation Treatment	ST-SST	\$
0 Davidson Road	Holmes Road	Mowoods Lane	Surface Treated	1500	2028	63.01	22.5	7.5 Minor Rehabilitation Treatment	ST-SST	\$ 4
5 Graham Road	Park Street	Road 38	Surface Treated	200	2028	63.01	17.5	5.9 Minor Rehabilitation Treatment	ST-SST	\$
O Murvale Road	Scanlan Road	Amey Road	Surface Treated	1400	2028	63.01	28.8	9.6 Minor Rehabilitation Treatment	ST-SST	\$ 4
5 Florida Road	1.30km South of Henderson Road	Henderson Road	Surface Treated	1300	2028	77.08	22.5	4.2 Routine Maintenance	ST-Slurry	\$ 3
7 Milburn Road 00 Perth Road 10	2.9km East of Battersea Road McComish Lane	0.45km East of Ormsbee Road 0.85km North of McComish Lane	Surface Treated Hot Mix Asphalt	1450 850	2028 2028 2028	63.01 69.09	28.8 71	9.6 Minor Rehabilitation Treatment 18.5 Preventative Maintenance	ST-SST HMA-EnhSurf	\$ 3
O Scanlan Road	West End of Road	0.50km West of Murvale Road	Surface Treated	950	2028	63.01	17.5	5.9 Minor Rehabilitation Treatment	ST-SST	\$ 2
70 Holleford Road 75 Craig Road	Road 38 Road 38	0.15km East of Road 38 3.75km North of Road 38	Hot Mix Asphalt Surface Treated	150 3750	2028	77.03 77.08	32.9 25.6	6.2 Routine Maintenance 4.8 Routine Maintenance	HMA-Crack Seal ST-Slurry	\$ 7
35 Round Lake Road	Latimer Road	1.20km East of Latimer Road	Surface Treated	1200	2028	63.01	25.6	8.6 Minor Rehabilitation Treatment	ST-SST	\$ 3
40 Notre Dame Street	0.35km South of Centennial Park Road	Park Street	Hot Mix Asphalt	350	2028	40.87	20.8	13.5 Major Rehabilitation Treatment	HMA-FDR & EAS & DST	\$ 7
5 Johns Way Road	Heska Crescent	Heska Crescent	Surface Treated	300	2028	63.01	9.6	3.2 Minor Rehabilitation Treatment	ST-SST	\$
B Bedford Road	1.2km North of Freeman Road	1.5km North of Freeman Road	Hot Mix Asphalt	300	2028	67.27	60.4	17.1 Preventative Maintenance	HMA-EnhSurf	\$ 1
O Heska Crescent O Desert Lake Road	Holmes Road	Holmes Road	Surface Treated	1250	2028	63.01	17.5	5.9 Minor Rehabilitation Treatment	ST-SST	\$ 3
	1.70km West of Bedford Road	Bedford Road	Surface Treated	1700	2028	46.88	45.8	25.2 Major Rehabilitation Treatment	ST-FDR & DST	\$ 18
5 Scanlan Road	0.50km West of Burvale Road 2.00km South of Holmes Road	Murvale Road	Surface Treated	500 700	2028	63.01 63.01	17.5 28.8	5.9 Minor Rehabilitation Treatment	ST-SST ST-SST	\$ 1
Lakefield Drive Centreville Road	0.40km East of Devil Lake Road	1.30km South of Holmes Road 0.80km East of Devil Lake Road	Surface Treated Surface Treated	400	2028 2028	67.66	22.5	9.6 Minor Rehabilitation Treatment 6.2 Minor Rehabilitation Treatment	ST-SST	\$ 1
0 Cemetery Road	Water Street	North End of Road	Hot Mix Asphalt	50	2028	76.15	12.9	2.5 Routine Maintenance	HMA-Crack Seal	\$
.0 Boyce Road	Watson Road	0.7km West of Road 38	Surface Treated	1780	2028	63.01	28.8	9.6 Minor Rehabilitation Treatment	ST-SST	\$ 4
0 Perth Road 10	1.40km North of Perth Road Crescent	3.90km North of Perth Road Crescent	Hot Mix Asphalt	2500	2028	62.82	71	24.1 Preventative Maintenance 3.8 Routine Maintenance	HMA-Enh2Surf	\$ 14
Brewery Street	William Street	Sydenham Mill Street	Hot Mix Asphalt	200	2028	81.45	24.8		HMA-Crack Seal	\$
35 Clark Road	McConnell Road	East End of Road	Surface Treated	900	2028	67.66	17.5	4.8 Minor Rehabilitation Treatment	ST-SST	\$ 1
55 Mica Point Road	South End of Road	Badour Road	Surface Treated	450	2028	67.66	9.6	2.6 Minor Rehabilitation Treatment	ST-SST	\$
5 Washburn Road	Factory Road	1.00km East of Factory Road	Surface Treated	1000	2028	63.01	28.8	9.6 Minor Rehabilitation Treatment	ST-SST	\$ 2
5 Sydenham Cross Street	Sydenham Mill Street	Wheatley Street	Hot Mix Asphalt	150	2028	78.41	21.7	3.8 Routine Maintenance	HMA-Crack Seal	\$
35 Mount Chesney Road	Frontenac Road	Beach Nut Road	Surface Treated	1600	2028	63.01	22.5	7.5 Minor Rehabilitation Treatment	ST-SST	\$ 4
LO Milburn Road	1.80km South of Wellington Street	Wellington Street	Surface Treated	1800	2028	63.01	22.5	7.5 Minor Rehabilitation Treatment	ST-SST	\$ 4
25 Davidson Road	Mowoods Lane	Latimer Road	Surface Treated	1300	2028	63.01	22.5	7.5 Minor Rehabilitation Treatment	ST-SST	\$ 3
10 Green Bay Road	Burns Road	Burridge Road	Surface Treated	2900	2028	37.28	22.5	16 Major Rehabilitation Treatment	ST-FDR & DST	\$ 27
30 Norway Road	Draper Lake Road	Charlie Green Road	Surface Treated	100	2028	67.66	25.6	7.1 Minor Rehabilitation Treatment	ST-SST	\$
OS Church Street (Harrowsmi Piccadilly Road	:h) Road 38	East End of Road	Hot Mix Asphalt	200	2028	81.45	21.7	3.3 Routine Maintenance	HMA-Crack Seal	\$
	Road 38	Arena Boundary Road	Hot Mix Asphalt	150	2028	76.15	29	5.7 Routine Maintenance	HMA-Crack Seal	\$
05 Canoe Lake Road	Desert Lake Road	0.8km North of Desert Lake Road	Surface Treated	850	2028	63.01	25.6	8.6 Minor Rehabilitation Treatment	ST-SST	\$ 2
15 Lakeview Drive	Salmon Drive	Pine Ridge Road	Hot Mix Asphalt	150	2028	76.15	12.9	2.5 Routine Maintenance	HMA-Crack Seal	
15 Garrison Court	South End of Road Battersea Road	Petworth Road	Surface Treated	450 150	2028 2028	53.95 77.08	15.4 15.4	6.9 Minor Rehabilitation Treatment 2.9 Routine Maintenance	ST-SST	\$ 1
30 Battersea Mill Street 25 Petworth Road	Garrison Court	South End of Road River Road	Surface Treated Surface Treated	1250	2028	63.01	28.8	9.6 Minor Rehabilitation Treatment	ST-Slurry ST-SST	\$ 3
35 Gorr Road	Road 38	East End of Road	Surface Treated	900	2028	77.08	20.4	3.9 Routine Maintenance 3.8 Routine Maintenance	ST-Slurry	\$ 1
38 Deer Creek Drive	0.4km North of Spooner Road	Whitetail Court	Hot Mix Asphalt	560	2028	77.69	20.8		HMA-Crack Seal	\$
15 Whitetail Court	Fawn Brook Drive	North End of Road	Hot Mix Asphalt	240	2028	79.39	16.7	Routine Maintenance Minor Rehabilitation Treatment	HMA-Crack Seal	\$
50 First Lake Road	0.70km North of Bellrock Mill Street	1.70km North of Bellrock Mill Street	Surface Treated	1000	2028	63.01	22.5		ST-SST	\$ 2
O Arena Boundary Road Ottawa Street	Snider Road	Davey Road	Surface Treated	2150	2028	63.01	22.5	7.5 Minor Rehabilitation Treatment	ST-SST	\$ 4
	Railway Street	North End of Road	Hot Mix Asphalt	100	2028	78.41	21.7	3.8 Routine Maintenance	HMA-Crack Seal	\$
5 Freeman Road	Bedford Road	Sills Bay Road	Surface Treated	800	2028	63.01	22.5	7.5 Minor Rehabilitation Treatment	ST-SST	\$ 2
75 Bedford Road	Salmon Lake Road	1.00km North of Salmon Lake Road	Surface Treated	1000	2028	46.88	50.8	28 Major Rehabilitation Treatment	ST-FDR & DST	
05 Buck Bay Road	Westport Road	0.3km North of Westport Road	Hot Mix Asphalt	200	2028	79.39	32.1	5.5 Routine Maintenance	HMA-Crack Seal	\$
0 Ormsbee Road 0 White Lake Road	Milburn Road Buck Bay Road	East End of Road 1.70km East of Buck Bay Road	Surface Treated Surface Treated	2650 1700	2028	77.08 63.01	28.8 22.5	5.4 Routine Maintenance 7.5 Minor Rehabilitation Treatment	ST-Slurry ST-SST	\$ 6
5 Greenfield Road	West End of Road	0.70km West of Perth Road 10	Surface Treated	150	2028	77.08	22.5	4.2 Routine Maintenance	ST-Slurry	\$ 1
60 Daley Road	0.60km North of Railton Road	North End of Road	Surface Treated	500	2028	63.01	25.6	8.6 Minor Rehabilitation Treatment	ST-SST	
5 Scanlan Court	Scanlan Road	North End of Road	Surface Treated	200	2028	58.43	9.6	3.7 Minor Rehabilitation Treatment	ST-SST	\$
O Rockwood Place	Collins Drive	Moreland Dixon Road	Surface Treated	200	2028	67.66	17.5	4.8 Minor Rehabilitation Treatment	ST-SST	\$
8 Fawn Brook Drive 5 Sydenham Walker Road	0.40km North of Spooner Road Rock Quarry Lane	Whitetail Court Sydenham Church Street	Hot Mix Asphalt Hot Mix Asphalt	260 400	2028 2028	79.39 76.15	20.8	3.5 Routine Maintenance 5.7 Routine Maintenance	HMA-Crack Seal HMA-Crack Seal	\$
LS Battersea Cross Street 10 Maria Street	Wellington Street Notre Dame Street	Battersea Road Road 38	Hot Mix Asphalt Hot Mix Asphalt	100 100	2028 2028 2028	79.87 78.41	21.7 21.7	3.6 Routine Maintenance 3.8 Preventative Maintenance	HMA-Crack Seal HMA-EnhSurf	\$ \$ \$
5 Wellington Street S Norway Road	Milburn Road	East End of Road	Surface Treated	1700 1700 350	2028 2028 2028	63.01	22.5 25.6	7.5 Minor Rehabilitation Treatment	ST-SST ST-SST	\$ 4
5 Hinchinbrooke Road	Charlie Green Road 0.99km North of Trousdale Road	McFadden Road Moore Farm Lane	Surface Treated Surface Treated	1400	2028	67.66 63.01	20.6	7.1 Minor Rehabilitation Treatment 6.9 Minor Rehabilitation Treatment	ST-SST	\$ 3
0 Bracken Road	Yarker Road 4	Mclean Road	Surface Treated	1550	2028	77.08	28.8	5.4 Routine Maintenance	ST-Slurry	\$ 3
5 Mclean Road	Wallace Road	Colebrook Road	Surface Treated	1350	2028	77.08	25.6	4.8 Routine Maintenance	ST-Slurry	
55 Holmes Road	Perth Road 10	Lakefield Drive	Surface Treated	1400	2028	63.01	28.8	9.6 Minor Rehabilitation Treatment	ST-SST	\$ 3
55 Bradshaw Road	Steele Road	East End of Road	Surface Treated	1900	2028	63.01	20.4	6.8 Minor Rehabilitation Treatment	ST-SST	\$ 3
60 Keeley Road 55 Norway Road	Sydenham Road Draper Lake Road	0.30km East of Sydenham Road Norway Road	Hot Mix Asphalt Surface Treated	300 150	2028 2028	78.01 67.66	45.8 7.5	8.3 Routine Maintenance 2 Minor Rehabilitation Treatment	HMA-Crack Seal ST-SST	\$
70 Desert Lake Road	1.65km North of Petworth Road 2.55km West of Bedford Road	Long Swamp Road	Surface Treated Surface Treated	1500 650	2028 2028 2028	63.01 46.88	22.5 49	7.5 Minor Rehabilitation Treatment	ST-SST ST-FDR & DST	\$ 4 \$ 7
5 Lakefield Drive	South End of Road	1.90km West of Bedford Road Holmes Road	Surface Treated	600	2028	67.66	28.8	27 Major Rehabilitation Treatment 8 Minor Rehabilitation Treatment	ST-SST	\$ 1
0 Round Lake Road	Moreland Dixon Road	Latimer Road	Surface Treated	800	2028	63.01	20.6	6.9 Minor Rehabilitation Treatment	ST-SST	\$ 2
5 Centennial Park Road	Notre Dame Street	Road 38	Hot Mix Asphalt	150	2028	49.66	20.8	10.5 Major Rehabilitation Treatment	HMA-FDR & EAS & DST	\$ 3
0 Deer Run Way	Fox Ridge Trail	Bedford Road	Hot Mix Asphalt	450	2028	76.15	20.8	4.1 Routine Maintenance 6.9 Minor Rehabilitation Treatment	HMA-Crack Seal	\$
5 Freeman Road	1.05km West of Gould Lake Road	Gould Lake Road	Surface Treated	1150	2028	63.01	20.6		ST-SST	\$ 3
55 Colebrook Road	5.30km East of Camden Portland Boundary Road	Road 38	Hot Mix Asphalt	1100	2028	76.15	35.2	6.9 Routine Maintenance	HMA-Crack Seal	\$
LO Maple Hill Way	South End of Road	Hitchcock Drive	Surface Treated	300	2028	67.66	9.6	2.6 Minor Rehabilitation Treatment	ST-SST	
O Badour Road O Mount Chesney Road	South End of Road Battersea Road	Crow Lake Road Frontenac Road	Surface Treated Surface Treated	2200 400	2028 2028	63.01 67.66	22.5 22.5	7.5 Minor Rehabilitation Treatment 6.2 Minor Rehabilitation Treatment	ST-SST ST-SST	\$ 4
O Carrying Place Road	1.0km South of Burnt Hills Road	Burnt Hills Road	Surface Treated	1050	2028	63.01	22.5	7.5 Minor Rehabilitation Treatment	ST-SST	\$ 2
5 Daley Road	Railton Road	0.60km North of Railton Road	Surface Treated	600	2028	63.01	25.6	8.6 Minor Rehabilitation Treatment	ST-SST	\$ 1,77
5 Sunbury Road	Battersea Road	0.60km West of Factory Road	Hot Mix Asphalt	3400	2028	28.59	71	56.5 Major Rehabilitation Treatment	HMA-FDR & EAS & Ovly	
'5 Wallace Road	Camden Portland Boundary Road	Mclean Road	Surface Treated	3300	2028	33.52	20.4	15.5 Major Rehabilitation Treatment	ST-FDR & DST	\$ 31
.2 Wilmer Road	Perth Road 10	Perth Road Crescent	Hot Mix Asphalt	50	2028	81.45	29.8	4.6 Routine Maintenance	HMA-Crack Seal	\$
55 Round Lake Road	2.20km East of Latimer Road	3.50km East of Latimer Road	Surface Treated	1300	2028	65.23	32.7	10.1 Minor Rehabilitation Treatment	ST-SST	\$ 3
60 Park Street	Centennial Park Road	Graham Road	Surface Treated	200	2028	67.66	17.5	4.8 Minor Rehabilitation Treatment	ST-SST	\$
05 Orser Road	West End of Road 0.75km North of Burnt Hills Road	Stage Coach Road	Surface Treated	1200 100	2028 2028 2028	77.08 67.66	28.8	5.4 Routine Maintenance	ST-Slurry	\$ 2
30 Rideau Road 55 Mount Chesney Road	West End of Road	North End of Road Battersea Road	Surface Treated Surface Treated	1000	2028	63.01	22.5 17.5	6.2 Minor Rehabilitation Treatment 5.9 Minor Rehabilitation Treatment	ST-SST ST-SST	\$ 2
55 Spooner Road	Perth Road 10	East End of Road	Surface Treated	550	2029	63.01	22.5	7.5 Minor Rehabilitation Treatment	ST-SST	\$ 1
20 Sills Bay Road	Botting Road	North End of Road	Surface Treated	1700	2029	63.01	20.4	6.8 Minor Rehabilitation Treatment	ST-SST	\$ 4
30 Kingsmere Drive	Railton Road	North End of Road	Surface Treated	700	2029	67.66	15.4	4.3 Minor Rehabilitation Treatment	ST-SST	\$ 1
70 Frontenac Road	Mount Chesney Road	Battersea Road	Surface Treated	500	2029	63.01	22.5	7.5 Minor Rehabilitation Treatment	ST-SST	\$ 1
35 Yarker Road 4 30 Centreville Road	Wilton Road 18 Devil Lake Road	Road 38 0.40km East of Devil Lake Road	Hot Mix Asphalt Surface Treated	2050 400	2029 2029	88.37 63.01	71 22.5	6.8 Routine Maintenance 7.5 Minor Rehabilitation Treatment	HMA-Crack Seal ST-SST	\$ 1
30 Camden Portland Bounda	y Roa Yarker Road 4	Colebrook Road	Surface Treated	2850	2029	45.32	28.8	16.6 Major Rehabilitation Treatment	ST-FDR & DST	\$ 25
80 Round Lake Road	3.50km East of Latimer Road	4.10km East of Latimer Road	Surface Treated	600	2029	63.01	28.8	9.6 Minor Rehabilitation Treatment	ST-SST	\$ 1
05 Washburn Road	Battersea Road	Ida Hill Road	Surface Treated	2000	2029	60.46	29.6	10.9 Minor Rehabilitation Treatment	ST-SST	
70 Leveque Road	0.10km North of Bellrock Mill Street	Bellrock Pero Road	Surface Treated	1000	2029	63.01	9.6	3.2 Minor Rehabilitation Treatment	ST-SST	\$ 2
95 Holmes Road	Heska Crescent	Silverwood Drive	Surface Treated	600	2029	58.43	28.8	11.3 Minor Rehabilitation Treatment	ST-SST	\$ 1
55 Mary Moore Road 75 Bear Creek Road	2.07km North of Church Road (Bellrock) Battersea Road	3.17km North of Church Road (Bellrock) East End of Road	Surface Treated Surface Treated	1100 2700	2029	63.01 45.32	25.6 22.5	8.6 Minor Rehabilitation Treatment 13 Major Rehabilitation Treatment	ST-SST ST-FDR & DST	\$ 3
			Surface Treated	550	2029	67.66	25.6	7.1 Minor Rehabilitation Treatment	ST-SST	\$ 1
10 Wellington Street 35 Canoe Lake Road	United Street 1.3km North of Desert Lake Road	Milburn Road 2.8km North of Desert Lake Road	Surface Treated	1500	2029	63.01	25.6	8.6 Minor Rehabilitation Treatment	ST-SST	\$ 4

Name No. Name	Start Position Heska Crescent	End Position Heska Crescent	Surface Type Surface Treated	Length Intervention (m) Year	vention 2029	Condition 63.01	Criticality Ris	k Treatment Type 9.6 Minor Rehabilitation Treatment	Applied Treatment	Budge Cost \$ 43
5550 Round Lake Road	1.20km East of Latimer Road Davidson Road	2.20km East of Latimer Road	Surface Treated	1000	2029 2029 2029	63.01 77.08	20	6.7 Minor Rehabilitation Treatment	ST-SST	\$ 27
1735 Latimer Road 1955 Hogan Road	West End of Road	1.70km West of Perth Road 10 Wilmer Road	Surface Treated Surface Treated	2900 1900	2029	63.01	25.6 22.5	4.8 Routine Maintenance 7.5 Minor Rehabilitation Treatment	ST-Slurry ST-SST	\$ 42
1965 Park Valley Road 1810 Leland Road	South End of Road Perth Road 10	Keeley Road 0.30km East of Perth Road 10	Surface Treated Surface Treated	450 300	2029 2029	63.01 67.66	20.4 22.5	6.8 Minor Rehabilitation Treatment 6.2 Minor Rehabilitation Treatment	ST-SST ST-SST	\$ 14 \$ 8
940 Hitchcock Drive 780 Burnett Road	West End of Road South End of Road	Sunbury Road Road 38	Surface Treated Surface Treated	850 300	2029 2029	37.28 63.01	25.6 20.4	18.2 Major Rehabilitation Treatment 6.8 Minor Rehabilitation Treatment	ST-FDR & DST ST-SST	\$ 82 \$ 8
060 Stone Point Road 195 Perth Road Crescent	North End of Road Perth Road 10	Hitchcock Drive Perth Road 10	Surface Treated Hot Mix Asphalt	1150 600	2029 2029	45.32 77.03	9.6 26.7	5.5 Major Rehabilitation Treatment 5.1 Routine Maintenance	ST-FDR & DST HMA-Crack Seal	\$ 129
00 Stage Coach Road	Campbell Road	Rutledge Road	Hot Mix Asphalt	650	2029	75.56	49.8	10.1 Routine Maintenance	HMA-Crack Seal	\$ 1
05 Wilmer Road 40 Colebrook Road	Norway Road 3.80km East of Camden Portland Boundary Road	0.05km West of Perth Road 10 5.30km East of Camden Portland Boundary Road	Surface Treated Surface Treated	700 1500	2029 2029	63.01 63.01	25.6 31.9	8.6 Minor Rehabilitation Treatment 10.7 Minor Rehabilitation Treatment	ST-SST ST-SST	\$ 16 \$ 4
65 Hinchinbrooke Road 75 River Road	0.20km North of Road 38 West End of Road	0.29km North of Trousdale Road Petworth Road	Surface Treated Surface Treated	1000 250	2029 2029	63.01 63.01	20.6 20.4	6.9 Minor Rehabilitation Treatment 6.8 Minor Rehabilitation Treatment	ST-SST ST-SST	\$ 2
45 Opinicon Road 45 William Street	Post Office Gate Lane Rutledge Road	1.70km East of Post Office Gate Lane Church Street (Harrowsmith)	Surface Treated Hot Mix Asphalt	1700 200	2029 2029	63.01 78.41	20.6 26.7	6.9 Minor Rehabilitation Treatment	ST-SST HMA-Crack Seal	\$ 4 \$
95 Botting Road	Bedford Road	Sills Bay Road	Surface Treated	750	2029	63.01	25.6	4.7 Routine Maintenance 8.6 Minor Rehabilitation Treatment	ST-SST	\$ 2
50 Rutledge Road 40 Wheatley Street	Loughborough Portland Road Rutledge Road	0.13km West of Sydenham Church Street George Street	Hot Mix Asphalt Hot Mix Asphalt	1400 550	2029 2029	87.76 65.21	76.2 24.8	7.7 Routine Maintenance 7.6 Preventative Maintenance	HMA-Crack Seal HMA-EnhSurf	\$ \$ 2
20 Latimer Road 30 Murton Road	Holmes Road 1.35km East of Road 38	Davidson Road Murvale Road	Surface Treated Surface Treated	1400 900	2029 2029	77.08 77.08	28.8 28.8	5.4 Routine Maintenance 5.4 Routine Maintenance	ST-Slurry ST-Slurry	\$ 3 \$ 2
01 Burnt Hills Road 05 Perth Road 10	1.8km East of Battersea Road Perth Road Crescent	5.0km East of Battersea Road 1.40km North of Perth Road Crescent	Surface Treated Hot Mix Asphalt	3250 1400	2029 2029	37.28 61.5	28.8 74.2	20.4 Major Rehabilitation Treatment 26.4 Preventative Maintenance	ST-FDR & DST HMA-Enh2Surf	\$ 31
55 White Lake Road	West End of Road	Buck Bay Road	Surface Treated	1100	2029	63.01	22.5	7.5 Minor Rehabilitation Treatment	ST-SST	\$ 3
LO Horning Road 25 Leland Road	West End of Road 0.30km East of Perth Road 10	Sydenham Road 1.60km East of Perth Road 10	Surface Treated Surface Treated	1550 1300	2029 2029	63.01 58.43	17.5 22.5	5.9 Minor Rehabilitation Treatment 8.8 Minor Rehabilitation Treatment	ST-SST ST-SST	\$ 4 \$ 3
00 Greenfield Road 35 Buck Bay Road	0.77km East of Perth Road 10 White Lake Road	Duff Road 2.6 km North of White Lake Road	Surface Treated Surface Treated	830 2650	2029 2029	63.01 41.22	28.8 22.5	9.6 Minor Rehabilitation Treatment 14.5 Major Rehabilitation Treatment	ST-SST ST-FDR & DST	\$ 2 \$ 29
50 Railton Road	0.55km East of Stage Coach Road	Sydenham Road	Surface Treated	1200	2029	63.01	28.8	9.6 Minor Rehabilitation Treatment	ST-SST	\$ 3
35 Silverwood Drive 75 Quarry Road	Holmes Road 0.40km North of Boyce Road	North End of Road 1.30km North of Boyce Road	Surface Treated Surface Treated	950 900	2029 2029	63.01 63.01	28.8 9.6	9.6 Minor Rehabilitation Treatment 3.2 Minor Rehabilitation Treatment	ST-SST ST-SST	\$ 2 \$ 2
5 Revell Road 00 Point Road	Bank Street Wheatley Street	North End of Road East End of Road	Surface Treated Hot Mix Asphalt	900 250	2029 2029	60.46 68.66	18.3 21.7	6.7 Minor Rehabilitation Treatment 5.7 Preventative Maintenance	ST-SST HMA-EnhSurf	\$ 2 \$ 1
30 Hinchinbrooke Road 55 Clearwater Road	0.29km North of Trousdale Road	0.99km North of Trousdale Road	Surface Treated Surface Treated	700 500	2029 2029	63.01 63.01	20.6 17.5	6.9 Minor Rehabilitation Treatment	ST-SST ST-SST	\$ 2
60 Charlie Green Road	Bedford Road Little Long Lake Road	Botting Road Norway Road	Surface Treated	2200	2029	63.01	20.4	5.9 Minor Rehabilitation Treatment 6.8 Minor Rehabilitation Treatment	ST-SST	\$ 1 \$ 6
05 Crow Lake Road 80 Steele Road	0.45km West of Badour Road South End of Road	0.10km East of Badour Road Bradshaw Road	Surface Treated Surface Treated	550 2200	2029 2029	77.08 63.01	28.8 22.5	5.4 Routine Maintenance 7.5 Minor Rehabilitation Treatment	ST-Slurry ST-SST	\$ 1 \$ 5
5 George Street	Sydenham Mill Street	Wheatley Street	Hot Mix Asphalt	150	2029	67.16	76.9	21.9 Preventative Maintenance	HMA-Enh2Surf	\$
70 Stage Coach Road 35 Greenfield Road	Orser Road Perth Road 10	Railton Road 0.77km East of Perth Road 10	Surface Treated Surface Treated	2900 770	2029 2029	45.32 63.01	28.8 28.8	16.6 Major Rehabilitation Treatment 9.6 Minor Rehabilitation Treatment	ST-FDR & DST ST-SST	\$ 26 \$ 2
50 Perth Road 10 80 Cliffside Drive	9.60km North of Perth Road Crescent Railton Road	Roushorn Road North End of Road	Hot Mix Asphalt Surface Treated	1200 800	2029 2029	67.27 63.01	71 17.5	20.1 Preventative Maintenance 5.9 Minor Rehabilitation Treatment	HMA-EnhSurf ST-SST	\$ 4 \$ 2
95 Round Lake Road	4.10km East of Latimer Road	Battersea Road	Surface Treated	2200	2029	77.08	28.8	5.4 Routine Maintenance	ST-Slurry	\$ 5
5 Arena Boundary Road 5 Murton Road	Second Lake Road Road 38	Snider Road 1.35km East of Road 38	Surface Treated Surface Treated	800 1850	2029 2029	63.01 77.08	22.5 28.8	7.5 Minor Rehabilitation Treatment 5.4 Routine Maintenance	ST-SST ST-Slurry	\$ 1 \$ 4
BO Battersea Mill Street B Battersea Water Street	Battersea Road North End of Road	South End of Road Battersea Road	Surface Treated Hot Mix Asphalt	150 100	2029 2029	72.36 92.84	15.4 21.7	3.5 Minor Rehabilitation Treatment 1.2 Routine Maintenance	ST-SST HMA-Crack Seal	\$ \$
'5 Amey Road	West End of Road	Murvale Road	Surface Treated	950	2029	63.01	22.5	7.5 Minor Rehabilitation Treatment	ST-SST	\$ 1
.0 Colebrook Road 15 Vienna Crescent	1.70km East of Camden Portland Boundary Road Sumac Road	2.70km East of Camden Portland Boundary Road North End of Road	Surface Treated Surface Treated	1000 350	2029 2029	77.08 63.01	28.8 22.5	5.4 Routine Maintenance 7.5 Minor Rehabilitation Treatment	ST-Slurry ST-SST	\$ 2 \$ 1
00 Holleford Road 00 Bank Street	Vanluven Road Revell Road	Trousdale Road Revell Road	Surface Treated Surface Treated	1350 500	2029 2029	63.01 67.66	22.5 17.5	7.5 Minor Rehabilitation Treatment 4.8 Minor Rehabilitation Treatment	ST-SST ST-SST	\$ 3 \$ 1
iO Bauder Road	Desert Lake Road	East End of Road	Surface Treated	1200	2029	63.01	22.5	7.5 Minor Rehabilitation Treatment	ST-SST	\$ 2
55 Perth Road 10 10 Notre Dame Street	Roushorn Road Colebrook Road	Clear Lake Road Church Street (Harrowsmith)	Hot Mix Asphalt Hot Mix Asphalt	500 350	2029 2029	67.27 77.03	71 27.9	20.1 Preventative Maintenance 5.3 Routine Maintenance	HMA-EnhSurf HMA-Crack Seal	\$ 1 \$
55 Sydenham Road 55 Arena Boundary Road	1.45km North of Keeley Road Davey Road	Rutledge Road 2.15km East of Davey Road	Hot Mix Asphalt Surface Treated	350 2150	2029 2029	78.69 63.01	82.9 22.5	14.7 Routine Maintenance 7.5 Minor Rehabilitation Treatment	HMA-Crack Seal ST-SST	\$ \$ 5
20 Washburn Road 50 George Street	Ida Hill Road Wheatley Street	Factory Road Portland Avenue	Surface Treated Hot Mix Asphalt	1600 200	2029 2029	63.01 65.2	28.8 76.9	9.6 Minor Rehabilitation Treatment 23.8 Preventative Maintenance	ST-SST HMA-Enh2Surf	\$ 5
55 Davidson Road	Perth Road 10	Holmes Road	Surface Treated	500	2029	63.01	28.8	9.6 Minor Rehabilitation Treatment	ST-SST	\$ 1
35 North Shore Crescent 70 Greenfield Road	Perth Road 10 0.70km West of Perth Road 10	Perth Road 10 Perth Road 10	Surface Treated Surface Treated	1100 700	2029 2029	63.01 58.43	25.6 22.5	8.6 Minor Rehabilitation Treatment 8.8 Minor Rehabilitation Treatment	ST-SST ST-SST	\$ 3 \$ 2
5 Maple Drive O Redmond Road	Road 38 0.25km West of Holleford Road	East End of Road Holleford Road	Hot Mix Asphalt Surface Treated	550 250	2029 2029	79.39 67.66	24 9.6	4.1 Routine Maintenance 2.6 Minor Rehabilitation Treatment	HMA-Crack Seal ST-SST	\$
'5 Mustard Road	East End of Road	Craig Road	Surface Treated	250	2029	63.01	9.6	3.2 Minor Rehabilitation Treatment	ST-SST	\$
90 Quinn Road East 35 Holleford Road	Road 38 0.15km East of Road 38	East End of Road Vanluven Road	Surface Treated Surface Treated	1600 1600	2029 2029	63.01 63.01	22.5 28.8	7.5 Minor Rehabilitation Treatment 9.6 Minor Rehabilitation Treatment	ST-SST ST-SST	\$ 3 \$ 4
.0 Canoe Lake Road	3.0km South of Westport Road	3.4km South of Westport Road	Hot Mix Asphalt	350	2029 2029	69.34	25.8	6.6 Preventative Maintenance	HMA-Slurry	\$
15 Road 38 50 Country Woods Drive	Bradshaw Road Campbell Road	3.30km North of Bradshaw Road South End of Road	Hot Mix Asphalt Surface Treated	3300 700	2029	62.82 63.01	71 20.4	24.1 Preventative Maintenance 6.8 Minor Rehabilitation Treatment	HMA-Enh2Surf ST-SST	\$ 16 \$ 1
05 Short Street 90 Walsh Road	Bank Street Perth Road 10	North End of Road 0.15km East of Perth Road 10	Surface Treated Hot Mix Asphalt	50 650	2029 2029	72.36 76.15	17.5 12.9	4 Minor Rehabilitation Treatment 2.5 Routine Maintenance	ST-SST HMA-Crack Seal	\$ \$
25 Battersea Road 35 Holmes Road	Moreland Dixon Road Latimer Road	Sunbury Road Old Boy Road	Hot Mix Asphalt Surface Treated	500 400	2029 2029	82.6 67.66	87.5 25.6	12.6 Routine Maintenance 7.1 Minor Rehabilitation Treatment	HMA-Crack Seal ST-SST	\$ \$ 1
15 Cedarwoods Drive	Road 38	Valleyview Drive	Surface Treated	360	2029	63.01	17.5	5.9 Minor Rehabilitation Treatment	ST-SST	\$ 1
50 Bellrock Road 75 Battersea Road	Cross Road 1.70km North of Burnt Hills Road	Road 38 2.30km North of Burnt Hills Road	Hot Mix Asphalt Surface Treated	1300 600	2029 2029	71.19 70.1	71 62.3	17 Preventative Maintenance 15.5 Minor Rehabilitation Treatment	HMA-EnhSurf ST-SST	\$ 4 \$ 1
55 Burnt Hills Road	5.0km East of Battersea Road Road 38	0.61km West of Carrying Place Road 1.30km East of Road 38	Surface Treated	1000	2029 2029	63.01 63.01	28.8 25.6	9.6 Minor Rehabilitation Treatment	ST-SST ST-SST	\$ 2
00 Jamieson Road 00 Valleyview Drive	South End of Road	Cedarwoods Drive	Surface Treated Surface Treated	1300 500	2029	60.46	18.3	8.6 Minor Rehabilitation Treatment 6.7 Minor Rehabilitation Treatment	ST-SST	\$ 1
75 Sumac Road 50 Sydenham Walker Road	Sydenham Road Loughborough Portland Road	East End of Road Rock Quarry Lane	Surface Treated Surface Treated	1150 1000	2029 2029	63.01 63.01	25.6 25.6	8.6 Minor Rehabilitation Treatment 8.6 Minor Rehabilitation Treatment	ST-SST ST-SST	\$ 3 \$ 2
50 Quarry Road	Boyce Road	0.40km North of Boyce Road William Street	Surface Treated Hot Mix Asphalt	400 200	2029 2029	63.01 77.03	9.6 21.7	3.2 Minor Rehabilitation Treatment 4.1 Routine Maintenance	ST-SST HMA-Crack Seal	\$ \$
50 Amelia Street 20 Canoe Lake Road	Brewery Street 0.8km North of Desert Lake Road	1.3km North of Desert Lake Road	Hot Mix Asphalt	500	2029	43.94	29	17.4 Major Rehabilitation Treatment	HMA-FDR & EAS & DST	\$ 9
15 Holleford Road 00 Bedford Road	Johnny Martin Road Portland Avenue	Deer Park Lane Alton Road	Surface Treated Hot Mix Asphalt	1600 1000	2029 2029	77.08 65.2	28.8 76.9	5.4 Routine Maintenance 23.8 Preventative Maintenance	ST-Slurry HMA-Enh2Surf	\$ 4 \$ 6
50 Holmes Road 25 Canoe Lake Road	Old Boy Road Westport Road	Perth Road 10 3.0km South of Westport Road	Surface Treated Surface Treated	1200 3000	2029 2029	58.43 41.22	25.6 22.5	10.1 Minor Rehabilitation Treatment 14.5 Major Rehabilitation Treatment	ST-SST ST-FDR & DST	\$ 3 \$ 28
70 Ernie Road	West End of Road	Lower Round Lake Road	Surface Treated	400	2029	67.66	9.6	2.6 Minor Rehabilitation Treatment	ST-SST	\$ 1
55 Snider Road 80 Holmes Road	Arena Boundary Road Lakefield Drive	2.00km South of Arena Boundary Road Davidson Road	Surface Treated Surface Treated	2000 1500	2029 2029	63.01 63.01	25.6 31.9	8.6 Minor Rehabilitation Treatment 10.7 Minor Rehabilitation Treatment	ST-SST ST-SST	\$ 5 \$ 4
10 Sydenham Mill Street	Rutledge Road	George Street	Hot Mix Asphalt	400 650	2029 2029	63.47 63.01	70.6 20.4	23.4 Preventative Maintenance	HMA-Enh2Surf ST-SST	\$ 2 \$ 1
00 Bradford Road 35 Cedarwoods Drive	Wolfe Swamp Road Valleyview Drive	Ellerbeck Road 0.30km North of Valleyview Drive	Surface Treated Surface Treated	310	2029	67.66	17.5	6.8 Minor Rehabilitation Treatment 4.8 Minor Rehabilitation Treatment	ST-SST	\$ 1 \$
55 Latimer Road 95 Norway Road	Perth Road 10 McFadden Road	Round Lake Road Wilmer Road	Hot Mix Asphalt Surface Treated	450 1900	2029 2029	87.39 63.01	31 25.6	3.2 Routine Maintenance 8.6 Minor Rehabilitation Treatment	HMA-Crack Seal ST-SST	\$ \$ 4
35 Bellrock Road	Long Swamp Road	Cross Road	Hot Mix Asphalt	3200	2029	55.8	71	30.3 Preventative Maintenance	HMA-Enh2Surf	\$ 18
30 Westport Road 50 Meadow Ridge Road	1.10km East of Lee Road Park Valley Road	0.76km West of Bresee Road East End of Road	Hot Mix Asphalt Surface Treated	1300 130	2029 2029	61.5 72.36	57.3 9.6	20.4 Preventative Maintenance 2.2 Minor Rehabilitation Treatment	HMA-Enh2Surf ST-SST	\$ 9
O Burnt Hills Road O Randy Clark Road	1.4km East of Battersea Road West End of Road	1.8km East of Battersea Road Battersea Road	Surface Treated Surface Treated	400 2200	2029 2029	67.66 63.01	28.8 22.5	8 Minor Rehabilitation Treatment 7.5 Minor Rehabilitation Treatment	ST-SST ST-SST	\$ 1 \$ 6
15 Westport Road	0.76km West of Bresee Road	Bresee Road	Surface Treated	1200	2029	46.88	57.1	31.5 Major Rehabilitation Treatment	ST-FDR & DST	\$ 13
10 Wilmer Road 55 Water Street	0.05km West of Perth Road 10 Road 38	Perth Road 10 East End of Road	Hot Mix Asphalt Hot Mix Asphalt	50 150	2029 2029	92.84 87.39	29.8 13.8	1.7 Routine Maintenance 1.4 Routine Maintenance	HMA-Crack Seal HMA-Crack Seal	\$
90 Keeley Road 15 First Lake Road	Park Valley Road Bellrock Mill Street	Rutledge Road 0.70km North of Bellrock Mill Street	Surface Treated Surface Treated	2200 700	2029 2029	63.01 67.66	22.5 25.6	7.5 Minor Rehabilitation Treatment 7.1 Minor Rehabilitation Treatment	ST-SST ST-SST	\$ 6 \$ 1
75 McGarvey Road 95 Wellington Street	Battersea Road Battersea Road	0.15km North of Battersea Road United Street	Surface Treated Hot Mix Asphalt	150 250	2029 2029	77.08 78.41	25.6 29.8	4.8 Routine Maintenance 5.3 Routine Maintenance	ST-Slurry HMA-Crack Seal	\$ \$
30 Road 38	0.80km North of Snider Road	Piccadilly Road	Hot Mix Asphalt	750	2029	78.69	82.9	14.7 Routine Maintenance	HMA-Crack Seal	\$
35 Deyos Road L5 Lakefield Drive	Morey Lane 1.30km South of Holmes Road	James Wilson Road Holmes Road	Surface Treated Surface Treated	2500 1300	2030 2030	63.01 63.01	22.5 28.8	7.5 Minor Rehabilitation Treatment 9.6 Minor Rehabilitation Treatment	ST-SST ST-SST	\$ 5 \$ 3
L5 Sands Road 75 Battersea Road	Battersea Road Larry York Road	East End of Road Sarah Street	Surface Treated Hot Mix Asphalt	2600 2050	2030 2030	45.32 75.1	25.6 81.2	14.8 Major Rehabilitation Treatment 16.8 Routine Maintenance	ST-FDR & DST HMA-Crack Seal	\$ 29
LO Hinchinbrooke Road	Moore Farm Lane	Desert Lake Road	Surface Treated	4400	2030	63.01	17.5	5.9 Minor Rehabilitation Treatment	ST-SST	\$ 12
L5 Bradshaw Road 70 Verona Sand Road	Road 38 Cross Road	Bob's Lake Road 0.70km East of Cross Road	Hot Mix Asphalt Surface Treated	900 700	2030 2030	67.92 67.66	29 25.6	7.9 Preventative Maintenance 7.1 Minor Rehabilitation Treatment	HMA-Slurry ST-SST	\$ 2 \$ 1
D5 Rosedale Road D5 Railton Road	Alton Road Murvale Road	Freeman Road Stage Coach Road	Surface Treated Surface Treated	1350 1800	2030 2030	63.01 61.99	28.8	9.6 Minor Rehabilitation Treatment 13.7 Minor Rehabilitation Treatment	ST-SST ST-SST	\$ 3
5 Camden Portland Boundary Re	or Colebrook Road	Petworth Road	Surface Treated	2100	2030	63.01	28.8	9.6 Minor Rehabilitation Treatment	ST-SST	\$ 5
55 Bellrock Pepper Street 55 Perth Road 10	Bellrock Road 3.90km North of Perth Road Crescent	First Lake Road 4.10km North of Perth Road Crescent	Hot Mix Asphalt Hot Mix Asphalt	100 200	2030 2030	83.45 83.77	12.9 71	1.7 Routine Maintenance 9.6 Routine Maintenance	HMA-Crack Seal HMA-Crack Seal	\$ \$
00 Cross Road L5 Copper Kettle Drive	Bellrock Road Lakefield Drive	Verona Sand Road Maple Crest Court	Surface Treated Surface Treated	550 400	2030 2030	67.66 67.66	22.5 13.3	6.2 Minor Rehabilitation Treatment 3.7 Minor Rehabilitation Treatment	ST-SST ST-SST	\$ 1 \$ 1
0 Walker Street	Verona Street	Road 38	Hot Mix Asphalt	50	2030	81.45	21.7	3.3 Routine Maintenance	HMA-Crack Seal	\$
O Church Street (Harrowsmith) O Battersea Road	Notre Dame Street 0.10km North of Sarah Street	Road 38 Burnt Hills Road	Hot Mix Asphalt Hot Mix Asphalt	100 2300	2030 2030	75.7 79.83	21.7 67.9	4.3 Routine Maintenance 11.4 Routine Maintenance	HMA-Crack Seal HMA-Crack Seal	\$ \$
95 Wilton Road 18 90 German Road	Yarker Road 4 Petworth Road	0.65km West of Road 38 1.65km North of Petworth Road	Hot Mix Asphalt Surface Treated	2700 1650	2030 2030	79.83 63.01	71 22.5	11.9 Routine Maintenance 7.5 Minor Rehabilitation Treatment	HMA-Crack Seal ST-SST	\$ \$
O Opinicon Road	1.70km East of Post Office Gate Lane	4.65km East of Post Office Gate Lane	Surface Treated	2950	2030	45.32	20.6	11.9 Major Rehabilitation Treatment	ST-FDR & DST	\$ 29
O Bellrock Road O Deyos Road	Bellrock Mill Street Desert Lake Road	Long Swamp Road Morey Lane	Hot Mix Asphalt Surface Treated	2100 1100	2030 2030	65.66 63.01	71 22.5	21.6 Preventative Maintenance 7.5 Minor Rehabilitation Treatment	HMA-EnhSurf ST-SST	\$ 11 \$ 2
L5 Holleford Road LO Peters Road	Trousdale Road Harrowsmith Road	New Morin Road East End of Road	Surface Treated Surface Treated	1800 300	2030 2030	63.01 67.66	22.5 11.7	7.5 Minor Rehabilitation Treatment 3.2 Minor Rehabilitation Treatment	ST-SST ST-SST	\$ 5
25 Burnt Hills Road	1.2km East of Battersea Road	1.4km East of Battersea Road	Surface Treated	200	2030	67.66	28.8	8 Minor Rehabilitation Treatment	ST-SST	\$
50 Westport Road 90 Perth Road 10	Bresee Road McComish Lane	Concession 12 0.85km North of McComish Lane	Surface Treated Hot Mix Asphalt	1400 850	2030 2030	46.88 83.77	57.1 71	31.5 Major Rehabilitation Treatment 9.6 Routine Maintenance	ST-FDR & DST HMA-Crack Seal	\$ 16 \$
00 Harrowsmith Road	Road 38	0.45km East of Road 38	Hot Mix Asphalt	450	2030	71.5	87.5	20.7 Preventative Maintenance	HMA-EnhSurf	\$ 1
00 New Morin Road '0 Holleford Road	Vanluven Road Road 38	Holleford Road 0.15km East of Road 38	Surface Treated Hot Mix Asphalt	1700 150	2030 2030	77.08 74.39	28.8 32.9	5.4 Routine Maintenance 7 Preventative Maintenance	ST-Slurry HMA-EnhSurf	\$ 4 \$
LO Burnt Hills Road 30 Bedford Road	Battersea Road 1.2km North of Freeman Road	1.2km East of Battersea Road 1.5km North of Freeman Road	Surface Treated Hot Mix Asphalt	1200 300	2030 2030	63.01 83.77	28.8 60.4	9.6 Minor Rehabilitation Treatment 8.1 Routine Maintenance	ST-SST HMA-Crack Seal	\$ \$ 3 \$
70 Burnt Hills Road	0.61km West of Carrying Place Road	0.49km East of Rideau Road	Surface Treated	1700	2030	63.01	28.8	9.6 Minor Rehabilitation Treatment	ST-SST	\$ 3
30 Maple Crest Road 75 Keeley Road	Lakefield Drive 0.30km East of Sydenham Road	0.80km East of Lakefield Drive Park Valley Road	Surface Treated Surface Treated	800 2200	2030 2030	63.01 77.08	15.4 28.8	5.2 Minor Rehabilitation Treatment 5.4 Routine Maintenance	ST-SST ST-Slurry	\$ 2 \$ 5
25 Colebrook Road	2.70km East of Camden Portland Boundary Road	3.80km East of Camden Portland Boundary Road	Surface Treated	1100	2030	77.08	28.8	5.4 Routine Maintenance	ST-Slurry	\$ 2
00 Cemetery Road 55 Wurzl Crescent	Water Street Vienna Crescent	North End of Road 0.05km North of Vienna Crescent	Hot Mix Asphalt Surface Treated	50 50	2030 2030	73.35 67.66	12.9 7.5	2.8 Preventative Maintenance 2 Minor Rehabilitation Treatment	HMA-Slurry ST-SST	\$ \$
20 Perth Road 10	1.40km North of Perth Road Crescent Pine Ridge Road	3.90km North of Perth Road Crescent North End of Road	Hot Mix Asphalt Surface Treated	2500 200	2030 2030	83.77 67.66	71 9.6	9.6 Routine Maintenance 2.6 Minor Rehabilitation Treatment	HMA-Crack Seal ST-SST	\$
ON VIIGEEL DLINE	=	North End of Road	Hot Mix Asphalt	900	2030	67	24.8	7.1 Preventative Maintenance	HMA-EnhSurf	\$ 2
50 Kildeer Drive 30 Verona Street 85 Bank Street	Verona Sand Road Road 38	Revell Road	Hot Mix Asphalt	400	2030	61.19	21.7	7.8 Preventative Maintenance	HMA-EnhSurf	\$ 1

ID Name 485 Collins Drive	Start Position	End Position West End of Road	Surface Type	Length Inter (m) Year	vention 2030	Condition 63.01	Criticality Ris		Applied Treatment ST-SST	Budg Cost
485 Collins Drive 210 Ashwood Drive 975 Loughborough Portland Roa	Autumn Ridge Drive Rutledge Road ad Harrowsmith Road	West End of Road North End of Road Alton Road	Surface Treated Surface Treated Surface Treated	150 800 1400	2030 2030 2030	63.01 63.01 61.99	9.6 13.3 45.6	3.2 Minor Rehabilitation Treatment 4.4 Minor Rehabilitation Treatment 15.9 Minor Rehabilitation Treatment	ST-SST ST-SST ST-SST	\$ \$ \$
135 Sydenham Cross Street 570 Lake Road	Sydenham Mill Street 0.60km West of Lower Round Lake Road	Wheatley Street Lower Round Lake Road	Hot Mix Asphalt Surface Treated	150 600	2030 2030 2030	75.7 67.66	21.7 7.5	4.3 Routine Maintenance 2 Minor Rehabilitation Treatment	HMA-Crack Seal ST-SST	\$
105 Holmes Road 690 Wilmer Road	Silverwood Drive Ritchie Road	Davidson Road Norway Road	Surface Treated Surface Treated	900 1750	2030 2030 2030	63.01 63.01	31.9 25.6	10.7 Minor Rehabilitation Treatment 8.6 Minor Rehabilitation Treatment	ST-SST ST-SST	\$
495 Kingston Road 305 Church Street (Harrowsmith	Road 38	Harrowsmith Road East End of Road	Hot Mix Asphalt	300 200	2030 2030 2030	68.66 78.41	27.9 21.7	7.4 Preventative Maintenance 3.8 Routine Maintenance	HMA-EnhSurf HMA-Crack Seal	\$
675 Wilmer Road	McFadden Road	Ritchie Road	Surface Treated	800	2030	67.66	25.6	7.1 Minor Rehabilitation Treatment	ST-SST	\$
775 Campbell Road 175 Westport Road	Murvale Road Concession 12	Stage Coach Road Devil Lake Road	Surface Treated Surface Treated	2000 1350	2030	63.01 46.88	28.8 57.1	9.6 Minor Rehabilitation Treatment 31.5 Major Rehabilitation Treatment	ST-SST ST-FDR & DST	\$ 1
05 Latimer Road 50 Washburn Road	Davidson Road 1.00km East of Factory Road	Holmes Road East End of Road	Surface Treated Surface Treated	2300 3150	2030	61.99 60.46	39.4 29.6	13.7 Minor Rehabilitation Treatment 10.9 Minor Rehabilitation Treatment	ST-SST ST-SST	\$
00 Abernathy Road 66 Milburn Road	Ida Hill Road Battersea Road	0.8km East of Ida Hill Road Ida Hill Road	Surface Treated Surface Treated	800 850	2030 2030	67.66 63.01	22.5 31.9	6.2 Minor Rehabilitation Treatment 10.7 Minor Rehabilitation Treatment	ST-SST ST-SST	\$ \$
30 Princess Road 20 Buck Bay Road	West End of Road 0.3km North of Westport Road	0.15km West of Battersea Road White Lake Road	Surface Treated Surface Treated	1650 1700	2030 2030	65.23 63.01	21.5 28.8	6.6 Minor Rehabilitation Treatment 9.6 Minor Rehabilitation Treatment	ST-SST ST-SST	\$ \$
35 Gorr Road 45 Whitetail Court	Road 38 Fawn Brook Drive	East End of Road North End of Road	Surface Treated Hot Mix Asphalt	900 240	2030 2030	67.66 76.15	20.4 16.7	5.7 Minor Rehabilitation Treatment3.3 Routine Maintenance	ST-SST HMA-Crack Seal	\$ \$
30 Railton Road 35 Ottawa Street	0.05km East of Sydenham Road Railway Street	Cliffside Drive North End of Road	Surface Treated Hot Mix Asphalt	2900 100	2030 2030	43.17 75.7	45.6 21.7	28 Major Rehabilitation Treatment 4.3 Routine Maintenance	ST-FDR & DST HMA-Crack Seal	\$ 3 \$
85 Stage Coach Road 65 Bunker Hill Road	Railton Road Westport Road	Campbell Road James Wilson Road	Surface Treated Surface Treated	2200 2600	2030 2030	61.99 63.01	45.6 22.5	15.9 Minor Rehabilitation Treatment 7.5 Minor Rehabilitation Treatment	ST-SST ST-SST	\$ \$
75 German Road L5 Opinicon Road	Long Swamp Road 4.40km East of Perth Road 10	0.20km South of Long Swamp Road 7.70km East of Perth Road 10	Surface Treated Surface Treated	200 3300	2030 2030	67.66 41.22	25.6 20.6	7.1 Minor Rehabilitation Treatment 13.3 Major Rehabilitation Treatment	ST-SST ST-FDR & DST	\$ \$ 3.
60 McFadden Road	Wilmer Road	Norway Road	Surface Treated	1850 4400	2030 2030 2030	63.01 37.28	25.6 23.8	8.6 Minor Rehabilitation Treatment	ST-SST ST-FDR & DST	\$ 4
00 Opinicon Road 20 Goodrich Street	Perth Road 10 Percy Street	4.40km East of Perth Road 10 Main Street	Surface Treated Hot Mix Asphalt	100	2030	70.7	12.9	16.9 Major Rehabilitation Treatment 3.1 Preventative Maintenance	HMA-Slurry	\$
05 Buck Bay Road 30 Opinicon Road	Westport Road 7.70km East of Perth Road 10	0.3km North of Westport Road Post Office Gate Lane	Hot Mix Asphalt Surface Treated	200 3950	2030	76.15 41.22	32.1 20.6	6.3 Routine Maintenance 13.3 Major Rehabilitation Treatment	HMA-Crack Seal ST-FDR & DST	\$ 3
95 Bellrock Road 95 Greenfield Road	West End of Road West End of Road	Bellrock Mill Street 0.70km West of Perth Road 10	Hot Mix Asphalt Surface Treated	3350 150	2030 2030	61.9 67.66	81.2 22.5	28.5 Preventative Maintenance 6.2 Minor Rehabilitation Treatment	HMA-Enh2Surf ST-SST	\$ 1
5 Kerr Road 8 Fawn Brook Drive	Petworth Road 0.40km North of Spooner Road	North End of Road Whitetail Court	Surface Treated Hot Mix Asphalt	600 260	2030 2030	67.66 76.15	20.4 20.8	5.7 Minor Rehabilitation Treatment4.1 Routine Maintenance	ST-SST HMA-Crack Seal	\$ \$
60 Campbell Road L5 Battersea Cross Street	0.5km West of Stage Coach Road Wellington Street	Stage Coach Road Battersea Road	Surface Treated Hot Mix Asphalt	2000 100	2030 2030	63.01 77.03	28.8 21.7	9.6 Minor Rehabilitation Treatment 4.1 Routine Maintenance	ST-SST HMA-Crack Seal	\$.
10 Maria Street 10 Loughborough Portland Roa	Notre Dame Street	Road 38 Jamieson Road	Hot Mix Asphalt Surface Treated	100 1350	2030 2030	92.84 67.11	21.7 42.5	Routine Maintenance Minor Rehabilitation Treatment	HMA-Crack Seal ST-SST	\$
25 Easy Street	West End of Road	Road 38	Surface Treated	100	2030	67.66	9.6	2.6 Minor Rehabilitation Treatment	ST-SST	\$
O Autumn Ridge Drive O Tom Watson Road	Middle Woodland Drive West End of Road	South End of Road Watson Road	Surface Treated Surface Treated	300 400	2030 2030	67.66 67.66	9.6 9.6	2.6 Minor Rehabilitation Treatment 2.6 Minor Rehabilitation Treatment	ST-SST ST-SST	\$
30 Watson Road 90 Latimer Road	Petworth Road Dover Road	Boyce Road Davidson Road	Surface Treated Surface Treated	1400 950	2030 2030	63.01 61.99	25.6 45.6	8.6 Minor Rehabilitation Treatment 15.9 Minor Rehabilitation Treatment	ST-SST ST-SST	\$ \$
5 Deer Creek Drive 0 Holleford Road	Spooner Road New Morin Road	0.4km North of Spooner Road Johnny Martin Road	Surface Treated Surface Treated	400 2900	2030 2030	67.66 77.08	17.5 28.8	4.8 Minor Rehabilitation Treatment 5.4 Routine Maintenance	ST-SST ST-Slurry	\$ \$
60 Forest Hill Point 95 Holmes Road	Valleyview Drive Davidson Road	South End of Road Moreland Dixon Road	Surface Treated Surface Treated	400 600	2030 2030	67.66 63.01	9.6 25.6	2.6 Minor Rehabilitation Treatment 8.6 Minor Rehabilitation Treatment	ST-SST ST-SST	\$
5 Colebrook Road 5 Vanluven Road	Camden Portland Boundary Road Holleford Road	1.70km East of Camden Portland Boundary Road Loughborough Portland Road	Surface Treated Surface Treated	1700 2400	2030 2030	77.08 77.08	28.8	5.4 Routine Maintenance 5.4 Routine Maintenance	ST-Slurry ST-Slurry	\$
O Middle Woodlands Drive S Alton Road	Autumn Ridge Drive	South End of Road Bedford Road	Surface Treated	500 3700	2030 2030 2030	63.01 38.94	9.6 42.5	3.2 Minor Rehabilitation Treatment 29 Major Rehabilitation Treatment	ST-SST ST-FDR & DST	\$
0 Gould Lake Road	Loughborough Portland Road Freeman Road	0.85km North of Freeman Road	Surface Treated Surface Treated	900	2030	63.01	25.6	8.6 Minor Rehabilitation Treatment	ST-SST	\$
O Graham Road 5 Sunbury Road	Park Street Battersea Road	West End of Road 0.60km West of Factory Road	Surface Treated Hot Mix Asphalt	500 3400	2030 2030	67.66 88.37	17.5 71	4.8 Minor Rehabilitation Treatment 6.8 Routine Maintenance	ST-SST HMA-Crack Seal	\$
O Old Boy Road O Fairgrounds Road	Perth Road 10 Perth Road 10	Holmes Road Latimer Road	Surface Treated Surface Treated	1600 300	2030 2030	63.01 77.08	28.8 17.5	9.6 Minor Rehabilitation Treatment 3.3 Routine Maintenance	ST-SST ST-Slurry	\$ \$
12 Wilmer Road 80 Lakeside Road	Perth Road 10 West End of Road	Perth Road Crescent Duff Road	Hot Mix Asphalt Surface Treated	50 300	2030 2030	78.41 67.66	29.8 20.4	5.3 Routine Maintenance 5.7 Minor Rehabilitation Treatment	HMA-Crack Seal ST-SST	\$ \$
0 Percy Street 5 Quinn Road West	Bellrock Road Wilton Road 18	Bellrock Mill Street Road 38	Hot Mix Asphalt Surface Treated	250 1550	2030 2030	67.92 67.66	20.8	5.7 Preventative Maintenance 6.2 Minor Rehabilitation Treatment	HMA-Slurry ST-SST	\$
0 Snider Road	2.00km South of Arena Boundary Road	Road 38	Surface Treated	3000	2030	45.32	25.6	14.8 Major Rehabilitation Treatment	ST-FDR & DST	\$ 2
5 Railton Road 5 Milburn Road	Stage Coach Road Ida Hill Road	0.55km East of Stage Coach Road 2.00km West of Ida Hill Road	Surface Treated Surface Treated	550 2000	2030	67.11 63.01	42.5 28.8	12.1 Minor Rehabilitation Treatment 9.6 Minor Rehabilitation Treatment	ST-SST ST-SST	\$
5 McGarvey Road 5 Davidson Road	Battersea Road Latimer Road	0.15km North of Battersea Road Holmes Road	Surface Treated Surface Treated	150 1000	2030 2030	72.36 63.01	25.6 28.8	5.9 Minor Rehabilitation Treatment 9.6 Minor Rehabilitation Treatment	ST-SST ST-SST	\$ \$
0 Ritchie Road 0 Orser Road	Wilmer Road Stage Coach Road	Perth Road 10 1.20km East of Stage Coach Road	Surface Treated Surface Treated	1900 1200	2031 2031	60.46 63.01	23.3 28.8	8.6 Minor Rehabilitation Treatment 9.6 Minor Rehabilitation Treatment	ST-SST ST-SST	\$ \$
D Alton Road 5 Church Road (Bellrock)	Road 38 Bellrock Road	Loughborough Portland Road Mary Moore Road	Surface Treated Surface Treated	2700 1500	2031 2031	63.01 63.01	20.6 22.5	6.9 Minor Rehabilitation Treatment 7.5 Minor Rehabilitation Treatment	ST-SST ST-SST	\$
5 Loughborough Portland Roa 0 Wolfe Swamp Road		Vanluven Road Petworth Road	Surface Treated Surface Treated	700 2900	2031	67.11 77.08	42.5 25.6	12.1 Minor Rehabilitation Treatment 4.8 Routine Maintenance	ST-SST ST-Slurry	\$
5 Yarker Road 4	Wilton Road 18	Road 38	Hot Mix Asphalt	2050	2031	79.83	71	11.9 Routine Maintenance	HMA-Crack Seal	\$
5 Murvale Road 5 Leveque Road	Murton Road Bellrock Mill Street	Scanlan Road 0.10km North of Bellrock Mill Street	Surface Treated Hot Mix Asphalt	1550 100	2031 2031	63.01 70.7	28.8 12.9	9.6 Minor Rehabilitation Treatment 3.1 Preventative Maintenance	ST-SST HMA-Slurry	\$
McConnell Road Rideau Road	South End of Road Burnt Hills Road	Clark Road 0.75km North of Burnt Hills Road	Surface Treated Surface Treated	1600 950	2031 2031	63.01 63.01	20.6 22.5	6.9 Minor Rehabilitation Treatment 7.5 Minor Rehabilitation Treatment	ST-SST ST-SST	\$ \$
5 McConnell Road 0 Bradford Road	Clark Road Camden Portland Boundary Road	Yarker Road 4 2.00km East of Camden Portland Boundary Road	Surface Treated Surface Treated	1450 500	2031 2031	63.01 67.66	20.6 22.5	6.9 Minor Rehabilitation Treatment 6.2 Minor Rehabilitation Treatment	ST-SST ST-SST	\$ \$
D5 Switzer Road LO Davidson Road	Portland Avenue Holmes Road	North End of Road Mowoods Lane	Surface Treated Surface Treated	200 1500	2031	67.66 63.01	13.8	3.8 Minor Rehabilitation Treatment 7.5 Minor Rehabilitation Treatment	ST-SST ST-SST	\$
5 Graham Road	Park Street	Road 38	Surface Treated	200	2031	63.01	17.5	5.9 Minor Rehabilitation Treatment	ST-SST	\$
5 Pine Ridge Road 0 Murvale Road	Road 38 Scanlan Road	East End of Road Amey Road	Hot Mix Asphalt Surface Treated	450 1400	2031 2031	68.66 63.01	21.7 28.8	5.7 Preventative Maintenance 9.6 Minor Rehabilitation Treatment	HMA-EnhSurf ST-SST	\$
5 Florida Road 7 Milburn Road	1.30km South of Henderson Road 2.9km East of Battersea Road	Henderson Road 0.45km East of Ormsbee Road	Surface Treated Surface Treated	1300 1450	2031 2031	63.01 63.01	22.5 28.8	7.5 Minor Rehabilitation Treatment 9.6 Minor Rehabilitation Treatment	ST-SST ST-SST	\$ \$
0 Scanlan Road 5 Round Lake Road	West End of Road Latimer Road	0.50km West of Murvale Road 1.20km East of Latimer Road	Surface Treated Surface Treated	950 1200	2031 2031	63.01 63.01	17.5 25.6	5.9 Minor Rehabilitation Treatment 8.6 Minor Rehabilitation Treatment	ST-SST ST-SST	\$ \$
5 Johns Way Road 5 William Street	Heska Crescent Rutledge Road	Heska Crescent Church Street (Harrowsmith)	Surface Treated Hot Mix Asphalt	300 200	2031 2031	63.01 75.7	9.6 26.7	3.2 Minor Rehabilitation Treatment 5.3 Routine Maintenance	ST-SST HMA-Crack Seal	\$ \$
0 Holmes Road 0 Bedford Road	Davidson Road 1.2km North of Freeman Road	Latimer Road 1.5km North of Freeman Road	Surface Treated Hot Mix Asphalt	1400 300	2031 2031	77.08 79.83	28.8 60.4	5.4 Routine Maintenance 10.1 Preventative Maintenance	ST-Slurry HMA-EnhSurf	\$ \$
0 Heska Crescent	Holmes Road	Holmes Road	Surface Treated	1250	2031	63.01 78.69	17.5 76.2	5.9 Minor Rehabilitation Treatment	ST-SST	\$
0 Rutledge Road 0 Wheatley Street	Loughborough Portland Road Rutledge Road	0.13km West of Sydenham Church Street George Street	Hot Mix Asphalt Hot Mix Asphalt	1400 550	2031	89.93	24.8	13.5 Routine Maintenance 2 Routine Maintenance	HMA-Crack Seal HMA-Crack Seal	\$
75 Scanlan Road 55 Railton Road	0.50km West of Murvale Road Sydenham Road	Murvale Road 0.05km East of Sydenham Road	Surface Treated Hot Mix Asphalt	500 50	2031 2031	63.01 70.59	17.5 45.8	5.9 Minor Rehabilitation Treatment 11.2 Preventative Maintenance	ST-SST HMA-Slurry	\$
00 Lakefield Drive 15 Spooner Road	2.00km South of Holmes Road 0.45km West of Perth Road 10	1.30km South of Holmes Road Perth Road 10	Surface Treated Surface Treated	700 450	2031 2031	63.01 65.23	28.8 29.6	9.6 Minor Rehabilitation Treatment 9.1 Minor Rehabilitation Treatment	ST-SST ST-SST	\$ \$
5 Centreville Road 5 Perth Road 10	0.40km East of Devil Lake Road Perth Road Crescent	0.80km East of Devil Lake Road 1.40km North of Perth Road Crescent	Surface Treated Hot Mix Asphalt	400 1400	2031 2031	67.66 83.77	22.5 74.2	6.2 Minor Rehabilitation Treatment 10 Routine Maintenance	ST-SST HMA-Crack Seal	\$ \$
O Duff Road O Boyce Road	Round Lake Road Watson Road	North End of Road 0.7km West of Road 38	Surface Treated Surface Treated	2250 1780	2031 2031 2031	77.08 63.01	17.5 28.8	3.3 Routine Maintenance 9.6 Minor Rehabilitation Treatment	ST-Slurry ST-SST	\$ \$
0 Genge Street	Road 38	East End of Road	Hot Mix Asphalt	100	2031	69.34	12.9	3.3 Preventative Maintenance	HMA-Slurry	\$
5 Station Street 5 Main Street	Walker Street Bellrock Road	Bank Street Bellrock Mill Street	Surface Treated Hot Mix Asphalt	100 450	2031	65.23 67	14.2 21.7	4.3 Minor Rehabilitation Treatment 6.2 Preventative Maintenance	ST-SST HMA-EnhSurf	\$
5 Clark Road 5 Mica Point Road	McConnell Road South End of Road	East End of Road Badour Road	Surface Treated Surface Treated	900 450	2031 2031	67.66 67.66	17.5 9.6	4.8 Minor Rehabilitation Treatment 2.6 Minor Rehabilitation Treatment	ST-SST ST-SST	\$ \$
5 Washburn Road 5 Mount Chesney Road	Factory Road Frontenac Road	1.00km East of Factory Road Beach Nut Road	Surface Treated Surface Treated	1000 1600	2031 2031	63.01 63.01	28.8 22.5	9.6 Minor Rehabilitation Treatment 7.5 Minor Rehabilitation Treatment	ST-SST ST-SST	\$ \$
) Milburn Road) Point Road	1.80km South of Wellington Street Wheatley Street	Wellington Street East End of Road	Surface Treated Hot Mix Asphalt	1800 250	2031 2031	63.01 89.93	22.5 21.7	7.5 Minor Rehabilitation Treatment 1.8 Routine Maintenance	ST-SST HMA-Crack Seal	\$
5 Davidson Road 0 Spooner Road	Mowoods Lane West End of Road	Latimer Road 0.45km West of Perth Road 10	Surface Treated Surface Treated	1300 250	2031 2031 2031	63.01 65.23	22.5 29.6	7.5 Minor Rehabilitation Treatment 9.1 Minor Rehabilitation Treatment	ST-SST ST-SST	\$
0 Norway Road	Draper Lake Road	Charlie Green Road	Surface Treated	100	2031	67.66	25.6	7.1 Minor Rehabilitation Treatment	ST-SST	\$
5 Crow Lake Road 5 George Street	0.45km West of Badour Road Sydenham Mill Street	0.10km East of Badour Road Wheatley Street	Surface Treated Hot Mix Asphalt	550 150	2031	67.66 82.88	28.8 76.9	8 Minor Rehabilitation Treatment 10.9 Routine Maintenance	ST-SST HMA-Crack Seal	\$
5 Verona Sand Road 0 Perth Road 10	0.70km East of Cross Road 9.60km North of Perth Road Crescent	McMahon Drive Roushorn Road	Hot Mix Asphalt Hot Mix Asphalt	1250 1200	2031 2031	83.45 83.77	32.1 71	4.4 Routine Maintenance 9.6 Routine Maintenance	HMA-Crack Seal HMA-Crack Seal	\$ \$
5 Canoe Lake Road 5 Garrison Court	Desert Lake Road South End of Road	0.8km North of Desert Lake Road Petworth Road	Surface Treated Surface Treated	850 450	2031 2031	63.01 58.43	25.6 15.4	8.6 Minor Rehabilitation Treatment 6 Minor Rehabilitation Treatment	ST-SST ST-SST	\$ \$
5 Petworth Road 0 Grey Owl Road	Garrison Court Oak Bluffs Road	River Road South End of Road	Surface Treated Hot Mix Asphalt	1250 350	2031 2031	63.01 67.92	28.8 12.9	9.6 Minor Rehabilitation Treatment 3.5 Preventative Maintenance	ST-SST HMA-Slurry	\$.
5 Battersea Water Street 0 First Lake Road	North End of Road 0.70km North of Bellrock Mill Street	Battersea Road 1.70km North of Bellrock Mill Street	Hot Mix Asphalt Surface Treated	100 1000	2031 2031 2031	87.39 63.01	21.7	2.2 Routine Maintenance 7.5 Minor Rehabilitation Treatment	HMA-Crack Seal ST-SST	\$
O Arena Boundary Road	Snider Road	Davey Road	Surface Treated	2150	2031	63.01	22.5	7.5 Minor Rehabilitation Treatment	ST-SST	\$
5 Ottawa Street 5 Freeman Road	Railway Street Bedford Road	North End of Road Sills Bay Road	Hot Mix Asphalt Surface Treated	100 800	2031	74.39 63.01	21.7 22.5	4.6 Preventative Maintenance 7.5 Minor Rehabilitation Treatment	HMA-EnhSurf ST-SST	\$
5 Perth Road 10 5 Sydenham Road	Roushorn Road 1.45km North of Keeley Road	Clear Lake Road Rutledge Road	Hot Mix Asphalt Hot Mix Asphalt	500 350	2031 2031	83.77 72.04	71 82.9	9.6 Routine Maintenance 19.3 Preventative Maintenance	HMA-Crack Seal HMA-EnhSurf	\$ \$
0 George Street 5 Maple Drive	Wheatley Street Road 38	Portland Avenue East End of Road	Hot Mix Asphalt Hot Mix Asphalt	200 550	2031 2031	82.88 76.15	76.9 24	10.9 Routine Maintenance 4.7 Routine Maintenance	HMA-Crack Seal HMA-Crack Seal	\$
O Ormsbee Road O White Lake Road	Milburn Road Buck Bay Road	East End of Road 1.70km East of Buck Bay Road	Surface Treated Surface Treated	2650 1700	2031 2031	63.01 63.01	28.8 22.5	9.6 Minor Rehabilitation Treatment 7.5 Minor Rehabilitation Treatment	ST-SST ST-SST	\$
0 Daley Road	0.60km North of Railton Road	North End of Road	Surface Treated	500	2031	63.01	25.6	8.6 Minor Rehabilitation Treatment	ST-SST	\$
5 Scanlan Court 0 Rockwood Place	Scanlan Road Collins Drive	North End of Road Moreland Dixon Road	Surface Treated Surface Treated	200 200	2031 2031	63.01 67.66	9.6 17.5	3.2 Minor Rehabilitation Treatment 4.8 Minor Rehabilitation Treatment	ST-SST ST-SST	\$ \$
LO Canoe Lake Road 15 Road 38	3.0km South of Westport Road Bradshaw Road	3.4km South of Westport Road3.30km North of Bradshaw Road	Hot Mix Asphalt Hot Mix Asphalt	350 3300	2031 2031	81.3 83.77	25.8 71	4 Routine Maintenance 9.6 Routine Maintenance	HMA-Crack Seal HMA-Crack Seal	\$ \$
5 Wellington Street 5 Norway Road	Milburn Road Charlie Green Road	East End of Road McFadden Road	Surface Treated Surface Treated	1700 350	2031 2031	63.01 67.66	22.5 25.6	7.5 Minor Rehabilitation Treatment 7.1 Minor Rehabilitation Treatment	ST-SST ST-SST	\$.
55 Factory Road 50 Bellrock Road	Washburn Road	Sunbury Road Road 38	Surface Treated	1400	2031	63.01	20.4	6.8 Minor Rehabilitation Treatment	ST-SST HMA-Crack Seal	\$ \$
5 Hinchinbrooke Road	Cross Road 0.99km North of Trousdale Road	Moore Farm Lane	Hot Mix Asphalt Surface Treated	1300 1400	2031	83.77 63.01	71 20.6	9.6 Routine Maintenance 6.9 Minor Rehabilitation Treatment	ST-SST	\$
0 Bracken Road 5 Mclean Road	Yarker Road 4 Wallace Road	Mclean Road Colebrook Road	Surface Treated Surface Treated	1550 1350	2031 2031	63.01 63.01	28.8 25.6	9.6 Minor Rehabilitation Treatment 8.6 Minor Rehabilitation Treatment	ST-SST ST-SST	\$
5 Holmes Road 5 Bradshaw Road	Perth Road 10 Steele Road	Lakefield Drive East End of Road	Surface Treated Surface Treated	1400 1900	2031 2031	63.01 63.01	28.8 20.4	9.6 Minor Rehabilitation Treatment 6.8 Minor Rehabilitation Treatment	ST-SST ST-SST	\$
55 Norway Road 05 German Road	Draper Lake Road 1.65km North of Petworth Road	Norway Road Long Swamp Road	Surface Treated Surface Treated	150 1500	2031	67.66 63.01	7.5 22.5	Minor Rehabilitation Treatment Minor Rehabilitation Treatment	ST-SST ST-SST	\$
85 Lakefield Drive	South End of Road Bellrock Road	Holmes Road	Surface Treated	600	2031	67.66	28.8	8 Minor Rehabilitation Treatment	ST-SST	\$
		First Lake Road	Hot Mix Asphalt Surface Treated	250 800	2031 2031	68.66 63.01	21.7 20.6	5.7 Preventative Maintenance 6.9 Minor Rehabilitation Treatment	HMA-EnhSurf ST-SST	\$ \$
35 Bellrock Mill Street 20 Round Lake Road 50 Hinchinbrooke Road	Moreland Dixon Road Road 38	Latimer Road 0.20km North of Road 38	Hot Mix Asphalt	600	2031	43.94	27.1	16.2 Major Rehabilitation Treatment	HMA-FDR & EAS & DST	\$

ID Name	Start Position	End Position	Surface Type	(m) Year		Condition C	- 1		Applied Treatment	Budge
L10 Maple Hill Way 200 Bedford Road	South End of Road Portland Avenue	Hitchcock Drive Alton Road	Surface Treated Hot Mix Asphalt	300 1000	2031	67.66 82.88 63.01	9.6 76.9 22.5	Minor Rehabilitation Treatment Section 10.9 Routine Maintenance Minor Rehabilitation Treatment	ST-SST HMA-Crack Seal ST-SST	\$ 8 \$ 2 \$ 5
270 Badour Road 170 Mount Chesney Road 700 Verona Sand Road	South End of Road Battersea Road McMahon Drive	Crow Lake Road Frontenac Road Road 38	Surface Treated Surface Treated Hot Mix Asphalt	2200 400 250	2031 2031 2031	67.66 68.66	22.5 22.5 32.9	7.5 Minor Rehabilitation Treatment 6.2 Minor Rehabilitation Treatment 8.7 Preventative Maintenance	ST-SST HMA-EnhSurf	\$ 57 \$ 11 \$ 9
210 Sydenham Mill Street L70 Carrying Place Road	Rutledge Road 1.0km South of Burnt Hills Road	George Street Burnt Hills Road	Hot Mix Asphalt Surface Treated	400 1050	2031	82.88 63.01	70.6 22.5	10 Routine Maintenance 7.5 Minor Rehabilitation Treatment	HMA-Crack Seal ST-SST	\$ 30
765 Latimer Road 535 Daley Road	Perth Road 10 Railton Road	Round Lake Road 0.60km North of Railton Road	Hot Mix Asphalt Surface Treated	450 600	2031	83.2 63.01	31 25.6	4.3 Routine Maintenance 8.6 Minor Rehabilitation Treatment	HMA-Crack Seal ST-SST	\$ 17
Date Road 130 Westport Road	Long Swamp Road 1.10km East of Lee Road	Cross Road 0.76km West of Bresee Road	Hot Mix Asphalt Hot Mix Asphalt	3200 1300	2031	79.83 83.77	71 57.3	11.9 Routine Maintenance 7.7 Routine Maintenance	HMA-Crack Seal HMA-Crack Seal	\$ (
000 Battersea Road 710 Wilmer Road	4.30km South of Moreland Dixon Road 0.05km West of Perth Road 10	Moreland Dixon Road Perth Road 10	Hot Mix Asphalt Hot Mix Asphalt	4300 50	2031	21.13 87.39	74.2 29.8	62.9 Major Rehabilitation Treatment 3.1 Routine Maintenance	HMA-FDR & 20vly HMA-Crack Seal	\$ 3,304
565 Round Lake Road 950 Park Street	2.20km East of Latimer Road Centennial Park Road	3.50km East of Latimer Road Graham Road	Surface Treated Surface Treated	1300 200	2031	65.23 67.66	32.7 17.5	10.1 Minor Rehabilitation Treatment 4.8 Minor Rehabilitation Treatment	ST-SST ST-SST	\$ 37
165 Water Street 1905 Orser Road	Road 38 West End of Road	East End of Road Stage Coach Road	Hot Mix Asphalt Surface Treated	150 1200	2031 2031	83.2 63.01	13.8 28.8	1.9 Routine Maintenance 9.6 Minor Rehabilitation Treatment	HMA-Crack Seal ST-SST	\$ \$ \$ 34
130 Rideau Road 170 Mallen Road	0.75km North of Burnt Hills Road Craig Road	North End of Road 0.10km North of Craig Road	Surface Treated Surface Treated	100 100	2031	67.66 72.36	22.5 7.5	6.2 Minor Rehabilitation Treatment 1.7 Minor Rehabilitation Treatment	ST-SST ST-SST	\$:
195 Wellington Street 1330 Road 38	Battersea Road 0.80km North of Snider Road	United Street Piccadilly Road	Hot Mix Asphalt Hot Mix Asphalt	250 750	2031	75.7 72.04	29.8 82.9	6 Routine Maintenance 19.3 Preventative Maintenance	HMA-Crack Seal HMA-EnhSurf	\$ 28
155 Mount Chesney Road 155 Spooner Road	West End of Road Perth Road 10	Battersea Road East End of Road	Surface Treated Surface Treated	1000 550	2031	63.01 63.01	17.5 22.5	5.9 Minor Rehabilitation Treatment 7.5 Minor Rehabilitation Treatment	ST-SST ST-SST	\$ 23
320 Sills Bay Road 180 Kingsmere Drive	Botting Road Railton Road	North End of Road North End of Road	Surface Treated Surface Treated	1700 700	2032 2032	63.01 67.66	20.4 15.4	6.8 Minor Rehabilitation Treatment 4.3 Minor Rehabilitation Treatment	ST-SST ST-SST	\$ 49 \$ 20
515 Bradshaw Road B70 Frontenac Road	Road 38 Mount Chesney Road	Bob's Lake Road Battersea Road	Hot Mix Asphalt Surface Treated	900 500	2032	79.39 63.01	29 22.5	4.9 Routine Maintenance 7.5 Minor Rehabilitation Treatment	HMA-Crack Seal ST-SST	\$ 1
30 Centreville Road 80 Round Lake Road	Devil Lake Road 3.50km East of Latimer Road	0.40km East of Devil Lake Road 4.10km East of Latimer Road	Surface Treated Surface Treated	400 600	2032	63.01 63.01	22.5 28.8	7.5 Minor Rehabilitation Treatment 9.6 Minor Rehabilitation Treatment	ST-SST ST-SST	\$ 11
20 McMahon Drive 05 Washburn Road	Verona Sand Road Battersea Road	Bank Street Ida Hill Road	Hot Mix Asphalt Surface Treated	250 2000	2032	69.34 60.46	20.8 29.6	5.3 Preventative Maintenance 10.9 Minor Rehabilitation Treatment	HMA-Slurry ST-SST	\$ 6
70 Leveque Road 95 Holmes Road	0.10km North of Bellrock Mill Street Heska Crescent	Bellrock Pero Road Silverwood Drive	Surface Treated Surface Treated	1000 600	2032	63.01 63.01	9.6 28.8	3.2 Minor Rehabilitation Treatment 9.6 Minor Rehabilitation Treatment	ST-SST ST-SST	\$ 29
55 Mary Moore Road 10 Wellington Street	2.07km North of Church Road (Bellrock) United Street	3.17km North of Church Road (Bellrock) Milburn Road	Surface Treated Surface Treated	1100 550	2032 2032	63.01 67.66	25.6 25.6	8.6 Minor Rehabilitation Treatment 7.1 Minor Rehabilitation Treatment	ST-SST ST-SST	\$ 32
65 Bellrock Pepper Street 35 Canoe Lake Road	Bellrock Road 1.3km North of Desert Lake Road	First Lake Road 2.8km North of Desert Lake Road	Hot Mix Asphalt Surface Treated	100 1500	2032	79.39 63.01	12.9 25.6	2.2 Routine Maintenance 8.6 Minor Rehabilitation Treatment	HMA-Crack Seal ST-SST	\$ 5:
35 Perth Road 10 40 Morrison Road	3.90km North of Perth Road Crescent West End of Road	4.10km North of Perth Road Crescent Wilmer Road	Hot Mix Asphalt Surface Treated	200 1200	2032 2032	76.48 63.01	71 22.5	13.9 Preventative Maintenance 7.5 Minor Rehabilitation Treatment	HMA-EnhSurf ST-SST	\$ 3
60 Walker Street 25 Battersea Road	Verona Street Burnt Hills Road	Road 38 1.70km North of Burnt Hills Road	Hot Mix Asphalt Surface Treated	50 1700	2032 2032 2032	78.41 70.1	21.7 49	3.8 Routine Maintenance 12.2 Minor Rehabilitation Treatment	HMA-Crack Seal ST-SST	\$ \$ \$ 49
55 Ida Hill Road	Sunbury Road	Milburn Road	Surface Treated	1900	2032	45.32	25.6	14.8 Major Rehabilitation Treatment	ST-FDR & DST	\$ 226
25 Orser Road 75 Holmes Road 50 Round Lake Road	1.20km East of Stage Coach Road Heska Crescent 1.20km East of Latimer Road	Sydenham Road Heska Crescent 2 20km Fact of Latimer Road	Hot Mix Asphalt Surface Treated	100 1350 1000	2032 2032 2032	72.03 63.01	32.1 28.8	7.4 Preventative Maintenance 9.6 Minor Rehabilitation Treatment 6.7 Minor Rehabilitation Treatment	HMA-Slurry ST-SST ST-SST	\$ 46
50 Round Lake Road 35 Latimer Road	1.20km East of Latimer Road Davidson Road Wort End of Road	2.20km East of Latimer Road 1.70km West of Perth Road 10	Surface Treated Surface Treated	1000 2900	2032	63.01 63.01	20 25.6	6.7 Minor Rehabilitation Treatment 8.6 Minor Rehabilitation Treatment	ST-SST ST-SST	\$ 25
55 Hogan Road 65 Park Valley Road	West End of Road South End of Road Rollrock Mill Stroot	Wilmer Road Keeley Road	Surface Treated Surface Treated	1900 450	2032	63.01 63.01	22.5 20.4	7.5 Minor Rehabilitation Treatment 6.8 Minor Rehabilitation Treatment	ST-SST ST-SST	\$ 4! \$ 1! \$ (
20 Bellrock Road LO Leland Road	Bellrock Mill Street Perth Road 10	Long Swamp Road 0.30km East of Perth Road 10	Hot Mix Asphalt Surface Treated	2100 300	2032	83.77 67.66	71 22.5	9.6 Routine Maintenance 6.2 Minor Rehabilitation Treatment	HMA-Crack Seal ST-SST	\$
40 Carlton Drive 80 Burnett Road	Road 38 South End of Road	Cemetery Road Road 38	Hot Mix Asphalt Surface Treated	450 300	2032	67 63.01	13.8 20.4	3.9 Preventative Maintenance 6.8 Minor Rehabilitation Treatment	HMA-EnhSurf ST-SST	\$ 1
55 Canoe Lake Road 90 Perth Road 10	Holsgrove Lane McComish Lane	James Wilson Road 0.85km North of McComish Lane	Surface Treated Hot Mix Asphalt	2300 850	2032	45.32 76.48	25.6 71	14.8 Major Rehabilitation Treatment 13.9 Routine Maintenance	ST-FDR & DST HMA-Crack Seal	\$ 23
05 Wilmer Road 00 Harrowsmith Road	Norway Road Road 38	0.05km West of Perth Road 10 0.45km East of Road 38	Surface Treated Hot Mix Asphalt	700 450	2032	63.01 82.6	25.6 87.5	8.6 Minor Rehabilitation Treatment 12.6 Routine Maintenance	ST-SST HMA-Crack Seal	\$ 1 \$
70 Holleford Road 40 Colebrook Road	Road 38 3.80km East of Camden Portland Boundary Road	0.15km East of Road 38 5.30km East of Camden Portland Boundary Road	Hot Mix Asphalt Surface Treated	150 1500	2032 2032	89.93 63.01	32.9 31.9	2.7 Routine Maintenance 10.7 Minor Rehabilitation Treatment	HMA-Crack Seal ST-SST	\$ \$ 4
65 Hinchinbrooke Road 75 River Road	0.20km North of Road 38 West End of Road	0.29km North of Trousdale Road Petworth Road	Surface Treated Surface Treated	1000 250	2032 2032	63.01 63.01	20.6 20.4	6.9 Minor Rehabilitation Treatment 6.8 Minor Rehabilitation Treatment	ST-SST ST-SST	\$ 2 \$
45 Opinicon Road 95 Botting Road	Post Office Gate Lane Bedford Road	1.70km East of Post Office Gate Lane Sills Bay Road	Surface Treated Surface Treated	1700 750	2032 2032	63.01 63.01	20.6 25.6	6.9 Minor Rehabilitation Treatment 8.6 Minor Rehabilitation Treatment	ST-SST ST-SST	\$ 4 \$ 2
30 Moreland Dixon Road 20 Latimer Road	Perth Road 10 Holmes Road	Battersea Road Davidson Road	Hot Mix Asphalt Surface Treated	4150 1400	2032 2032	55.8 63.01	71 28.8	30.3 Preventative Maintenance 9.6 Minor Rehabilitation Treatment	HMA-Enh2Surf ST-SST	\$ 24 \$ 4
30 Murton Road 55 White Lake Road	1.35km East of Road 38 West End of Road	Murvale Road Buck Bay Road	Surface Treated Surface Treated	900 1100	2032 2032	63.01 63.01	28.8 22.5	9.6 Minor Rehabilitation Treatment7.5 Minor Rehabilitation Treatment	ST-SST ST-SST	\$ 2 \$ 3
00 Cemetery Road 10 Horning Road	Water Street West End of Road	North End of Road Sydenham Road	Hot Mix Asphalt Surface Treated	50 1550	2032 2032	83.45 63.01	12.9 17.5	1.7 Routine Maintenance5.9 Minor Rehabilitation Treatment	HMA-Crack Seal ST-SST	\$ \$ 4!
20 Perth Road 10 25 Leland Road	1.40km North of Perth Road Crescent 0.30km East of Perth Road 10	3.90km North of Perth Road Crescent 1.60km East of Perth Road 10	Hot Mix Asphalt Surface Treated	2500 1300	2032 2032	76.48 63.01	71 22.5	13.9 Routine Maintenance 7.5 Minor Rehabilitation Treatment	HMA-Crack Seal ST-SST	\$ \$ 3
30 Verona Street 55 Ellerbeck Road	Verona Sand Road Bradford Road	North End of Road Petworth Road	Hot Mix Asphalt Surface Treated	900 1500	2032 2032	89.93 63.01	24.8 11.7	2 Routine Maintenance 3.9 Minor Rehabilitation Treatment	HMA-Crack Seal ST-SST	\$ \$ 3
00 Greenfield Road 50 Road 38	0.77km East of Perth Road 10 Wilton Road 18	Duff Road Harrowsmith Road	Surface Treated Hot Mix Asphalt	830 80	2032 2032	63.01 52.34	28.8 98.3	9.6 Minor Rehabilitation Treatment 46.2 Major Rehabilitation Treatment	ST-SST HMA-FDR & 20vly	\$ 2 \$ 10
85 Bank Street 90 Brewery Street	Road 38 William Street	Revell Road Sydenham Mill Street	Hot Mix Asphalt Hot Mix Asphalt	400 200	2032	85.16 75.7	21.7 24.8	2.6 Routine Maintenance 5 Routine Maintenance	HMA-Crack Seal HMA-Crack Seal	\$
50 Railton Road 15 Fellows Road	0.55km East of Stage Coach Road West End of Road	Sydenham Road Murvale Road	Surface Treated Surface Treated	1200 800	2032 2032	63.01 63.01	28.8 9.6	9.6 Minor Rehabilitation Treatment 3.2 Minor Rehabilitation Treatment	ST-SST ST-SST	\$ 4 \$ 1
35 Silverwood Drive 75 Quarry Road	Holmes Road 0.40km North of Boyce Road	North End of Road 1.30km North of Boyce Road	Surface Treated Surface Treated	950 900	2032	63.01 63.01	28.8 9.6	9.6 Minor Rehabilitation Treatment 3.2 Minor Rehabilitation Treatment	ST-SST ST-SST	\$ 2
85 Revell Road 20 Lower Round Lake Road	Bank Street Round Lake Road	North End of Road Ernie Road	Surface Treated Surface Treated	900 2100	2032	60.46 77.08	18.3 28.8	6.7 Minor Rehabilitation Treatment 5.4 Routine Maintenance	ST-SST ST-Slurry	\$ 2
35 Sydenham Cross Street 80 Hinchinbrooke Road	Sydenham Mill Street 0.29km North of Trousdale Road	Wheatley Street 0.99km North of Trousdale Road	Hot Mix Asphalt Surface Treated	150 700	2032	73.05 63.01	21.7 20.6	4.8 Preventative Maintenance 6.9 Minor Rehabilitation Treatment	HMA-EnhSurf ST-SST	\$ \$ 2
65 Clearwater Road 60 Charlie Green Road	Bedford Road Little Long Lake Road	Botting Road Norway Road	Surface Treated Surface Treated	500 2200	2032	63.01 63.01	17.5 20.4	5.9 Minor Rehabilitation Treatment 6.8 Minor Rehabilitation Treatment	ST-SST ST-SST	\$ 1 \$ 6
95 Kingston Road 05 Church Street (Harrowsmith)	Road 38 Road 38	Harrowsmith Road East End of Road	Hot Mix Asphalt Hot Mix Asphalt	300 200	2032	89.93 75.7	27.9 21.7	2.3 Routine Maintenance 4.3 Routine Maintenance	HMA-Crack Seal HMA-Crack Seal	\$ \$
30 Steele Road 40 Salmon Lake Road	South End of Road Bedford Road	Bradshaw Road North End of Road	Surface Treated Surface Treated	2200 2100	2032	63.01 63.01	22.5 17.5	7.5 Minor Rehabilitation Treatment 5.9 Minor Rehabilitation Treatment	ST-SST ST-SST	\$ 5 \$ 6
60 Holleford Road 85 Greenfield Road	Deer Park Lane Perth Road 10	Desert Lake Road 0.77km East of Perth Road 10	Surface Treated Surface Treated	2700 770	2032 2032	77.08 63.01	25.6 28.8	4.8 Routine Maintenance 9.6 Minor Rehabilitation Treatment	ST-Slurry ST-SST	\$ 7! \$ 2:
80 Cliffside Drive 45 Princess Road	Railton Road 0.15km West of Battersea Road	North End of Road Battersea Road	Surface Treated Hot Mix Asphalt	800 150	2032	63.01 69.34	17.5 24	5.9 Minor Rehabilitation Treatment 6.1 Preventative Maintenance	ST-SST HMA-Slurry	\$ 2
95 Round Lake Road	4.10km East of Latimer Road	Battersea Road	Surface Treated	2200 800	2032 2032 2032	63.01 63.01	28.8 22.5	9.6 Minor Rehabilitation Treatment	ST-SST ST-SST	\$ 6
35 Arena Boundary Road 15 Murton Road	Second Lake Road Road 38	Snider Road 1.35km East of Road 38	Surface Treated Surface Treated	1850	2032	63.01	28.8	7.5 Minor Rehabilitation Treatment 9.6 Minor Rehabilitation Treatment	ST-SST	\$ 5
30 Battersea Mill Street 75 Amey Road	Battersea Road West End of Road	South End of Road Murvale Road	Surface Treated Surface Treated	150 950	2032 2032	72.36 63.01	15.4 22.5	3.5 Minor Rehabilitation Treatment 7.5 Minor Rehabilitation Treatment	ST-SST ST-SST	\$ 1
10 Colebrook Road 45 Vienna Crescent	1.70km East of Camden Portland Boundary Road Sumac Road	2.70km East of Camden Portland Boundary Road North End of Road	Surface Treated Surface Treated	1000 350	2032 2032	63.01 63.01	28.8 22.5	9.6 Minor Rehabilitation Treatment 7.5 Minor Rehabilitation Treatment	ST-SST ST-SST	\$ 3 \$ 1
00 Holleford Road 00 Bank Street	Vanluven Road Revell Road	Trousdale Road Revell Road	Surface Treated Surface Treated	1350 500	2032	63.01 67.66	22.5 17.5	7.5 Minor Rehabilitation Treatment 4.8 Minor Rehabilitation Treatment	ST-SST ST-SST	\$ 4
50 Bauder Road 55 Arena Boundary Road	Desert Lake Road Davey Road	East End of Road 2.15km East of Davey Road	Surface Treated Surface Treated	1200 2150	2032 2032	63.01 63.01	22.5 22.5	7.5 Minor Rehabilitation Treatment 7.5 Minor Rehabilitation Treatment	ST-SST ST-SST	\$ 2 \$ 6
20 Washburn Road 50 Henderson Road	Ida Hill Road Wilton Road 18	Factory Road Yarker Road 4	Surface Treated Surface Treated	1600 1600	2032 2032	63.01 63.01	28.8 23.8	9.6 Minor Rehabilitation Treatment 8 Minor Rehabilitation Treatment	ST-SST ST-SST	\$ 5 \$ 4
55 Davidson Road 35 North Shore Crescent	Perth Road 10 Perth Road 10	Holmes Road Perth Road 10	Surface Treated Surface Treated	500 1100	2032	63.01 63.01	28.8 25.6	9.6 Minor Rehabilitation Treatment 8.6 Minor Rehabilitation Treatment	ST-SST ST-SST	\$ 1 \$ 3
20 Goodrich Street 70 Greenfield Road	Percy Street 0.70km West of Perth Road 10	Main Street Perth Road 10	Hot Mix Asphalt Surface Treated	100 700	2032 2032	81.3 63.01	12.9 22.5	Routine Maintenance Minor Rehabilitation Treatment	HMA-Crack Seal ST-SST	\$ \$ 2
15 Jamieson Road 70 Redmond Road	1.30km East of Road 38 0.25km West of Holleford Road	Loughborough Portland Road Holleford Road	Surface Treated Surface Treated	2300 250	2032 2032	63.01 67.66	22.5 9.6	7.5 Minor Rehabilitation Treatment 2.6 Minor Rehabilitation Treatment	ST-SST ST-SST	\$ 6 \$
D5 Buck Bay Road 75 Road 38	Westport Road Harrowsmith Road	0.3km North of Westport Road 0.56km North of Harrowsmith Road	Hot Mix Asphalt Hot Mix Asphalt	200 560	2032 2032	73.35 45.02	32.1 98.3	7.1 Preventative Maintenance 57.3 Major Rehabilitation Treatment	HMA-Slurry HMA-FDR & 20vly	\$ \$ 76
D5 Bellrock Road 75 Mustard Road	West End of Road East End of Road	Bellrock Mill Street Craig Road	Hot Mix Asphalt Surface Treated	3350 250	2032 2032	82.88 63.01	81.2 9.6	11.5 Routine Maintenance 3.2 Minor Rehabilitation Treatment	HMA-Crack Seal ST-SST	\$
90 Quinn Road East 35 Holleford Road	Road 38 0.15km East of Road 38	East End of Road Vanluven Road	Surface Treated Surface Treated	1600 1600	2032 2032	63.01 63.01	22.5 28.8	7.5 Minor Rehabilitation Treatment 9.6 Minor Rehabilitation Treatment	ST-SST ST-SST	\$ 4 \$ 4
50 Country Woods Drive 40 Maria Street	Campbell Road Notre Dame Street	South End of Road Road 38	Surface Treated Hot Mix Asphalt	700 100	2032 2032	63.01 87.39	20.4	6.8 Minor Rehabilitation Treatment 2.2 Routine Maintenance	ST-SST HMA-Crack Seal	\$ 2
25 Battersea Road 35 Holmes Road	Moreland Dixon Road Latimer Road	Sunbury Road Old Boy Road	Hot Mix Asphalt Surface Treated	500 400	2032 2032	71.5 67.66	87.5 25.6	20.7 Preventative Maintenance 7.1 Minor Rehabilitation Treatment	HMA-EnhSurf ST-SST	\$ 2 \$ 1
30 Long Swamp Road 35 Bradford Road	German Road 2.00km East of Camden Portland Boundary Road	2.05km South of Bellrock Road Wolfe Swamp Road	Surface Treated Surface Treated	2100 2500	2032 2032	63.01 43.17	11.7 39.4	3.9 Minor Rehabilitation Treatment 24.1 Major Rehabilitation Treatment	ST-SST ST-FDR & DST	\$ 6 \$ 25
45 Cedarwoods Drive 75 Battersea Road	Road 38 1.70km North of Burnt Hills Road	Valleyview Drive 2.30km North of Burnt Hills Road	Surface Treated Surface Treated	360 600	2032 2032	63.01 70.1	17.5 62.3	5.9 Minor Rehabilitation Treatment 15.5 Minor Rehabilitation Treatment	ST-SST ST-SST	\$ 1 \$ 1
15 Loughborough Drive Road 35 Wolfe Lake Road	South End of Road Westport Road	Sydenham Road North End of Road	Surface Treated Surface Treated	500 2200	2032 2032	67.66 45.32	13.8 25.6	3.8 Minor Rehabilitation Treatment 14.8 Major Rehabilitation Treatment	ST-SST ST-FDR & DST	\$ 22
55 Burnt Hills Road 00 Jamieson Road	5.0km East of Battersea Road Road 38	0.61km West of Carrying Place Road 1.30km East of Road 38	Surface Treated Surface Treated	1000 1300	2032 2032 2032	63.01 63.01	28.8 25.6	9.6 Minor Rehabilitation Treatment 8.6 Minor Rehabilitation Treatment	ST-SST ST-SST	\$ 2
00 Valleyview Drive 50 Canoe Lake Road	South End of Road Desert Lake Road	Cedarwoods Drive Holsgrove Lane	Surface Treated Surface Treated Surface Treated	500 2000	2032 2032 2032	60.46 45.32	18.3 25.6	6.7 Minor Rehabilitation Treatment 14.8 Major Rehabilitation Treatment	ST-SST ST-FDR & DST	\$ 1 \$ 23
50 Canoe Lake Road 75 Sumac Road 50 Sydenham Walker Road	Sydenham Road Loughborough Portland Road	East End of Road Rock Quarry Lane	Surface Treated Surface Treated Surface Treated	1150 1000	2032 2032 2032	63.01 63.01	25.6 25.6 25.6	8.6 Minor Rehabilitation Treatment 8.6 Minor Rehabilitation Treatment	ST-SST ST-SST	\$ 23 \$ 3 \$ 2
05 Fawn Brook Drive	Spooner Road	0.40km North of Spooner Road	Hot Mix Asphalt	400 400	2032 2032 2032	63.01 69.34 63.01	25.6 20.8 9.6	5.3 Preventative Maintenance	SI-SSI HMA-Slurry ST-SST	\$ 10
60 Quarry Road 35 Lower Round Lake Road 70 Trougdalo Road	Boyce Road Ernie Road Hinchinkrooko Road	0.40km North of Boyce Road East End of Road Holloford Road	Surface Treated Surface Treated	1450	2032	77.08	25.6	3.2 Minor Rehabilitation Treatment 4.8 Routine Maintenance 8.6 Minor Rehabilitation Treatment	ST-Slurry	\$ 3
70 Trousdale Road 45 Holleford Road	Hinchinbrooke Road Johnny Martin Road	Holleford Road Deer Park Lane	Surface Treated Surface Treated	1700 1600	2032	60.46 63.01	23.3 28.8	8.6 Minor Rehabilitation Treatment 9.6 Minor Rehabilitation Treatment	ST-SST ST-SST	\$ 5 \$ 5
	Old Boy Road West End of Road	Perth Road 10 Lower Round Lake Road	Surface Treated Surface Treated	1200 400	2032	63.01 67.66	25.6 9.6	8.6 Minor Rehabilitation Treatment 2.6 Minor Rehabilitation Treatment	ST-SST ST-SST	\$ 3
50 Holmes Road 70 Ernie Road	Arena Boundary Road Lakefield Drive	2.00km South of Arena Boundary Road Davidson Road	Surface Treated Surface Treated	2000 1500	2032 2032	63.01 63.01	25.6 31.9	8.6 Minor Rehabilitation Treatment 10.7 Minor Rehabilitation Treatment	ST-SST ST-SST	\$ 5 \$ 4
50 Holmes Road 70 Ernie Road 65 Snider Road 80 Holmes Road		Ellerbeck Road	Surface Treated	650 2800	2032 2032	63.01 46.88	20.4 49	6.8 Minor Rehabilitation Treatment 27 Major Rehabilitation Treatment	ST-SST ST-FDR & DST	\$ 1 \$ 33
50 Holmes Road 70 Ernie Road 65 Snider Road 80 Holmes Road 00 Bradford Road	Wolfe Swamp Road Deyos Road	Holleford Road	Surface Treated					•		
50 Holmes Road 70 Ernie Road 65 Snider Road 80 Holmes Road 00 Bradford Road 55 Desert Lake Road 85 Cedarwoods Drive		Holleford Road 0.30km North of Valleyview Drive Wilmer Road	Surface Treated Surface Treated	310 1900	2032 2032	67.66 63.01	17.5 25.6	4.8 Minor Rehabilitation Treatment 8.6 Minor Rehabilitation Treatment	ST-SST ST-SST	
1.50 Holmes Road 170 Ernie Road 165 Snider Road 1.80 Holmes Road 1.80 Holmes Road 1.80 Bradford Road 1.85 Ledarwoods Drive 1.95 Norway Road 1.85 Sunbury Road 1.85 Forest Road 1.86 Forest Road	Deyos Road Valleyview Drive	0.30km North of Valleyview Drive	Surface Treated							
150 Holmes Road 170 Ernie Road 1865 Snider Road 180 Holmes Road 180 Bradford Road 155 Desert Lake Road 180 Bradford Road 180 Bradford Road 181 Bradford Road 181 Soarway Road 1835 Sunbury Road	Deyos Road Valleyview Drive McFadden Road Battersea Road	0.30km North of Valleyview Drive Wilmer Road 0.60km West of Factory Road	Surface Treated Surface Treated Hot Mix Asphalt	1900 3400	2032 2032	63.01 79.83	25.6 71	8.6 Minor Rehabilitation Treatment 11.9 Routine Maintenance	ST-SST HMA-Crack Seal	\$ 46

Asset II	Name	Start Position	End Position	Surface Type	"	Intervention Year	Condition	Criticality	Risk	Treatment Type	Applied Treatment	Buc	dgeted t
4573	0 Sarah Street	Water Street	Battersea Road	Hot Mix Asphalt	200	203	69.34	20.8	5.3	Preventative Maintenance	HMA-Slurry	\$	5,973.07
4498	0 Percy Street	Bellrock Road	Bellrock Mill Street	Hot Mix Asphalt	250	203	79.39	20.8	3.5	Routine Maintenance	HMA-Crack Seal	\$	224.08
4565	5 Verona Sand Road	West End of Road	Cross Road	Surface Treated	2200	203	63.01	20.4	6.8	Minor Rehabilitation Treatment	ST-SST	\$	53,635.75
4339	0 Keeley Road	Park Valley Road	Rutledge Road	Surface Treated	2200	203	63.01	22.5	7.5	Minor Rehabilitation Treatment	ST-SST	\$	64,362.91
4214	5 First Lake Road	Bellrock Mill Street	0.70km North of Bellrock Mill Street	Surface Treated	700	203	67.66	25.6	7.1	Minor Rehabilitation Treatment	ST-SST	\$	17,065.92
5698	O Sunbury Road	Brewer Lake Road	1.30km East of Brewer Lake Road	Surface Treated	1300	203	70.1	67.7	16.8	Minor Rehabilitation Treatment	ST-SST	\$	44,371.40

APPENDIX I

Gravel Roads Policy

THE CORPORATION OF THE TOWN OF NEW TECUMSETH

CORPORATE POLICY

Policy Title: Gravel Roads Upgrade Policy

Policy No.: ID-001-2019

Name of Dept: Infrastructure and Development Division

Approval Date: April 1, 2019 Motion No.: 2019-89

1. POLICY STATEMENT:

1.1 The Town of New Tecumseth (hereafter the "Town"), is committed to promoting public safety and providing adequate transportation network for its residents. The Town's Official Plan identifies that all infrastructure, including roads, meet the needs of present and future residents and businesses in an efficient, environmentally-sensitive, cost effective and timely manner. By establishing a streamlined process by which Gravel Roads are identified as priority and upgraded, the Town is fulfilling an important part of this goal.

2. PURPOSE:

2.1 The purpose of this Policy is to enable the Town staff in providing a consistent process in identifying the Gravel Roads which need to be upgraded and contribute to the continuous improvement of operations.

3. SCOPE:

- 3.1This Policy applies to all Gravel Roads assumed and maintained under the jurisdiction of the Town of New Tecumseth.
- 3.2 It is a resource which can be referred to and utilized as guiding principles to:
 - Providing a proactive and streamlined approach to identifying Gravel Roads which need to be upgraded;
 - Improving delivery of services; and
 - Adopting procedures to maximize the available funds for the betterment of the Town and its residents.

4. **DEFINITIONS**:

Average Annual Daily Traffic (AADT) means the average twenty-four hour, two way traffic taken over a minimum of three-day period under normal conditions.

Gravel Road(s) means a road surface that is not paved or surface treated.

Paved Surface(s) means a surface with a wearing layer or layers of asphalt, concrete or asphalt emulsion.

Platform Surface Width means the horizontal distance measured from top of ditch slope on one side of the road to the top of ditch slope on the opposite side.

Policy means this Gravel Roads Upgrade Policy.

Priority Index (PI) means the classification determined by the considerations under Section 5.2. The index classifies upgrading Gravel Roads as high, medium or low priority.

Highway Classification means the class based on speed limit and average daily traffic counts, in accordance with the Minimum Maintenance Standards for Municipal Highways (239/02), as amended under the *Municipal Act, 2001*, as amended.

Roadway means the roadway as defined in subsection 1 (1) of the *Highway Traffic Act, 1990*, as amended.

5. POLICY:

- 5.1. The Town may upgrade Gravel Road based on the following considerations:
 - a) Priority Where the Gravel Road has been allotted as high priority, as determined in accordance with Section 5.2 of this Policy.
 - b) Financial Where an analysis of the capital costs, operational costs and the life cycle cost indicate a savings to the Town or where there is a significant saving to the Town by combining/splitting the upgrading of adjacent Roadways.
 - c) Condition, Structure and Drainage Where the Roadway has been determined to have sufficient structure and adequate drainage to support the increased traffic flow.
 - d) Platform Surface Width Where the Roadway meets the minimum Surface Platform Width standards for Paved Roads in accordance with the Ministry of Transportation Ontario's Geometric Design Standards.

- e) Horizontal and Vertical Alignment Where the existing horizontal and vertical alignment of Roadway is compatible with the posted speed limit.
- f) Traffic Where the Gravel Road meets the minimum vehicular volume of 150 AADT and the functional Highway Classification of the Roadway based on its use and purpose. Appendix A shows a map of all Town Gravel Roads and their respective AADT value.
- g) Truck volume Where the Roadway is experiencing high truck volumes. Truck volumes typically range from a low of 3% on low volume residential streets to a high of 15% or more on arterials and collector roads.
- h) Risk Management Where the non-standard conditions of the Roadway is correctable by upgrading to a surface treated road or paved surface and upgrading is determined to reduce liability issues.
- i) Operational benefits Where there is a benefit by the reduction of operational and seasonal maintenance activities.
- j) Where the Roadway is included in a capital improvement plan.
- k) Where high number of concerns and complaints from the members of public.
- 5.2. Gravel Roads are identified and prioritized using the calculation below.
 - a) The following the formula to calculate the Priority Index

$$PI = TF + FC + MF + DW$$

Where,

PI = Priority Index

TF = Traffic Factor

FC = Functional Classification Factor (Add 2 points for school route)

MF= Maintenance Factor (Add 5 points for Roadways requiring additional maintenance)

DW = Driveway Factor

b) The Priority Index determines priority classification.

Priority Index (PI)						
0-9	Low					
10-19	Medium					
20 and over	High					

c) The Traffic Factor is determined by AADT.

AADT Range	Traffic Factor (TF)
0-60	0
61-100	2
101-200	4
201-300	6
301-400	8
401 and over	10

d) The Function Classification Factor (FC) is determined by average number of trucks.

Classification	Average Truck Criteria	FC Points Rating	Average Heavy Truck Criteria	FC Points Rating
Heavy Truck Traffic	20 or more	3	10 or more	3
Moderate Truck Traffic	10-19	2	6-9	2
Light Truck Traffic	5-9	1	3-5	1
Very Light Truck Traffic	0-4	0	0-2	0

e) Each Gravel Road rated by the Department of Public Works as requiring additional maintenance is given an additional 5 points. Additional maintenance is any work that exceeds the following routine maintenance:

Routine Maintenance	Frequency	
Regrade & reshape roads	once every spring and every fall	
Dust suppressant	once a year	
Winter maintenance grading	Twice a season	
New gravel addition	Once every three years	

f) The Driveway Factor (DW) is determined by the number of commercial or residential driveways abutting the subject Roadway.

Number of driveways	Driveway Factor (DW)
0-3	0
4-6	2
7-9	4
10 and over	6

- g) Despite given a priority rating under this section of the Policy, not all Gravel Roads will be considered for upgrading, unless other conditions as determined in accordance with Section 5.1 of this Policy are considered.
- 5.3 All Gravel Roads within the Town shall be reviewed and prioritized concurrently with the Town's Road Needs Study update.
- 5.4. The Town will review options of costs and life cycle of each upgrade. The following are alternate surface improvements to upgrading Gravel Roads and their respective life cycle:

Type of Treatment	Life cycle
Surface Treatment	Approximately 5-7years
Asphalt Paving	Approximately 7-10years

5.5. Upgrading Gravel Roads shall be subject to funding availability.

6 IMPLEMENTATION:

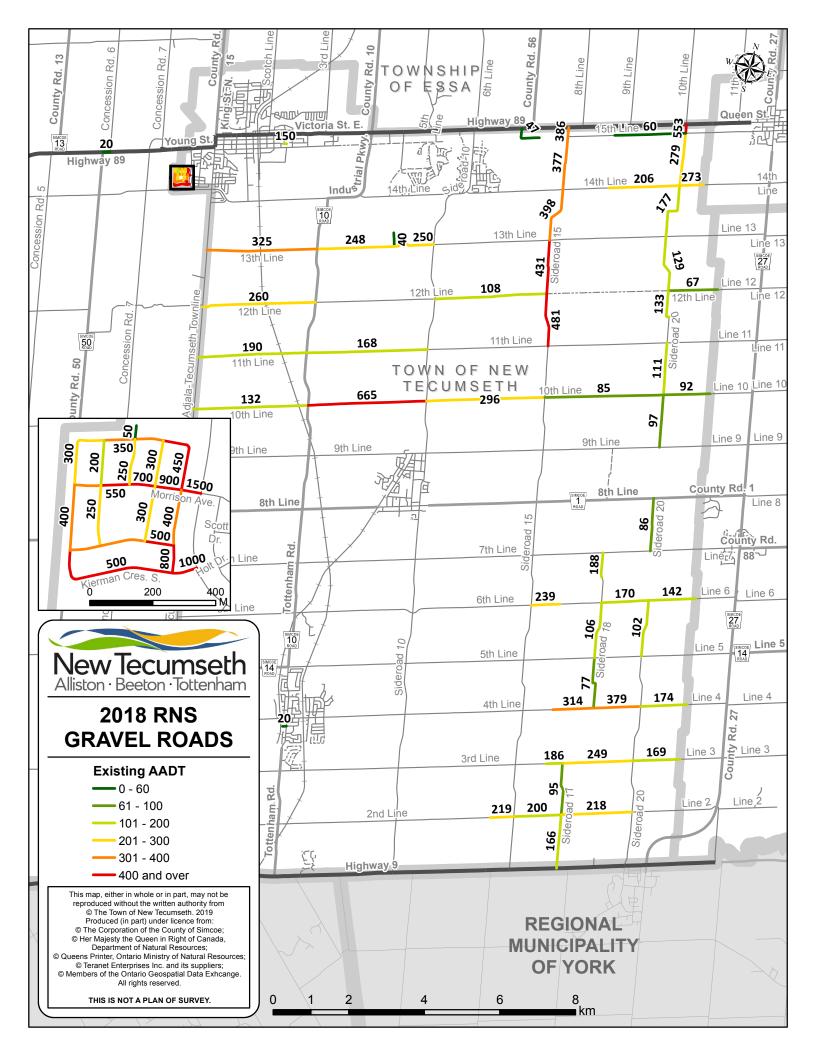
- 6.1. The Director of Public Works is responsible for ensuring the application and the implementation of this Policy.
- 6.2. The General Manager, Infrastructure and Development is authorized to make routine updates and revisions to this Policy as required.

APPENDICES

Appendix A - Town Gravel Roads and AADT

RELATED DOCUMENTS:

- Minimum Maintenance Standards for Municipal Highways (239/02), as amended under the *Municipal Act*, 2001, as amended
- Highway Traffic Act, 1990, as amended
- Town of New Tecumseth Official Plan, as amended
- Town of New Tecumseth Road Needs Study, as amended





golder.com